City of Prescott

CITYOF PRESCOTT Eserybody's Hometown

Date Range Between 4/1/2025 and 4/30/2025

	PERMIT TYPE		
ISSUED DATE APPLIED DATE	PERMIT SUBTYPE STATUS	PARCEL NUMBER SUBDIVISION	TOTAL FEES TOTAL PAID
B2502-092	ACCESSORY STRUCTURES	1220 THUNDER TRL	\$30,860.00
4/24/2025	COMMERCIAL LESS THAN 200	102-05-154	\$622.83
4/24/2023	SQUARE FEET	102-03-134	JUZZ.05
2/12/2025	ISSUED		\$622.83
	L RANCH PROPERTY OWNERS ASS Sole Outdoor Design LLC/Levada P		
Number of ACCESS	ORY STRUCTURES/COMMERCIAL	LESS THAN 200 SQUARE FEET Permits:	1
		Valuation:	\$30,860.00
		Fees Charged:	\$622.83
		Fees Paid:	\$622.83
B2503-078	ACCESSORY STRUCTURES	3304 IRON KING CIR	\$11,700.00
4/7/2025	RESIDENTIAL LESS THAN 200 SQUARE FEET	103-69-336	\$172.00
3/21/2025	ISSUED	GRANITE DELLS ESTATES PHASE 3A	\$172.00
Owner Name: CARDELLA Contractor Name: Johnso	DONALD A & SOPHIA A INTER VIV on Patio Covers LLC	/OS TRUST	
B2503-087	ACCESSORY STRUCTURES	1290 JENNIFER ST	\$7,000.00
4/8/2025	RESIDENTIAL LESS THAN 200 SQUARE FEET	106-47-037	\$130.00
3/24/2025	ISSUED	NORTH LAKE PHASES 1-3 REPLAT LOTS 36-73 & 75-129	\$130.00
Owner Name: WALTI CAF Contractor Name: Caryl V			
Number of ACCES	SORY STRUCTURES/RESIDENTIAL	LESS THAN 200 SQUARE FEET Permits:	2
		Valuation:	\$18,700.00
		Fees Charged:	\$302.00
		Fees Paid:	\$302.00
B2407-054	ACCESSORY STRUCTURES	1793 SAVAGE LN S	\$121,069.00
4/2/2025	RESIDENTIAL OVER 200 FEET	105-04-018A	\$1,370.10
7/9/2024	ISSUED	SAVAGE MOUNTAIN	\$1,370.10
Owner Name: MCGRANE Contractor Name: Kelikar	DENNIS M & KAREN H RS na Development Inc		
B2408-101	ACCESSORY STRUCTURES	218 SUMMIT POINTE DR	\$56,280.00
4/24/2025	RESIDENTIAL OVER 200 FEET	109-16-032	\$849.53
8/21/2024	ISSUED	SUMMIT POINTE BY CRYSTAL CREEK AMENDED	\$849.53



City of Prescott Date Range Between 4/1/2025 and 4/30/2025

Owner Name: Patricio Murman Contractor Name: Winter Contracting LLC

CITY OF PRESCOTT

Everybody's Hometown

B2502-011	ACCESSORY STRUCTURES	665 ANGELITA DR	\$20,280.00
4/9/2025	RESIDENTIAL OVER 200 FEET	108-21-199	\$594.41
2/4/2025	ISSUED	LOS PINOS ESTATES PLAT 2	\$594.41
Owner Name: RMOLSO Contractor Name: Broke	N LIVING TRUST en Arrow Drafting and Design, LLC		
B2503-025	ACCESSORY STRUCTURES	2950 HORIZON HILLS LN	\$46,345.00
4/28/2025	RESIDENTIAL OVER 200 FEET	106-21-114	\$763.67
3/10/2025	ISSUED	HORIZON HILLS UNIT 2	\$763.67
Owner Name: GERENA I Contractor Name: Skylig			
B2503-063	ACCESSORY STRUCTURES	5248 DELLS POINT RD	\$33,085.00
4/4/2025	RESIDENTIAL OVER 200 FEET	103-69-544	\$318.10
3/18/2025	ISSUED	GRANITE DELLS ESTATES PHASE 3B	\$318.10
Owner Name: O'BANNA Contractor Name: Sunb	N JON MARK & RAMONA TERESA LI urst Patios LLC	VING TRUST	
B2503-079	ACCESSORY STRUCTURES	5260 IRON VINE TRL	\$18,720.00
4/7/2025	RESIDENTIAL OVER 200 FEET	103-69-398	\$208.21
3/21/2025	ISSUED	GRANITE DELLS ESTATES PHASE 3B	\$208.21
Owner Name: BURTON	MICHAEL & DIANE (RS)		
Contractor Marrie, Johns	son Patio Covers LLC		
		RESIDENTIAL OVER 200 FEET Permits:	6
		RESIDENTIAL OVER 200 FEET Permits: Valuation:	6 \$295,779.00
			-
		Valuation:	\$295,779.00
		Valuation: Fees Charged:	\$295,779.00 \$4,104.02
N	umber of ACCESSORY STRUCTURES/	Valuation: Fees Charged: Fees Paid:	\$295,779.00 \$4,104.02 \$4,104.02
B2504-008	umber of ACCESSORY STRUCTURES/ CERTIFICATE OF OCCUPANCY	Valuation: Fees Charged: Fees Paid: 114 N CORTEZ ST	\$295,779.00 \$4,104.02 \$4,104.02 \$0.00
Na B2504-008 4/22/2025 4/3/2025 Owner Name: MMJ LEA	umber of ACCESSORY STRUCTURES/ CERTIFICATE OF OCCUPANCY COMMERCIAL ISSUED	Valuation: Fees Charged: Fees Paid: 114 N CORTEZ ST 113-15-109	\$295,779.00 \$4,104.02 \$4,104.02 \$0.00 \$258.00
Na B2504-008 4/22/2025 4/3/2025 Owner Name: MMJ LEA	umber of ACCESSORY STRUCTURES/ CERTIFICATE OF OCCUPANCY COMMERCIAL ISSUED SING LLC UI &	Valuation: Fees Charged: Fees Paid: 114 N CORTEZ ST 113-15-109	\$295,779.00 \$4,104.02 \$4,104.02 \$0.00 \$258.00
B2504-008 4/22/2025 4/3/2025 Owner Name: MMJ LEA Contractor Name: Mich	umber of ACCESSORY STRUCTURES/ CERTIFICATE OF OCCUPANCY COMMERCIAL ISSUED SING LLC UI & ael Taylor Architects Inc	Valuation: Fees Charged: Fees Paid: 114 N CORTEZ ST 113-15-109 PRESCOTT ORIGINAL TOWNSITE	\$295,779.00 \$4,104.02 \$4,104.02 \$0.00 \$258.00 \$258.00
Na B2504-008 4/22/2025 4/3/2025 Owner Name: MMJ LEA Contractor Name: Micha B2504-062	UMBER OF ACCESSORY STRUCTURES/ CERTIFICATE OF OCCUPANCY COMMERCIAL ISSUED SING LLC UI & ael Taylor Architects Inc CERTIFICATE OF OCCUPANCY	Valuation: Fees Charged: Fees Paid: 114 N CORTEZ ST 113-15-109 PRESCOTT ORIGINAL TOWNSITE 220 W GOODWIN ST UNIT 4	\$295,779.00 \$4,104.02 \$4,104.02 \$0.00 \$258.00 \$258.00 \$258.00

Contractor Name: COPPER MOUNTAIN CONSTRUCTION LLC



City of Prescott Date Range Between 4/1/2025 and 4/30/2025

	Number of CERTIFICAT	TE OF OCCUPANCY/COMMERCIAL Permits:	2
		Valuation:	\$20,000.00
		Fees Charged:	\$476.00
		Fees Paid:	\$476.00
B2212-039	COMMERCIAL	2200 N STATE ROUTE 89	\$1,227,265.00
4/2/2025	ADDITION	105-05-004A	\$12,100.23
12/8/2022	ISSUED		\$12,100.23
Owner Name: WORD OF LIF Contractor Name: Thomas E			
B2412-178	COMMERCIAL	108 WHIPPLE ST	\$277,095.00
4/17/2025	ADDITION	113-01-003E	\$2,705.12
12/31/2024	ISSUED	DAMERON PARK ADD	\$2,705.12
Owner Name: HDG PROPER Contractor Name: Ridgeline			
B2501-006	COMMERCIAL	878 SUNSET AVE	\$129,100.00
4/1/2025	ADDITION	111-11-106D	\$1,052.62
1/2/2025	ISSUED	WEIL SUBDIVISION AMENDED REPLAT LOTS 1 - 7	\$1,052.62
Owner Name: ADULT RESID Contractor Name: Elan Elec			
	Nu	mber of COMMERCIAL/ADDITION Permits:	3

	Number	of COMMERCIAL/ADDITION Permits:	3
		Valuation:	\$1,633,460.00
		Fees Charged:	\$15,857.97
		Fees Paid:	\$15,857.97
B2210-080	COMMERCIAL	609 BAGBY DR CLUBHOUSE	\$935,609.00
4/29/2025	NEW SITE BUILT BUILDING	113-03-076A	\$34,539.19
10/17/2022	PROCESSING		\$34,539.19
Owner Name: MONTEZU Contractor Name: Found	MA HEIGHTS INVESTORS LLC ers Building Group		
B2404-063	COMMERCIAL	5680 FOXGLOVE PL	\$1,782,040.00
4/29/2025	NEW SITE BUILT BUILDING	106-02-005N	\$63,719.20
4/9/2024	ISSUED		\$63,719.20

CITY OF PRESCOTT

City of Prescott

Date Range Between 4/1/2025 and 4/30/2025

Owner Name: YAVAPAI ORTHODOX PRESBYTERIAN CHURCH Contractor Name: Alpha Eagle Builders Inc

CITY OF PRESCOTT

Everybody's Hometown

B2406-084	COMMERCIAL	3700 WILLOW CREEK RD	\$14,372,487.00
4/23/2025	NEW SITE BUILT BUILDING	106-03-004	\$331,436.02
6/14/2024	ISSUED		\$331,436.02
	DDLE AERONAUTICAL UNIVERSITY IN y Construction Services, LLC	C 1320 COMMERCE DR	\$468,944.00
4/16/2025	NEW SITE BUILT BUILDING	800-05-016D	\$5,605.14
12/24/2024	ISSUED		\$5,605.14
wher Name [,] Bureau of	Land Management		

Owner Name: Bureau of Land Management Contractor Name: Ridgeline Builders LLC

	Number of COMMERCIA	AL/NEW SITE BUILT BUILDING Permits:	4
		Valuation:	\$17,559,080.00
		Fees Charged:	\$435,299.55
		Fees Paid:	\$435,299.55
B2404-007	COMMERCIAL	1117 IRON SPRINGS RD	\$5,000.00
4/2/2025	TENANT IMPROVEMENT AND REMODEL	115-09-035A	\$179.00
4/2/2024	ISSUED	HINMAN TRACT	\$179.00
Owner Name: 1117 IRC Contractor Name: 928	DN SPRINGS ROAD LLC Custom Builders LLC		
B2501-064	COMMERCIAL	219 N CORTEZ ST UNIT D	\$250,000.00
4/23/2025	TENANT IMPROVEMENT AND REMODEL	113-16-013A	\$2,056.75
1/17/2025	ISSUED	PRESCOTT ORIGINAL TOWNSITE	\$2,056.75
wner Name: KINNE & ontractor Name: Don	HERMAN LLC UI & ovan Building and Restoration LLC		
B2501-097	COMMERCIAL	2615 DEEP WELL RANCH RD UNIT B14	\$561.00
		2615 DEEP WELL RANCH RD UNIT B14 102-08-071	\$561.00 \$179.00
B2501-097	COMMERCIAL TENANT IMPROVEMENT AND		·
B2501-097 4/15/2025 1/23/2025 Dwner Name: ARATA J	COMMERCIAL TENANT IMPROVEMENT AND REMODEL	102-08-071	\$179.00
B2501-097 4/15/2025 1/23/2025 Dwner Name: ARATA J	COMMERCIAL TENANT IMPROVEMENT AND REMODEL FINALED OHN LARNER & LISA KAY BOCKMAN	102-08-071	\$179.00
B2501-097 4/15/2025 1/23/2025 Dwner Name: ARATA J Contractor Name: Kens	COMMERCIAL TENANT IMPROVEMENT AND REMODEL FINALED OHN LARNER & LISA KAY BOCKMAN son Construction Company Inc	102-08-071 RS	\$179.00 \$179.00



City of Prescott

Date Range Between 4/1/2025 and 4/30/2025

Owner Name: ZEBEDEE INVESTMENTS LLC Contractor Name: Pelleco Home Design

CITY OF PRESCOTT

Everybody's Hometown

B2502-126	COMMERCIAL	212 S MARINA ST UNIT A	\$1,000.00
4/9/2025	TENANT IMPROVEMENT AND REMODEL	109-01-067A	\$179.00
2/13/2025	ISSUED	PRESCOTT ORIGINAL TOWNSITE	\$179.00
Dwner Name: MARINA Contractor Name: SJ Ho			
B2503-042	COMMERCIAL	234 S CORTEZ ST	\$18,000.00
4/8/2025	TENANT IMPROVEMENT AND REMODEL	109-02-066	\$202.70
3/13/2025	ISSUED	PRESCOTT ORIGINAL TOWNSITE	\$202.70
Owner Name: SUNSET Contractor Name: SRL I	CRESCENT HOLDING LLC Plumbing LLC		
B2503-080	COMMERCIAL	1011 COUNTRY CLUB DR	\$25,000.00
4/21/2025	TENANT IMPROVEMENT AND REMODEL	108-03-048B	\$256.25
3/21/2025	ISSUED		\$256.25
Owner Name: CITY OF Contractor Name: Aptu			
B2503-085	COMMERCIAL	130 W GURLEY ST 207	\$30,000.00
4/29/2025	TENANT IMPROVEMENT AND REMODEL	113-15-116	\$294.50
3/21/2025	ISSUED	PRESCOTT ORIGINAL TOWNSITE	\$294.50
Dwner Name: HRA BAS Contractor Name: O'Ne	HFORD COURTS LLC UI & eal Construction		
Ν	umber of COMMERCIAL/TENANT IM	PROVEMENT AND REMODEL Permits:	8
		Valuation:	\$429,561.00
		Valuation: Fees Charged:	\$429,561.00 \$4,177.20
B2503-014	COMMERCIAL	Fees Charged:	\$4,177.20
B2503-014 4/17/2025	COMMERCIAL WINDOWS AND DOORS NEW AND REPLACE	Fees Charged: Fees Paid:	\$4,177.20 \$4,177.20
	WINDOWS AND DOORS NEW	Fees Charged: Fees Paid: 2000 SHEPHERDS LN	\$4,177.20 \$4,177.20 \$5,200.00

Contractor Name: Commercial Glass Co., LLC

City of Prescott Date Range Between 4/1/2025 and 4/30/2025

Number o	f COMMERCIAL/WINDOWS	AND DOORS NEW AND REPLACE Permits:	1
		Valuation:	\$5,200.00
		Fees Charged:	\$179.00
		Fees Paid:	\$179.00
B2504-001	DEMOLITION	646 W GURLEY ST	\$25,000.00
4/10/2025	COMMERCIAL	113-11-083	\$256.25
4/1/2025	ISSUED	MURPHYS FIRST SUBDIVISION	\$256.25
er Name: JUVE&L PROF ractor Name: JUVE&L P			
B2504-035	DEMOLITION	2575 MELVILLE RD	\$50,000.00
4/28/2025	COMMERCIAL	103-01-191D	\$447.50
4/9/2025	ISSUED	PRESCOTT AIRPARK UNIT 1 TRACTS 1- 2	\$447.50

	Number o	of DEMOLITION/COMMERCIAL Permits:	2
		Valuation:	\$75,000.00
		Fees Charged:	\$703.75
		Fees Paid:	\$703.75
B2503-123	DEMOLITION	948 BUCK HILL RD	\$15,000.00
4/16/2025	RESIDENTIAL	107-13-112	\$179.75
3/31/2025	ISSUED	FOREST HYLANDS UNIT 2	\$179.75
Owner Name: MARTIN DAV Contractor Name: Americar	ID J & CHERIE A TRUST Technologies Inc (ATI Restorat	tion LLC)	
B2504-018	DEMOLITION	1415 PAAR DR	\$15,000.00
4/14/2025	RESIDENTIAL	111-09-073	\$179.75
4/7/2025	ISSUED	MILE HIGH PARK ADD	\$179.75

Owner Name: Jeff Chartos (Live Deliciously, LLC) Contractor Name: JSO Contracting

CITY OF PRESCOTT



City of Prescott

Date Range Between 4/1/2025 and 4/30/2025

	Number	of DEMOLITION/RESIDENTIAL Permits:	2
		Valuation:	\$30,000.00
		Fees Charged:	\$359.50
		Fees Paid:	\$359.50
			<i>\</i>
B2503-109	ELECTRICAL ONLY	5200 PEAVINE VIEW TRL	\$700.00
4/10/2025	ADD CIRCUITS OR OUTLETS	103-65-194	\$172.00
3/26/2025	ISSUED	GRANITE DELLS ESTATES PHASE 1A PAD	\$172.00
Owner Name: MONTGC Contractor Name: Caval	MERY LARRENCE & ier Construction Company		
B2504-051	ELECTRICAL ONLY	1098 LOUIE ST	\$700.00
4/25/2025	ADD CIRCUITS OR OUTLETS	106-47-129	\$172.00
4/15/2025	ISSUED	NORTH LAKE PHASES 1-3 REPLAT LOTS 36-73 & 75-129	\$172.00
	MATTHEW & LAURA TRUST ier Construction Company		
	Number of ELECTRICAL ONI	LY/ADD CIRCUITS OR OUTLETS Permits:	2
		Valuation:	\$1,400.00
		Fees Charged:	\$344.00
		Fees Paid:	\$344.00
B2501-018	ELECTRICAL ONLY	340 RAOUL LN	\$5,000.00
4/15/2025	NEW SERVICE ENTRANCE UPGRADE 200 TO 400 AMPS	109-15-020D	\$172.00
1/6/2025	ISSUED		\$172.00
Owner Name: THAN MC Contractor Name: Sierra			
Number of ELECTRIC	CAL ONLY/NEW SERVICE ENTRANC	E UPGRADE 200 TO 400 AMPS Permits:	1
		Valuation:	\$5,000.00
		Fees Charged:	\$172.00
		Fees Paid:	\$172.00
B2502-181	ELECTRICAL ONLY	1520 GRANITE SHADOWS DR	\$1,800.00
4/17/2025	NEW SERVICE ENTRANCE UPGRADE UP TO 200 AMPS	115-06-121A	\$172.00

CITY OF PRESCOTT

Everybody's Hom	PTAULA	ity of Prescott ween 4/1/2025 and 4/30/2025	
2/26/2025	ISSUED	GRANITE SHADOWS ESTATES 2	\$172.00
Owner Name: SMIT RO Contractor Name: A & A			
B2503-003	ELECTRICAL ONLY	307 S MOUNT VERNON AVE	\$5,000.00
4/30/2025	NEW SERVICE ENTRANCE UPGRADE UP TO 200 AMPS	110-03-029	\$172.00
3/3/2025	ISSUED	BASHFORD TRACT	\$172.00
	ZIE ROBERT A & JULIE M A FAM TRUS er Hearth and Home LLC	ST	
B2503-127	ELECTRICAL ONLY	402 E SHELDON ST	\$4,000.00
4/14/2025	NEW SERVICE ENTRANCE UPGRADE UP TO 200 AMPS	114-02-001A	\$179.00
3/31/2025	ISSUED	MOELLER ADDITION	\$179.00
Owner Name: SUMMIT Contractor Name: Reco			
B2504-026	ELECTRICAL ONLY	554 COPPER BASIN RD	\$1,550.00
4/21/2025	NEW SERVICE ENTRANCE UPGRADE UP TO 200 AMPS	109-09-079	\$179.00
4/8/2025	ISSUED		\$179.00
Owner Name: KODIAK	ISSUED IRAILER PARK LLC (THE) McCarty DBA Phoenix Electric & HV/	AC Services	\$179.00
Owner Name: KODIAK T Contractor Name: Tony	TRAILER PARK LLC (THE) McCarty DBA Phoenix Electric & HV/	AC Services E UPGRADE UP TO 200 AMPS Permits:	\$179.00 4
Owner Name: KODIAK T Contractor Name: Tony	TRAILER PARK LLC (THE) McCarty DBA Phoenix Electric & HV/		
Owner Name: KODIAK T Contractor Name: Tony	TRAILER PARK LLC (THE) McCarty DBA Phoenix Electric & HV/	E UPGRADE UP TO 200 AMPS Permits:	4
Owner Name: KODIAK T Contractor Name: Tony	TRAILER PARK LLC (THE) McCarty DBA Phoenix Electric & HV/	E UPGRADE UP TO 200 AMPS Permits: Valuation:	4 \$12,350.00
Owner Name: KODIAK T Contractor Name: Tony	TRAILER PARK LLC (THE) McCarty DBA Phoenix Electric & HV/	E UPGRADE UP TO 200 AMPS Permits: Valuation: Fees Charged:	4 \$12,350.00 \$702.00
Owner Name: KODIAK Contractor Name: Tony Number of ELECTR	TRAILER PARK LLC (THE) McCarty DBA Phoenix Electric & HV/	E UPGRADE UP TO 200 AMPS Permits: Valuation: Fees Charged: Fees Paid:	4 \$12,350.00 \$702.00 \$702.00
Owner Name: KODIAK T Contractor Name: Tony Number of ELECTR B2501-113	TRAILER PARK LLC (THE) McCarty DBA Phoenix Electric & HV/ ICAL ONLY/NEW SERVICE ENTRANCE	E UPGRADE UP TO 200 AMPS Permits: Valuation: Fees Charged: Fees Paid: 212 S MOUNT VERNON AVE	4 \$12,350.00 \$702.00 \$702.00 \$15,900.00
Owner Name: KODIAK T Contractor Name: Tony Number of ELECTR B2501-113 4/3/2025	TRAILER PARK LLC (THE) McCarty DBA Phoenix Electric & HV/ ICAL ONLY/NEW SERVICE ENTRANCI ELECTRICAL ONLY PHOTOVOLTAIC OR SOLAR ISSUED FOR WOMEN PLLC	E UPGRADE UP TO 200 AMPS Permits: Valuation: Fees Charged: Fees Paid: 212 S MOUNT VERNON AVE 110-01-025	4 \$12,350.00 \$702.00 \$702.00 \$15,900.00 \$186.64
Owner Name: KODIAK T Contractor Name: Tony Number of ELECTR B2501-113 4/3/2025 1/27/2025 Owner Name: SALUD! F	TRAILER PARK LLC (THE) McCarty DBA Phoenix Electric & HV/ ICAL ONLY/NEW SERVICE ENTRANCI ELECTRICAL ONLY PHOTOVOLTAIC OR SOLAR ISSUED FOR WOMEN PLLC	E UPGRADE UP TO 200 AMPS Permits: Valuation: Fees Charged: Fees Paid: 212 S MOUNT VERNON AVE 110-01-025	4 \$12,350.00 \$702.00 \$702.00 \$15,900.00 \$186.64
Owner Name: KODIAK T Contractor Name: Tony Number of ELECTR B2501-113 4/3/2025 1/27/2025 Owner Name: SALUD! F Contractor Name: Elan	TRAILER PARK LLC (THE) McCarty DBA Phoenix Electric & HV/ ICAL ONLY/NEW SERVICE ENTRANCI ELECTRICAL ONLY PHOTOVOLTAIC OR SOLAR ISSUED FOR WOMEN PLLC Electric Inc	E UPGRADE UP TO 200 AMPS Permits: Valuation: Fees Charged: Fees Paid: 212 S MOUNT VERNON AVE 110-01-025 EAST PRESCOTT ADD	4 \$12,350.00 \$702.00 \$702.00 \$15,900.00 \$186.64 \$186.64
Owner Name: KODIAK T Contractor Name: Tony Number of ELECTR B2501-113 4/3/2025 1/27/2025 Owner Name: SALUD! F Contractor Name: Elan B2502-080	TRAILER PARK LLC (THE) McCarty DBA Phoenix Electric & HV/ ICAL ONLY/NEW SERVICE ENTRANCE ELECTRICAL ONLY PHOTOVOLTAIC OR SOLAR ISSUED FOR WOMEN PLLC Electric Inc ELECTRICAL ONLY	E UPGRADE UP TO 200 AMPS Permits: Valuation: Fees Charged: Fees Paid: 212 S MOUNT VERNON AVE 110-01-025 EAST PRESCOTT ADD 1455 VALLEY RANCH CIR	4 \$12,350.00 \$702.00 \$702.00 \$15,900.00 \$186.64 \$186.64 \$186.64 \$30,801.44
Owner Name: KODIAK T Contractor Name: Tony Number of ELECTR B2501-113 4/3/2025 1/27/2025 Owner Name: SALUD! F Contractor Name: Elan B2502-080 4/30/2025	TRAILER PARK LLC (THE) McCarty DBA Phoenix Electric & HV/ ICAL ONLY/NEW SERVICE ENTRANCE ELECTRICAL ONLY PHOTOVOLTAIC OR SOLAR ISSUED FOR WOMEN PLLC Electric Inc ELECTRICAL ONLY PHOTOVOLTAIC OR SOLAR ISSUED JSAN L & STEVEN C RS	E UPGRADE UP TO 200 AMPS Permits: Valuation: Fees Charged: Fees Paid: 212 S MOUNT VERNON AVE 110-01-025 EAST PRESCOTT ADD 1455 VALLEY RANCH CIR 107-12-134A	4 \$12,350.00 \$702.00 \$15,900.00 \$186.64 \$186.64 \$186.64 \$30,801.44 \$300.64
Owner Name: KODIAK T Contractor Name: Tony Number of ELECTR B2501-113 4/3/2025 1/27/2025 Owner Name: SALUD! F Contractor Name: Elan B2502-080 4/30/2025 2/11/2025 Owner Name: WIENS SI	TRAILER PARK LLC (THE) McCarty DBA Phoenix Electric & HV/ ICAL ONLY/NEW SERVICE ENTRANCE ELECTRICAL ONLY PHOTOVOLTAIC OR SOLAR ISSUED FOR WOMEN PLLC Electric Inc ELECTRICAL ONLY PHOTOVOLTAIC OR SOLAR ISSUED JSAN L & STEVEN C RS	E UPGRADE UP TO 200 AMPS Permits: Valuation: Fees Charged: Fees Paid: 212 S MOUNT VERNON AVE 110-01-025 EAST PRESCOTT ADD 1455 VALLEY RANCH CIR 107-12-134A	4 \$12,350.00 \$702.00 \$15,900.00 \$186.64 \$186.64 \$186.64 \$30,801.44 \$300.64
Owner Name: KODIAK T Contractor Name: Tony Number of ELECTR B2501-113 4/3/2025 1/27/2025 Owner Name: SALUD! F Contractor Name: Elan B2502-080 4/30/2025 2/11/2025 Owner Name: WIENS SI Contractor Name: Apol	TRAILER PARK LLC (THE) McCarty DBA Phoenix Electric & HV/ ICAL ONLY/NEW SERVICE ENTRANCE ELECTRICAL ONLY PHOTOVOLTAIC OR SOLAR ISSUED FOR WOMEN PLLC Electric Inc ELECTRICAL ONLY PHOTOVOLTAIC OR SOLAR ISSUED JSAN L & STEVEN C RS Io Solar LLC	E UPGRADE UP TO 200 AMPS Permits: Valuation: Fees Charged: Fees Paid: 212 S MOUNT VERNON AVE 110-01-025 EAST PRESCOTT ADD 1455 VALLEY RANCH CIR 107-12-134A HIDDEN VALLEY RANCH PHASE 2	4 \$12,350.00 \$702.00 \$15,900.00 \$186.64 \$186.64 \$186.64 \$30,801.44 \$300.64 \$300.64

City of Prescott Date Range Between 4/1/2025 and 4/30/2025

Owner Name: ABBOTT-RHOTON INVESTMENTS LLC Contractor Name: Redline Electric and Solar LLC

CITY OF PRESCOTT

B2503-059	ELECTRICAL ONLY	5637 MERIDIAN CT	\$14,800.00
4/17/2025	PHOTOVOLTAIC OR SOLAR	106-04-010	\$178.22
3/18/2025	ISSUED	HIDDEN HILLS PHASE 1A & 1B	\$178.22
	RHOTON INVESTMENTS LLC ne Electric and Solar LLC		
B2503-124	ELECTRICAL ONLY	1652 EAGLE POINT DR	\$22,242.50
4/10/2025	PHOTOVOLTAIC OR SOLAR	105-08-281	\$235.15
3/31/2025	ISSUED	EAGLE RIDGE UNIT 3	\$235.15
Owner Name: CORREA F Contractor Name: FREE	AMILY TRUST DOM FOREVER ARIZONA LLC		
B2504-029	ELECTRICAL ONLY	1915 SARAFINA DR	\$16,816.04
4/17/2025	PHOTOVOLTAIC OR SOLAR	106-19-098	\$193.64
4/9/2025	ISSUED	VISTA DEL LAGO UNIT 4	\$193.64
Owner Name: BEAR ALA Contractor Name: FREEI	N J & JANET (RS) DOM FOREVER ARIZONA LLC		
B2504-030	ELECTRICAL ONLY	2020 RUSTIC TIMBERS LN	\$3,906.00
4/17/2025	PHOTOVOLTAIC OR SOLAR	108-19-019	\$172.00
	PHOTOVOLTAIC OR SOLAR ISSUED	108-19-019 SIERRA TIMBERS AT HASSAYAMPA AMENDED	\$172.00 \$172.00
4/17/2025	ISSUED NNETH R TRUST	SIERRA TIMBERS AT HASSAYAMPA	
4/17/2025 4/9/2025 Dwner Name: ABELL KE	ISSUED NNETH R TRUST	SIERRA TIMBERS AT HASSAYAMPA	
4/17/2025 4/9/2025 Owner Name: ABELL KE ontractor Name: Allied	ISSUED NNETH R TRUST I Electric LLC	SIERRA TIMBERS AT HASSAYAMPA AMENDED	\$172.00
4/17/2025 4/9/2025 Owner Name: ABELL KE Contractor Name: Allied B2504-056	ISSUED NNETH R TRUST I Electric LLC ELECTRICAL ONLY	SIERRA TIMBERS AT HASSAYAMPA AMENDED 1907 FOREST MEADOWS DR	\$172.00 \$23,947.00
4/17/2025 4/9/2025 Owner Name: ABELL KE Contractor Name: Allied B2504-056 4/29/2025 4/16/2025 Owner Name: THOMPSO	ISSUED NNETH R TRUST I Electric LLC ELECTRICAL ONLY PHOTOVOLTAIC OR SOLAR ISSUED	SIERRA TIMBERS AT HASSAYAMPA AMENDED 1907 FOREST MEADOWS DR 108-15-060A	\$172.00 \$23,947.00 \$248.19
4/17/2025 4/9/2025 Owner Name: ABELL KE contractor Name: Allied B2504-056 4/29/2025 4/16/2025 Owner Name: THOMPSO	ISSUED NNETH R TRUST I Electric LLC ELECTRICAL ONLY PHOTOVOLTAIC OR SOLAR ISSUED ON FERRIS &	SIERRA TIMBERS AT HASSAYAMPA AMENDED 1907 FOREST MEADOWS DR 108-15-060A	\$172.00 \$23,947.00 \$248.19
4/17/2025 4/9/2025 Owner Name: ABELL KE Contractor Name: Allied B2504-056 4/29/2025 4/16/2025 Owner Name: THOMPSC Contractor Name: FREE	ISSUED NNETH R TRUST I Electric LLC ELECTRICAL ONLY PHOTOVOLTAIC OR SOLAR ISSUED ON FERRIS & DOM FOREVER ARIZONA LLC	SIERRA TIMBERS AT HASSAYAMPA AMENDED 1907 FOREST MEADOWS DR 108-15-060A COUNTRY CLUB PARK UNIT 8	\$172.00 \$23,947.00 \$248.19 \$248.19
4/17/2025 4/9/2025 Owner Name: ABELL KE contractor Name: Allied B2504-056 4/29/2025 4/16/2025 Owner Name: THOMPSC contractor Name: FREEL B2504-057	ISSUED NNETH R TRUST Electric LLC ELECTRICAL ONLY PHOTOVOLTAIC OR SOLAR ISSUED ON FERRIS & DOM FOREVER ARIZONA LLC ELECTRICAL ONLY	SIERRA TIMBERS AT HASSAYAMPA AMENDED 1907 FOREST MEADOWS DR 108-15-060A COUNTRY CLUB PARK UNIT 8 1309 RAINDAGGER DR	\$172.00 \$23,947.00 \$248.19 \$248.19 \$16,262.50
4/17/2025 4/9/2025 Owner Name: ABELL KE Contractor Name: Allied B2504-056 4/29/2025 4/16/2025 Owner Name: THOMPSC Contractor Name: FREED B2504-057 4/29/2025 4/16/2025	ISSUED NNETH R TRUST I Electric LLC ELECTRICAL ONLY PHOTOVOLTAIC OR SOLAR ISSUED ON FERRIS & DOM FOREVER ARIZONA LLC ELECTRICAL ONLY PHOTOVOLTAIC OR SOLAR ISSUED MAN KIM C & JEANNE M REVOC FAN	SIERRA TIMBERS AT HASSAYAMPA AMENDED 1907 FOREST MEADOWS DR 108-15-060A COUNTRY CLUB PARK UNIT 8 1309 RAINDAGGER DR 105-04-235 CLIFF ROSE UNIT 7	\$172.00 \$23,947.00 \$248.19 \$248.19 \$16,262.50 \$189.41
4/17/2025 4/9/2025 Owner Name: ABELL KE Contractor Name: Allied B2504-056 4/29/2025 4/16/2025 Owner Name: THOMPSO Contractor Name: FREED B2504-057 4/29/2025 4/16/2025 Owner Name: ZIMMERN	ISSUED NNETH R TRUST I Electric LLC ELECTRICAL ONLY PHOTOVOLTAIC OR SOLAR ISSUED ON FERRIS & OOM FOREVER ARIZONA LLC ELECTRICAL ONLY PHOTOVOLTAIC OR SOLAR ISSUED MAN KIM C & JEANNE M REVOC FAM al Energy LLC	SIERRA TIMBERS AT HASSAYAMPA AMENDED 1907 FOREST MEADOWS DR 108-15-060A COUNTRY CLUB PARK UNIT 8 1309 RAINDAGGER DR 105-04-235 CLIFF ROSE UNIT 7	\$172.00 \$23,947.00 \$248.19 \$248.19 \$16,262.50 \$189.41
4/17/2025 4/9/2025 Owner Name: ABELL KE Contractor Name: Allied B2504-056 4/29/2025 4/16/2025 Owner Name: THOMPSO Contractor Name: FREED B2504-057 4/29/2025 4/16/2025 Owner Name: ZIMMERN	ISSUED NNETH R TRUST I Electric LLC ELECTRICAL ONLY PHOTOVOLTAIC OR SOLAR ISSUED ON FERRIS & OOM FOREVER ARIZONA LLC ELECTRICAL ONLY PHOTOVOLTAIC OR SOLAR ISSUED MAN KIM C & JEANNE M REVOC FAM al Energy LLC	SIERRA TIMBERS AT HASSAYAMPA AMENDED 1907 FOREST MEADOWS DR 108-15-060A COUNTRY CLUB PARK UNIT 8 1309 RAINDAGGER DR 105-04-235 CLIFF ROSE UNIT 7 MILY TRUST	\$172.00 \$23,947.00 \$248.19 \$248.19 \$16,262.50 \$189.41 \$189.41
4/17/2025 4/9/2025 Owner Name: ABELL KE Contractor Name: Allied B2504-056 4/29/2025 4/16/2025 Owner Name: THOMPSO Contractor Name: FREED B2504-057 4/29/2025 4/16/2025 Owner Name: ZIMMERN	ISSUED NNETH R TRUST I Electric LLC ELECTRICAL ONLY PHOTOVOLTAIC OR SOLAR ISSUED ON FERRIS & OOM FOREVER ARIZONA LLC ELECTRICAL ONLY PHOTOVOLTAIC OR SOLAR ISSUED MAN KIM C & JEANNE M REVOC FAM al Energy LLC	SIERRA TIMBERS AT HASSAYAMPA AMENDED 1907 FOREST MEADOWS DR 108-15-060A COUNTRY CLUB PARK UNIT 8 1309 RAINDAGGER DR 105-04-235 CLIFF ROSE UNIT 7 MILY TRUST	\$172.00 \$23,947.00 \$248.19 \$248.19 \$16,262.50 \$189.41 \$189.41 \$189.41

City of Prescott Date Range Between 4/1/2025 and 4/30/2025

OUTINOT P	RESCOTT
<u></u>	C
Franks	y's Hometown
Evergova	ys T Comecown

B2503-008	FENCES AND WALLS	137 N MARINA ST	\$12,000.00
4/22/2025	FENCE 6FT AND UNDER COMMERCIAL OR MULTIFAMILY	113-16-072	\$130.00
3/3/2025	ISSUED	PRESCOTT ORIGINAL TOWNSITE	\$130.00
Owner Name: TAO ALL Contractor Name: Dav	IANCE FOUNDATION id DeLay- Owner Builder		
B2504-065	FENCES AND WALLS	2840 JERRY ST	\$4,190.00
4/28/2025	FENCE 6FT AND UNDER COMMERCIAL OR MULTIFAMILY	106-47-350	\$130.00
4/18/2025	ISSUED	NORTH LAKE PHASE 3 REPLAT LOTS 82 -85	\$130.00

Owner Name: EPPERS ROBERT L

Contractor Name: AMERICAN FENCE COMPANY OF ARIZONA INC

Number of FENC	Number of FENCES AND WALLS/FENCE 6FT AND UNDER COMMERCIAL OR MULTIFAMILY Permits:		
		Valuation:	\$16,190.00
		Fees Charged:	\$260.00
		Fees Paid:	\$260.00
B2502-023	FENCES AND WALLS	443 CAMPBELL ST	\$3,000.00
4/9/2025	FENCE 6FT AND UNDER RESIDENTIAL	113-14-014	\$65.00
2/6/2025	FINALED	BASHFORD ADD	\$65.00
Owner Name: RHODES C Contractor Name: CRAIG	CRAIG M & 6 RHODES OWNER BUILDER		
B2503-106	FENCES AND WALLS	356 BADGER CT	\$1,000.00
B2503-106 4/15/2025	FENCES AND WALLS FENCE 6FT AND UNDER RESIDENTIAL	356 BADGER CT 116-28-025A	\$1,000.00 \$130.00
	FENCE 6FT AND UNDER		
4/15/2025 3/26/2025 Dwner Name: GARDUNG	FENCE 6FT AND UNDER RESIDENTIAL	116-28-025A PRESCOTT VIEW NORTH REPLAT 4	\$130.00
4/15/2025 3/26/2025 Dwner Name: GARDUNO	FENCE 6FT AND UNDER RESIDENTIAL ISSUED	116-28-025A PRESCOTT VIEW NORTH REPLAT 4	\$130.00
4/15/2025 3/26/2025 Dwner Name: GARDUNC Contractor Name: Jayne	FENCE 6FT AND UNDER RESIDENTIAL ISSUED D SAMUEL J & JAYNE E RS Garduno - OWNER BUILDER	116-28-025A PRESCOTT VIEW NORTH REPLAT 4 LOTS 25-26	\$130.00 \$130.00

City of Prescott Date Range Between 4/1/2025 and 4/30/2025

Num	Number of FENCES AND WALLS/FENCE 6FT AND UNDER RESIDENTIAL Permits:			
	Valuation: Fees Charged:		\$29,000.00 \$325.00	
		Fees Paid:	\$325.00	
B2503-036	FENCES AND WALLS	1618 BONAVISTA PL	\$52,000.00	
4/18/2025	RETAINING WALL OVER 32 INCHES	106-18-849	\$462.80	
3/12/2025	ISSUED	CANYON MEADOWS ESTATES	\$462.80	
Owner Name: ROY FAM Contractor Name: J Co (
B2503-037	FENCES AND WALLS	1616 BONAVISTA PL	\$52,000.00	
4/18/2025	RETAINING WALL OVER 32 INCHES	106-18-850	\$462.80	
3/12/2025	ISSUED	CANYON MEADOWS ESTATES	\$462.80	
Owner Name: MEIERBA Contractor Name: J Co (
B2503-038	FENCES AND WALLS	1614 BONAVISTA PL	\$52,000.00	
4/18/2025	RETAINING WALL OVER 32 INCHES	106-18-851	\$462.80	
3/12/2025	ISSUED	CANYON MEADOWS ESTATES	\$462.80	
Owner Name: WATERS Contractor Name: J Co (SYLVIA LOIS REVOCABLE FAMILY TRU Contracting LLC - MAX	ST		
B2503-039	FENCES AND WALLS	1612 BONAVISTA PL	\$52,000.00	
4/18/2025	RETAINING WALL OVER 32 INCHES	106-18-852	\$462.80	
3/12/2025	ISSUED	CANYON MEADOWS ESTATES	\$462.80	
Owner Name: EICHMAN Contractor Name: J Co (
B2503-040	FENCES AND WALLS	1610 BONAVISTA PL	\$52,000.00	
4/18/2025	RETAINING WALL OVER 32 INCHES	106-18-853	\$462.80	
3/12/2025	ISSUED	CANYON MEADOWS ESTATES	\$462.80	
Owner Name: BUTLER K Contractor Name: J Co (

CITY OF PRESCOTT

CITY OF PRESCOTT Everybody's Hometown

B2503-125	FENCES AND WALLS	1504 OREGON AVE	\$1,000.00
4/30/2025	RETAINING WALL OVER 32 INCHES	111-09-164B	\$172.00
3/31/2025	ISSUED		\$172.00

Owner Name: BENNETT DENNIS & MICHELE (RS) Contractor Name: Dennis Bennett- Owner Builder

Number of FENCES AND WALLS/RETAINING WALL OVER 32 INCHES Permits:			6
		Valuation:	\$261,000.00
		Fees Charged:	\$2,486.00
		Fees Paid:	\$2,486.00
FIRE2503-027	FIRE BLASTING AND EXPLOSIVES	609 BAGBY DR	\$100,000.00
4/18/2025	30 DAY SINGLE PROJECT	113-03-076A	\$75.00
3/26/2025	ISSUED		\$75.00

Owner Name: MONTEZUMA HEIGHTS INVESTORS LLC Contractor Name:

Number of FIRE BLASTING AND EXPLOSIVES/30 DAY SINGLE PROJECT Permits:		1	
	Valuation: Fees Charged:		\$100,000.00
			\$75.00
		Fees Paid:	\$75.00
FIRE2504-014	FIRE SPECIAL INSPECTIONS	201 N MONTEZUMA ST	\$0.00
4/29/2025	SPECIAL EVENT INSPECTIONS	113-15-071A	\$0.00
4/14/2025	ISSUED	PRESCOTT ORIGINAL TOWNSITE REPLAT LOTS 6, 8, 10,	\$0.00

Owner Name: CITY OF PRESCOTT Contractor Name:

Number of FIRE SPECIAL INSPECTIONS/SPECIAL EVENT INSPECTIONS Permits:		PECIAL EVENT INSPECTIONS Permits:	1	
	Valuation: Fees Charged:		\$0.00	
			\$0.00	
		Fees Paid:	\$0.00	
FIRE2502-004	FIRE SPRINKLERS AND ALARMS	213 N MARINA ST	\$3,000.00	
4/14/2025	AUTOMATIC FIRE SPRINKLER AND ALARM SYSTEM - COMMERCIAL	113-16-028	\$150.00	
2/4/2025	ISSUED	PRESCOTT ORIGINAL TOWNSITE	\$150.00	
Owner Name: LYNX CAP Contractor Name:	PITAL CHINO LLC			
FIRE2503-023	FIRE SPRINKLERS AND ALARMS	1003 WILLOW CREEK RD	\$10,830.00	



CITYOF PRESCOTT Everybody's HometownCity of Prescott Date Range Between 4/1/2025 and 4/30/2025				
4/1/2025	AUTOMATIC FIRE SPRINKLER AND ALARM SYSTEM - COMMERCIAL	116-19-004H	\$225.00	
3/20/2025	RECORD CLOSED		\$225.00	
wner Name: CENTRAL ontractor Name:	YAVAPAI HOSPITAL DISTRICT			
FIRE2503-024	FIRE SPRINKLERS AND ALARMS	1003 WILLOW CREEK RD	\$11,991.00	
4/1/2025	AUTOMATIC FIRE SPRINKLER AND ALARM SYSTEM - COMMERCIAL	116-19-004H	\$225.00	
3/20/2025	RECORD CLOSED		\$225.00	
Owner Name: CENTRAL Contractor Name:	YAVAPAI HOSPITAL DISTRICT			
FIRE2504-004	FIRE SPRINKLERS AND ALARMS	2575 MELVILLE RD	\$3,043.91	
4/21/2025	AUTOMATIC FIRE SPRINKLER AND ALARM SYSTEM - COMMERCIAL	103-01-191D	\$225.00	
	COMMENCIAL			
	ISSUED	PRESCOTT AIRPARK UNIT 1 TRACTS 1- 2	\$225.00	
Owner Name: Pure Wa Contractor Name:	ISSUED		\$225.00 4	
Owner Name: Pure Wa Contractor Name:	ISSUED	2 FIRE SPRINKLER AND ALARM SYSTEM -		
Owner Name: Pure Wa Contractor Name:	ISSUED	2 FIRE SPRINKLER AND ALARM SYSTEM - COMMERCIAL Permits:	4	
Owner Name: Pure Wa Contractor Name: Number of FIRE SPRIN	ISSUED fer IKLERS AND ALARMS/AUTOMATIC I	2 FIRE SPRINKLER AND ALARM SYSTEM - COMMERCIAL Permits: Valuation: Fees Charged: Fees Paid:	4 \$28,864.91 \$825.00 \$825.00	
owner Name: Pure Wa ontractor Name: Number of FIRE SPRIN FIRE2502-008	ISSUED fer IKLERS AND ALARMS/AUTOMATIC I	2 FIRE SPRINKLER AND ALARM SYSTEM - COMMERCIAL Permits: Valuation: Fees Charged: Fees Paid: 3700 WILLOW CREEK RD	4 \$28,864.91 \$825.00 \$825.00 \$0.00	
Owner Name: Pure Wa Contractor Name: Number of FIRE SPRIN	ISSUED fer IKLERS AND ALARMS/AUTOMATIC I	2 FIRE SPRINKLER AND ALARM SYSTEM - COMMERCIAL Permits: Valuation: Fees Charged: Fees Paid:	4 \$28,864.91 \$825.00 \$825.00	
Owner Name: Pure Wa Contractor Name: Number of FIRE SPRIN FIRE2502-008	ISSUED fer IKLERS AND ALARMS/AUTOMATIC I FIRE SPRINKLERS AND ALARMS AUTOMATIC FIRE SPRINKLER	2 FIRE SPRINKLER AND ALARM SYSTEM - COMMERCIAL Permits: Valuation: Fees Charged: Fees Paid: 3700 WILLOW CREEK RD	4 \$28,864.91 \$825.00 \$825.00 \$0.00	
Owner Name: Pure War Contractor Name: Number of FIRE SPRIN FIRE2502-008 4/24/2025 2/7/2025	ISSUED fer IKLERS AND ALARMS/AUTOMATIC I FIRE SPRINKLERS AND ALARMS AUTOMATIC FIRE SPRINKLER SYSTEM - ONLY - COMMERCIAL	2 FIRE SPRINKLER AND ALARM SYSTEM - COMMERCIAL Permits: Valuation: Fees Charged: Fees Paid: 3700 WILLOW CREEK RD 106-03-004	4 \$28,864.91 \$825.00 \$825.00 \$0.00 \$625.00	
Owner Name: Pure War Contractor Name: Number of FIRE SPRIN FIRE2502-008 4/24/2025 2/7/2025 Owner Name: EMBRY-F	ISSUED fer IKLERS AND ALARMS/AUTOMATIC I FIRE SPRINKLERS AND ALARMS AUTOMATIC FIRE SPRINKLER SYSTEM - ONLY - COMMERCIAL RECORD CLOSED RIDDLE AERONAUTICAL UNIVERSITY I	2 FIRE SPRINKLER AND ALARM SYSTEM - COMMERCIAL Permits: Valuation: Fees Charged: Fees Paid: 3700 WILLOW CREEK RD 106-03-004	4 \$28,864.91 \$825.00 \$825.00 \$0.00 \$625.00	
Owner Name: Pure War Contractor Name: Number of FIRE SPRIN FIRE2502-008 4/24/2025 2/7/2025 Owner Name: EMBRY-F Contractor Name:	ISSUED fer IKLERS AND ALARMS/AUTOMATIC I FIRE SPRINKLERS AND ALARMS AUTOMATIC FIRE SPRINKLER SYSTEM - ONLY - COMMERCIAL RECORD CLOSED RIDDLE AERONAUTICAL UNIVERSITY I	TIRE SPRINKLER AND ALARM SYSTEM - COMMERCIAL Permits: Valuation: Fees Charged: Fees Paid: 3700 WILLOW CREEK RD 106-03-004	4 \$28,864.91 \$825.00 \$825.00 \$0.00 \$625.00 \$625.00	
Owner Name: Pure War Contractor Name: Number of FIRE SPRIN FIRE2502-008 4/24/2025 2/7/2025 Owner Name: EMBRY-F Contractor Name: FIRE2503-031	ISSUED fer IKLERS AND ALARMS/AUTOMATIC I FIRE SPRINKLERS AND ALARMS AUTOMATIC FIRE SPRINKLER SYSTEM - ONLY - COMMERCIAL RECORD CLOSED RIDDLE AERONAUTICAL UNIVERSITY I FIRE SPRINKLERS AND ALARMS AUTOMATIC FIRE SPRINKLER	FIRE SPRINKLER AND ALARM SYSTEM - COMMERCIAL Permits: Valuation: Fees Charged: Fees Paid: 3700 WILLOW CREEK RD 106-03-004	4 \$28,864.91 \$825.00 \$825.00 \$0.00 \$625.00 \$625.00 \$625.00	
Owner Name: Pure War Contractor Name: Number of FIRE SPRIN FIRE2502-008 4/24/2025 2/7/2025 Owner Name: EMBRY-F Contractor Name: FIRE2503-031 4/7/2025	ISSUED fer IKLERS AND ALARMS/AUTOMATIC I FIRE SPRINKLERS AND ALARMS AUTOMATIC FIRE SPRINKLER SYSTEM - ONLY - COMMERCIAL RECORD CLOSED FIRE SPRINKLERS AND ALARMS AUTOMATIC FIRE SPRINKLER SYSTEM - ONLY - COMMERCIAL RECORD CLOSED	FIRE SPRINKLER AND ALARM SYSTEM - COMMERCIAL Permits: Valuation: Fees Charged: Fees Paid: 3700 WILLOW CREEK RD 106-03-004	4 \$28,864.91 \$825.00 \$825.00 \$0.00 \$625.00 \$625.00 \$625.00 \$625.00	
Dwner Name: Pure War Contractor Name: Number of FIRE SPRIN FIRE2502-008 4/24/2025 2/7/2025 Dwner Name: EMBRY-F Contractor Name: FIRE2503-031 4/7/2025 3/27/2025 Dwner Name: ARATA F	ISSUED fer IKLERS AND ALARMS/AUTOMATIC I FIRE SPRINKLERS AND ALARMS AUTOMATIC FIRE SPRINKLER SYSTEM - ONLY - COMMERCIAL RECORD CLOSED FIRE SPRINKLERS AND ALARMS AUTOMATIC FIRE SPRINKLER SYSTEM - ONLY - COMMERCIAL RECORD CLOSED	FIRE SPRINKLER AND ALARM SYSTEM - COMMERCIAL Permits: Valuation: Fees Charged: Fees Paid: 3700 WILLOW CREEK RD 106-03-004	4 \$28,864.91 \$825.00 \$825.00 \$0.00 \$625.00 \$625.00 \$625.00 \$625.00	

	Permits Issued with Fees and Values	
CITY of PRESCOTT Everybody's Hometown	City of Prescott Date Range Between 4/1/2025 and 4/30/2025	

PRESCOTT ORIGINAL TOWNSITE

ISSUED

Number of FIRE SPRINKLERS AND ALARMS/AUTOMATIC FIRE SPRINKLER SYSTEM - ONLY - COMMERCIAL Permits:			3	
		Valuation:	\$0.00	
		Fees Charged:	\$925.00	
		Fees Paid:	\$925.00	
FIRE2405-023	FIRE SPRINKLERS AND ALARMS	1290 RAINDAGGER DR	\$0.00	
4/7/2025	AUTOMATIC FIRE SPRINKLER SYSTEM - RESIDENTIAL	105-04-255B	\$225.00	
5/28/2024	RECORD CLOSED	CLIFF ROSE UNIT 7 REPLAT LOTS 434 435 436	\$225.00	
Dwner Name: LAFFERT Contractor Name:	Y SAMUEL L & ARLENE M RS			
FIRE2406-022	FIRE SPRINKLERS AND ALARMS	1562 SOUTHVIEW DR	\$0.00	
4/9/2025	AUTOMATIC FIRE SPRINKLER SYSTEM - RESIDENTIAL	106-25-035C	\$225.00	
6/25/2024	RECORD CLOSED	SOUTHVIEW UNIT 1 REPLAT LOTS 7-8	\$225.00	
Owner Name: BACA KE Contractor Name:	NNETH GREGORY &			
FIRE2412-004	FIRE SPRINKLERS AND ALARMS	4045 THUNDERING HERD	\$0.00	
4/1/2025	AUTOMATIC FIRE SPRINKLER SYSTEM - RESIDENTIAL	103-18-087	\$225.00	
12/2/2024	RECORD CLOSED	YAVAPAI HILLS UNIT 7	\$225.00	
Owner Name: ADAMSC Contractor Name:	N GREGORY RYAN & QUINCI A (RS)			
FIRE2412-020	FIRE SPRINKLERS AND ALARMS	5132 IRON STONE WAY	\$0.00	
4/1/2025	AUTOMATIC FIRE SPRINKLER SYSTEM - RESIDENTIAL	103-04-563	\$225.00	
12/20/2024	RECORD CLOSED	GRANITE DELLS ESTATES PHASE 5	\$225.00	
Owner Name: MURPHY Contractor Name:	BILL & MICHELE (RS)			
FIRE2501-003	FIRE SPRINKLERS AND ALARMS	1226 EAGLE DR	\$0.00	
4/10/2025	AUTOMATIC FIRE SPRINKLER SYSTEM - RESIDENTIAL	111-11-085D	\$225.00	
1/7/2025	RECORD CLOSED		\$225.00	
Owner Name: BURTON Contractor Name:	LAWRENCE L JR & LAURI M JT			

4/17/2025

Owner Name: PRESCOTT HOTEL SO LLC



\$150.00

City of Prescott

Date Range Between 4/1/2025 and 4/30/2025

Number of FIRE SPRIN	KLERS AND ALARMS/AUTOMATIC FIRE	SPRINKLER SYSTEM - RESIDENTIAL Permits:	5
		Valuation:	\$0.00
		Fees Charged:	\$1,125.00
		Fees Paid:	\$1,125.00
FIRE2502-007	FIRE SPRINKLERS AND ALARMS	3700 WILLOW CREEK RD	\$1,500.00
4/24/2025	FIRE ALARM AND DETECTION SYSTEM - ONLY - COMMERCIAL	106-03-004	\$570.00
2/6/2025	RECORD CLOSED		\$570.00
Owner Name: EMBRY-R Contractor Name:	IDDLE AERONAUTICAL UNIVERSITY INC		
FIRE2503-003	FIRE SPRINKLERS AND ALARMS	1901 E STATE ROUTE 69	\$5,291.00
4/9/2025	FIRE ALARM AND DETECTION SYSTEM - ONLY - COMMERCIAL	800-07-001S	\$375.00
3/3/2025	ISSUED		\$375.00
Owner Name: INDIAN R Contractor Name:	ESERVATION LAND		
FIRE2503-021	FIRE SPRINKLERS AND ALARMS	570 5TH ST	\$0.00
4/8/2025	FIRE ALARM AND DETECTION SYSTEM - ONLY - COMMERCIAL	113-04-023	\$375.00
3/18/2025	ISSUED	DAMERON PARK ADD	\$375.00
Owner Name: HASSAYA Contractor Name:	MPA HOLDINGS OF PRESCOTT LLC		
FIRE2503-033	FIRE SPRINKLERS AND ALARMS	750 WHIPPLE ST	\$0.00
4/9/2025	FIRE ALARM AND DETECTION SYSTEM - ONLY - COMMERCIAL	116-19-028A	\$150.00
3/31/2025	ISSUED		\$150.00
Owner Name: PRESCOT Contractor Name:	T YMCA YAVAPAI COUNTY		
FIRE2504-013	FIRE SPRINKLERS AND ALARMS	882 SUNSET AVE	\$1,000.00
4/17/2025	FIRE ALARM AND DETECTION SYSTEM - ONLY - COMMERCIAL	115-09-019B	\$225.00
4/14/2025	RECORD CLOSED	GARDENLAND TRACT	\$225.00

CITY OF PRESCOTT

City of Prescott Date Range Between 4/1/2025 and 4/30/2025

Owner Name: GRANITE PEAK UNITARIAN UNIV CHURCH Contractor Name:

CITY OF PRESCOTT

Everybody's Hometown

FIRE2504-016	FIRE SPRINKLERS AND ALARMS	1470 GAIL GARDNER WAY	\$2,884.54
4/24/2025	FIRE ALARM AND DETECTION SYSTEM - ONLY - COMMERCIAL	115-05-166T	\$150.00
4/15/2025	ISSUED	SHOPS AT THE BOULDERS LOT 3	\$150.00
Owner Name: VITAMIN Contractor Name:	COTTAGE NATURAL FOOD MARKETS	INC	
FIRE2504-017	FIRE SPRINKLERS AND ALARMS	433 MILLER VALLEY RD	\$1,380.94
4/25/2025	FIRE ALARM AND DETECTION SYSTEM - ONLY - COMMERCIAL	113-09-053N	\$150.00
4/15/2025	ISSUED		\$150.00
Owner Name: AUTOZOI	NE INC		

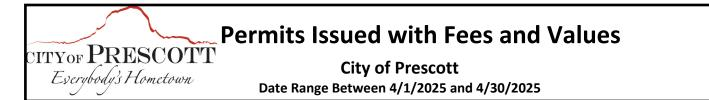
Contractor Name:

Number of FIRE	SPRINKLERS AND ALARMS/FIRE ALAI	7	
		Valuation:	\$12,056.48
		Fees Charged:	\$1,995.00
		Fees Paid:	\$1,995.00
ENG2409-008	GRADING AND DRAINAGE ONLY	3219 LAKESIDE VILLAGE	\$25,000.00
4/10/2025	MULTI SITE	106-47-329	\$555.30
9/18/2024	ISSUED	RESERVE AT WILLOW HILLS COMM CENTER	\$555.30

Owner Name: REDFOOT PROPERTIES LLC Contractor Name: Reserve Builders LLC

	Number of GRADING AND DRA	INAGE ONLY/MULTI SITE Permits:	1
		Valuation:	\$25,000.00
		Fees Charged:	\$555.30
		Fees Paid:	\$555.30
ENG2501-006	GRADING AND DRAINAGE ONLY	2540 SANDIA DR	\$50,000.00
4/15/2025	SINGLE SITE RESIDENTIAL	116-10-081	\$186.27
1/7/2025	ISSUED	SUBURBAN ACRES	\$186.27
Owner Name: Norman Contractor Name: Prim			
ENG2502-005	GRADING AND DRAINAGE ONLY	1793 SAVAGE LN S	\$10,000.00
4/2/2025	SINGLE SITE RESIDENTIAL	105-04-018A	\$244.05
2/10/2025	ISSUED	SAVAGE MOUNTAIN	\$244.05





Owner Name: MCGRANE DENNIS M & KAREN H RS Contractor Name: Kelikana Development Inc

Numbe	Number of GRADING AND DRAINAGE ONLY/SINGLE SITE RESIDENTIAL Permits:		
		Valuation:	\$60,000.00
		Fees Charged:	\$430.32
		Fees Paid:	\$430.32
ENG2204-001	GRADING DRAINAGE AND UTILITY COMBO	609 BAGBY DR	\$4,900,558.00
4/8/2025	SINGLE SITE	113-03-076A	\$67,293.70
4/4/2022	ISSUED		\$67,293.70
Owner Name: MONTEZU	IMA HEIGHTS INVESTORS LLC		

Contractor Name: Founders Building Group

Nu	Imber of GRADING DRAINAGE AND U	JTILITY COMBO/SINGLE SITE Permits:	1
		Valuation:	\$4,900,558.00
		Fees Charged:	\$67,293.70
		Fees Paid:	\$67,293.70
FIRE2503-005	KITCHEN HOOD SUPPRESSION	3460 GATEWAY BLVD	\$4,200.00
4/14/2025	Unassigned	103-20-598P	\$375.00
3/7/2025	ISSUED		\$375.00
Owner Name: ESPIRE A Contractor Name: Perso	Z LLC onnel Safety Enterprises		
FIRE2503-030	KITCHEN HOOD SUPPRESSION	3180 TOUCHMARK BLVD	\$3,095.48
4/9/2025	Unassigned	103-20-713	\$375.00
3/27/2025	ISSUED	TOUCHMARK AT THE RANCH REVISION OF PLAT	\$375.00
	IARK AT THE RANCH LLC s Corporation No 2 DBA Cintas Fire P	rotection	
FIRE2503-032	KITCHEN HOOD SUPPRESSION	106 W GURLEY ST UNIT 200	\$0.00
4/7/2025	Unassigned	113-15-112A	\$375.00
3/28/2025	ISSUED	PRESCOTT ORIGINAL TOWNSITE REPLAT LOTS 3-5 BLK 8	\$375.00
		REFLAT LOTS 5-5 BER 6	
	LOCK LLC om Steel Fabrication Inc		
	om Steel Fabrication Inc	D SUPPRESSION/Unassigned Permits:	3
	om Steel Fabrication Inc		3 \$7,295.48
Owner Name: UNION B Contractor Name: Custo	om Steel Fabrication Inc	D SUPPRESSION/Unassigned Permits:	-



City of Prescott Date Range Between 4/1/2025 and 4/30/2025

B2504-016 MECHANICAL ONLY 300 LAURELEAF DR \$1,900.00 4/24/2025 HVAC NEW INSTALL 107-27-008 \$275.00 4/4/2025 ISSUED HIDDEN VALLEY RANCH PHASE 13 \$275.00 wirer Name: PUCCIO KENNETH W & JERI L RS ontractor Name: Kenny Puccio \$151.117.00 \$13.117.00 4/17/2025 HVAC NEW INSTALL 108-19-314 \$172.00 4/11/2025 ISSUED CANYON RIDGE AT HASSAYAMPA REPLAT LOT P \$172.00 4/11/2025 ISSUED CANYON RIDGE AT HASSAYAMPA REPLAT LOT P \$172.00 wirer Name: SMITH LIVING TRUST ontractor Name: Goettl'S High Desert Mechanical Inc \$20,415.00 \$221.18 9/2504-067 MECHANICAL ONLY 2879 NINTA DR \$220.415.00 4/25/2025 HISUED VISTA DEL LAGO UNIT 3 \$221.18 9/25/2025 ISSUED VISTA DEL LAGO UNIT 3 \$35,432.00 wirer Name: WEGNAR ROBERT UI & ontractor Name: Comfort Pro Heating and Cooling Inc \$36,68.18 \$668.18 B2503-017 MODEL SITE 6129 LONESOME DR \$231,546.00 4/17/2025 ISSUED SA14,142.92 wirer Name: Kermore		Date Range B	etween 4/1/2025 and 4/30/2025	
4/4/2025 ISSUED HIDDEN VALLEY RANCH PHASE 13 \$275.00 winer Name: PUCCIO KENNETH W & JERI L RS S03 LODGE TRAIL CIR \$13,117.00 4/17/2025 HVAC NEW INSTALL 108-19-314 \$172.00 4/11/2025 ISSUED CANYON RIDGE TH ASSAYAMPA REPLAT LOT P \$120,01 winer Name: SMITH LIVING TRUST ontractor Name: South High Desert Mechanical Inc \$20,415.00 \$221,18 B2504-067 MECHANICAL ONLY 2879 NINTA DR \$220,415.00 4/21/2025 HVAC NEW INSTALL 106-19-076 \$221,18 4/21/2025 ISSUED VISTA DEL LAGO UNIT 3 \$221.18 4/21/2025 ISSUED VISTA DEL LAGO UNIT 3 \$221.18 winer Name: Comfort Pro Heating and Cooling Inc \$17,00 \$17,00 Number of MECHANICAL ONLY/HVAC NEW INSTALL Permits: Sofe68.18 Res Paid: \$35,432.00 Valuation: \$35,432.00 Fees Charged: \$668.18 B2503-017 MODEL SITE 6129 LONESOME DR \$291,546.00 4/4/2025 ISSUED SILED \$14,142.92 3/6/2025 ISSUED GRANITE DELIS ESTATES PHASE 3C \$18,764.14 3/20/2025 ISSUED GRANITE DELIS ESTATES PHASE 3C \$18	B2504-016	MECHANICAL ONLY	300 LAURELEAF DR	\$1,900.00
wwer Name: PUCCIO KENNETH W & JERI L RS ontractor Name: Kenny Puccio B2504-043 MECHANICAL ONLY 503 LODGE TRAIL CIR \$13,117.00 4/17/2025 HVAC NEW INSTALL 108-19-314 \$172.00 4/11/2025 ISSUED CANYON RIDGE AT HASSAYAMPA \$172.00 REPLAT LOT P wmer Name: SMITH LUVING TRUST pontractor Name: Goettl's High Desert Mechanical Inc B2504-067 MECHANICAL ONLY 2879 NINTA DR \$20,415.00 4/25/2025 HVAC NEW INSTALL 106-19-076 \$221.18 4/21/2025 ISSUED VISTA DEL LAGO UNIT 3 \$221.18 4/21/2025 ISSUED VISTA DEL LAGO UNIT 3 \$221.18 wmer Name: WGGNAR ROBERT UI & ontractor Name: Comfort Pro Heating and Cooling Inc Number of MECHANICAL ONLY/HVAC NEW INSTALL Permits: 3 Valuation: \$35,432.00 Fees Charged: \$668.18 Fees Paid: \$668.18 B2503-017 MODEL SITE 6129 LONESOME DR \$2291,546.00 4/7/2025 NEW SINGLE FAMILY 102-05-060 \$14,142.92 3/6/2025 ISSUED \$14,142.92 3/6/2025 ISSUED \$14,142.92 3/6/2025 ISSUED \$14,142.92 WMER Name: EVERTORE HOMES B2503-076 MODEL SITE 3142 WILLOW BUTTE CIR \$6688,088.00 4/4/2025 NEW SINGLE FAMILY 103-69-626 \$18,764.14 3/20/2025 ISSUED GRANITE DELLS ESTATES PHASE 3C \$18,764.14 3/20/2025 ISSUED GRANITE DELLS ESTATES PHASE 3B \$18,192.74 3/21/2025 NEW SINGLE FAMILY 103-69-429 \$18,192.74 WMER Name: WOODSIDE HOMES SALES AZ LLC DITTACTOR Name: WOODSIDE HOMES SALES AZ LLC DITTACTOR NAME: WOODSIDE HOMES SALES AZ LLC DITTACTOR NAME	4/24/2025	HVAC NEW INSTALL	107-27-008	\$275.00
Distractor Name: Kenny Puccio Sol LODGE TRAIL CIR \$13,117.00 4/17/2025 HVAC NEW INSTALL 108-19-314 \$172.00 4/11/2025 ISSUED CANYON RIDGE AT HASSAYAMPA REPLAT LOT P \$172.00 wmer Name: SMITH LIVING TRUST ontractor Name: Goettl's High Desert Mechanical Inc \$20,415.00 \$20,415.00 4/25/2025 HVAC NEW INSTALL 106-19-076 \$221.18 4/25/2025 HVAC NEW INSTALL 106-19-076 \$221.18 4/21/2025 ISSUED VISTA DEL LAGO UNIT 3 \$221.18 4/21/2025 HVAC NEW INSTALL 106-19-076 \$221.18 4/21/2025 ISSUED VISTA DEL LAGO UNIT 3 \$221.18 4/21/2025 INMber of MECHANICAL ONLY/HVAC NEW INSTALL Permits: 3 Avaluation: \$35,432.00 \$668.18 Fees Paid: \$668.18 \$668.18 Fees Paid: \$291,546.00 \$14,142.92 3/6/2025 ISSUED SUB \$142.412.92 3/6/2025 ISSUED GRANITE DELLS SOME DR \$291,546.00 4/4/2025 NEW SINGLE FAMILY 103-69-626 <td>4/4/2025</td> <td>ISSUED</td> <td>HIDDEN VALLEY RANCH PHASE 13</td> <td>\$275.00</td>	4/4/2025	ISSUED	HIDDEN VALLEY RANCH PHASE 13	\$275.00
4/17/2025 HVAC NEW INSTALL 108-19-314 \$172.00 4/11/2025 ISSUED CANYON RIDGE AT HASSAYAMPA REPLAT LOT P \$172.00 winer Name: SMITH LIVING TRUST ontractor Name: Goettl's High Desert Mechanical Inc \$20,415.00 \$20,415.00 4/25/2025 HVAC NEW INSTALL 106-19-076 \$221.18 4/21/2025 ISSUED VISTA DEL LAGO UNIT 3 \$221.18 4/21/2025 ISSUED VISTA DEL LAGO UNIT 3 \$221.18 winer Name: WEGNAR ROBERT UI & ontractor Name: Comfort Pro Heating and Cooling Inc \$35,432.00 \$668.18 Fees Phaid: \$35,432.00 Fees Phaid: \$3668.18 Fees Phaid: \$3668.18 Fees Phaid: \$668.18 Fees Phaid: \$668.18 Fees Phaid:				
4/11/2025ISSUEDCANYON RIDGE AT HASSAYAMPA REPLAT LOT P\$172.00wmer Name: SMITH LLVING TRUST pontractor Name: Goettl's High Desert Mechanical Inc\$20,415.00 B2504-067 MECHANICAL ONLY2879 NINTA DR\$20,415.004/25/2025HVAC NEW INSTALL106-19-076\$221.134/21/2025ISSUEDVISTA DEL LAGO UNIT 3\$252.13wmer Name: WEGNAR ROBERT UI & ontractor Name: Comfort Pro Heating and Cooling Inc Xumber of MECHANICAL ONLY/HVAC NEW INSTALL Permits:3 Valuation:\$35,432.00Fees Charged:\$668.18Fees Charged:\$668.18Fees Charged:\$668.18Fees Paid:\$291,546.004/7/2025NEW SINGLE FAMILY102-05-060\$14,142.923/6/2025ISSUED\$142 WILLOW BUTTE CIR\$6688,088.004/4/2025NEW SINGLE FAMILY103-69-626\$18,764.143/20/2025ISSUEDGRANITE DELLS ESTATES PHASE 3C\$18,764.143/20/2025ISSUEDGRANITE DELLS ESTATES PHASE 3C\$18,764.143/20/2025ISSUEDGRANITE DELLS ESTATES PHASE 3B\$18,192.744/4/2025NEW SINGLE FAMILY103-69-429\$18,192.743/21/2025ISSUEDGRANITE DELLS ESTATES PHASE 3B\$18,192.744/4/2025NEW SINGLE FAMILY103-69-429\$18,192.744/21/2025ISSUEDGRANITE DELLS ESTATES PHASE 3B\$18,192.744/21/2025ISSUEDGRANITE DELLS ESTATES PHASE 3B\$18,192.74 <t< td=""><td>B2504-043</td><td>MECHANICAL ONLY</td><td>503 LODGE TRAIL CIR</td><td>\$13,117.00</td></t<>	B2504-043	MECHANICAL ONLY	503 LODGE TRAIL CIR	\$13,117.00
REPLAT LOT P MITH LIVING TRUST contractor Name: Goettl's High Desert Mechanical inc B2504-067 MECHANICAL ONLY 2879 NINTA DR \$20,415.00 4/25/2025 HVAC NEW INSTALL 106-19-076 \$221.18 4/21/2025 ISSUED VISTA DEL LAGO UNIT 3 \$221.18 WIGHT NEW KEGNAR ROBERT UI & ontractor Name: Comfort Pro Heating and Cooling Inc Valuation: \$325,432.00 Fees Charged: \$668.18 Pees Paid: \$254,32.00 Fees Charged: \$668.18 Fees Charged: \$668.18 Fees Charged: \$2668.18 Fees Paid: \$291,546.00 4/7/2025 NEW SINGLE FAMILY 102-05-060 \$14,142.92 3/6/2025 ISSUED \$142 WILLOW BUTTE CIR \$688,088.00 4/4/2025 NEW SINGLE FAMILY 103-69-626 \$18,764.14 3/20/2025 ISSUED GRANITE DELLS ESTATES PHASE 3C \$18,764.14 3/20/2025 ISSUED GRANITE DELLS ESTATES PHASE 3C \$18,192.74 3/21/2025 ISSUED GRANITE DELLS ESTATES PHASE 3B	4/17/2025	HVAC NEW INSTALL	108-19-314	\$172.00
bantractor Name: Goettl's High Desert Mechanical Inc B2504-067 MECHANICAL ONLY 2879 NINTA DR \$20,415.00 4/25/2025 HVAC NEW INSTALL 106-19-076 \$221.18 4/21/2025 ISSUED VISTA DEL LAGO UNIT 3 \$221.18 where Name: WEGNAR ROBERT UI & ontractor Name: Comfort Pro Heating and Cooling Inc Number of MECHANICAL ONLY/HVAC NEW INSTALL Permits: 3 Valuation: \$35,432.00 Fees Charged: \$668.18 Fees Paid: \$668.18 B2503-017 MODEL SITE 6129 LONESOME DR \$291,546.00 4/7/2025 NEW SINGLE FAMILY 102-05-060 \$14,142.92 3/6/2025 ISSUED \$142,4292 3/6/2025 ISSUED \$142,4292 WHER Name: ASH-DORN LLC bontractor Name: Evermore Homes B2503-076 MODEL SITE 3142 WILLOW BUTTE CIR \$6688,088.00 4/4/2025 NEW SINGLE FAMILY 103-69-626 \$18,764.14 3/20/2025 ISSUED GRANITE DELLS ESTATES PHASE 3C \$18,764.14 3/20/2025 ISSUED GRANITE DELLS ESTATES PHASE 3C \$18,764.14 3/20/2025 NEW SINGLE FAMILY 103-69-429 \$18,192.74 3/21/2025 NEW SINGLE FAMILY 103-69-429 \$18,192.74 3/21/2025 ISSUED GRANITE DELLS ESTATES PHASE 3B \$18,192.74 WINER Name: WOODSIDE HOMES SALES AZ LLC ontractor Name: WOODSIDE HOMES SALES AZ LLC ONTRO NAME: WOODSIDE HO	4/11/2025	ISSUED		\$172.00
4/25/2025 HVAC NEW INSTALL 106-19-076 \$221.18 4/21/2025 ISSUED VISTA DEL LAGO UNIT 3 \$221.18 wher Name: WEGNAR ROBERT UI & status \$221.18 ontractor Name: Comfort Pro Heating and Cooling Inc 3 Valuation: \$35,432.00 Fees Charged: \$668.18 Pees Charged: \$668.18 Fees Paid: \$668.18 B2503-017 MODEL SITE 6129 LONESOME DR \$291,546.00 4/7/2025 NEW SINGLE FAMILY 102-05-060 \$14,142.92 3/6/2025 ISSUED \$141,142.92 \$141,142.92 wher Name: ASH-DORN LLC				
4/21/2025ISSUEDVISTA DEL LAGO UNIT 3\$221.18Number of MECHANICAL ONLY/HVAC NEW INSTALL Permits:3Valuation:\$35,432.00Fees Charged:\$668.18Valuation:\$35,432.00Fees Charged:\$668.18B2503-017MODEL SITE6129 LONESOME DR\$291,546.004/7/2025NEW SINGLE FAMILY102-05-060\$14,142.923/6/2025ISSUED\$14,142.92\$14,142.923/6/2025ISSUED\$14,221\$14,142.92Where Name: ASH-DORN LLContractor Name: Evermore HomesB2503-076MODEL SITE3142 WILLOW BUTTE CIR\$688,088.004/4/2025NEW SINGLE FAMILY103-69-626\$18,764.143/20/2025ISSUEDGRANITE DELLS ESTATES PHASE 3C\$18,764.14where Name: WOODSIDE HOMES SALES AZ LLC5226 DELLS RAIL TRL\$617,416.004/4/2025NEW SINGLE FAMILY103-69-629\$18,192.743/21/2025ISSUEDGRANITE DELLS ESTATES PHASE 3B\$18,192.743/21/2025ISSUEDGRANITE DELLS ESTATES PHASE 3B\$18,192.74where Name: WOODSIDE HOMES SALES AZ LLCGRANITE DELLS ESTATES PHASE 3B\$18,192.74where Name: WOODSIDE HOMES SALES AZ LLCSUEDGRANITE DELLS ESTATES PHASE 3B\$18,192.74where Name: WOODSIDE HOMES SALES AZ LLCB2503-092MODEL SITE6104 LONESOME DR\$296,494.00	B2504-067	MECHANICAL ONLY	2879 NINTA DR	\$20,415.00
where Name: WEGNAR ROBERT UI & ontractor Name: Comfort Pro Heating and Cooling Inc Number of MECHANICAL ONLY/HVAC NEW INSTALL Permits: Salar Valuation: S35,432.00 Fees Charged: S668.18 Fees Paid: S668.18 Fees Paid: S668.18 82503-017 MODEL SITE 6129 LONESOME DR S291,546.00 4/7/2025 NEW SINGLE FAMILY 102-05-060 \$14,142.92 3/6/2025 ISSUED \$14,142.92 3/6/2025 ISSUED \$14,142.92 wher Name: ASH-DORN LLC ontractor Name: Evermore Homes 82503-076 MODEL SITE 3142 WILLOW BUTTE CIR \$688,088.00 4/4/2025 NEW SINGLE FAMILY 103-69-626 \$18,764.14 3/20/2025 ISSUED GRANITE DELLS ESTATES PHASE 3C \$18,764.14 3/21/2025 ISSUED GRANITE DELLS ESTATES PHASE 3B \$18,192.74 3/21/2025 ISSUED GRANITE DELLS ESTATES PHASE 3B \$18,192.74 3/21/2025 ISSUED MODEL SITE \$226 DELLS RAIL TRL \$617,416.00 4/4/2025 NEW SINGLE FAMILY 103-69-429 \$18,192.74 3/21/2025 ISSUED GRANITE DELLS ESTATES PHASE 3B \$18,192.74 WHEN NAME: WOODSIDE HOMES SALES AZ LLC where NAME: WOODSIDE HOMES SALES AZ LLC batter VOODSIDE HOMES SALES AZ LLC where NAME: WOODSIDE HOMES SALES AZ LLC batter VOODSIDE HOMES SALE	4/25/2025	HVAC NEW INSTALL	106-19-076	\$221.18
Number of MECHANICAL ONLY/HVAC NEW INSTALL Permits: 3 Valuation: \$35,432.00 Fees Charged: \$668.18 Fees Paid: \$668.18 B2503-017 MODEL SITE 6129 LONESOME DR \$291,546.00 4/7/2025 NEW SINGLE FAMILY 102-05-060 \$14,142.92 3/6/2025 ISSUED \$14,142.92 3/6/2025 ISSUED \$142 WILLOW BUTTE CIR \$688,088.00 4/4/2025 NEW SINGLE FAMILY 103-69-626 \$18,764.14 3/20/2025 ISSUED GRANITE DELLS ESTATES PHASE 3C \$18,764.14 3/20/2025 ISSUED GRANITE DELLS ESTATES PHASE 3C \$18,764.14 3/20/2025 ISSUED GRANITE DELLS ESTATES PHASE 3C \$18,764.14 3/20/2025 ISSUED GRANITE DELLS ESTATES PHASE 3B \$617,416.00 4/4/2025 NEW SINGLE FAMILY 103-69-429 \$18,192.74 3/21/2025 ISSUED GRANITE DELLS ESTATES PHASE 3B \$18,192.74 3/21/2025 ISSUED GRANITE DELLS ESTATES PHASE 3B \$18,192.74 3/21/2025 <th< td=""><td>4/21/2025</td><td>ISSUED</td><td>VISTA DEL LAGO UNIT 3</td><td>\$221.18</td></th<>	4/21/2025	ISSUED	VISTA DEL LAGO UNIT 3	\$221.18
Valuation: \$35,432.00 Fees Charged: \$36,83.1 B2503-017 MODEL SITE 6129 LONESOME DR \$291,546.00 4/7/2025 NEW SINGLE FAMILY 102-05-060 \$14,142.92 3/6/2025 ISSUED \$14,142.92 3/6/2025 ISSUED \$14,142.92 winer Name: ASH-DORN LLC \$142 WILLOW BUTTE CIR \$688.088.00 4/4/2025 NEW SINGLE FAMILY 103-69-626 \$18,764.14 3/20/2025 ISSUED GRANITE DELLS ESTATES PHASE 3C \$18,764.14 3/20/2025 ISSUED GRANITE DELLS ESTATES PHASE 3B \$18,192.74 3/21/2025 ISSUED GRANITE DELLS ESTATES PHASE 3B \$18,192.74 3/21/2025 ISSUED GRANITE DELLS ESTATES PHASE 3B \$18,192.74 3/21/2025 ISSUED GRANITE DELLS ESTATES PHASE 3B \$18,192.74				
Fees Charged: \$668.18 \$668.18 B2503-017 MODEL SITE 6129 LONESOME DR \$291,546.00 4/7/2025 NEW SINGLE FAMILY 102-05-060 \$14,142.92 3/6/2025 ISSUED \$14,142.92 3/6/2025 ISSUED \$14,142.92 ontractor Name: ASH-DORN LLC ontractor Name: Evermore Homes \$142 WILLOW BUTTE CIR \$688,088.00 4/4/2025 NEW SINGLE FAMILY 103-69-626 \$18,764.14 3/20/2025 ISSUED GRANITE DELLS ESTATES PHASE 3C \$18,764.14 3/20/2025 ISSUED GRANITE DELLS ESTATES PHASE 3B \$18,192.74 3/21/2025 ISSUED GRANITE DELLS ESTATES PHASE 3B \$18,192.74 3/21/2025 ISSUED GRANITE DELLS ESTATES PHASE 3B \$18,192.74 3/21/2025 ISSUED GRANITE DELLS ESTATES PHASE 3B \$18,192.74 3/21/		Number of MECHAN	ICAL ONLY/HVAC NEW INSTALL Permits:	3
Fees Paid:\$668.18B2503-017MODEL SITE6129 LONESOME DR\$291,546.004/7/2025NEW SINGLE FAMILY102-05-060\$14,142.923/6/2025ISSUED\$14,142.923/6/2025ISSUED\$14,142.92wner Name: ASH-DORN LLC ontractor Name: Evermore Homes\$688,088.004/4/2025NEW SINGLE FAMILY103-69-626\$18,764.143/20/2025ISSUEDGRANITE DELLS ESTATES PHASE 3C\$18,764.143/20/2025ISSUEDGRANITE DELLS ESTATES PHASE 3C\$18,764.143/20/2025ISSUEDGRANITE DELLS ESTATES PHASE 3C\$18,764.143/20/2025ISSUEDGRANITE DELLS ESTATES PHASE 3C\$18,764.143/21/2025NEW SINGLE FAMILY103-69-429\$18,192.743/21/2025ISSUEDGRANITE DELLS ESTATES PHASE 3B\$18,192.743/21/2025ISSUEDGRANITE DELLS ESTATES PHASE 3B\$18,192.74MODEL SITE\$226 DELLS RAIL TRL\$617,416.004/4/2025NEW SINGLE FAMILY103-69-429\$18,192.743/21/2025ISSUEDGRANITE DELLS ESTATES PHASE 3B\$18,192.74wner Name: WOODSIDE HOMES SALES AZ LLC ontractor Name: Woodside Homes of AZ LLC\$6104 LONESOME DR\$296,494.00B2503-092MODEL SITE6104 LONESOME DR\$296,494.00			Valuation:	\$35,432.00
B2503-017MODEL SITE6129 LONESOME DR\$291,546.004/7/2025NEW SINGLE FAMILY102-05-060\$14,142.923/6/2025ISSUED\$14,142.92wner Name: ASH-DORN LLC ontractor Name: Evermore Homes\$142 WILLOW BUTTE CIR\$688,088.004/4/2025NEW SINGLE FAMILY103-69-626\$18,764.143/20/2025ISSUEDGRANITE DELLS ESTATES PHASE 3C\$18,764.143/20/2025ISSUEDGRANITE DELLS ESTATES PHASE 3C\$18,764.14B2503-077MODEL SITE5226 DELLS RAIL TRL\$617,416.004/4/2025NEW SINGLE FAMILY103-69-429\$18,192.743/21/2025ISSUEDGRANITE DELLS ESTATES PHASE 3B\$18,192.743/21/2025ISSUEDGRANITE DELLS ESTATES PHASE 3B\$18,192.743/21/2025ISSUEDGRANITE DELLS ESTATES PHASE 3B\$18,192.74wner Name: WOODSIDE HOMES SALES AZ LLC ontractor Name: WOODSIDE HOMES OF AZ LLC\$296,494.00B2503-092MODEL SITE6104 LONESOME DR\$296,494.00			Fees Charged:	\$668.18
4/7/2025NEW SINGLE FAMILY102-05-060\$14,142.923/6/2025ISSUED\$14,142.92wher Name: ASH-DORN LLC contractor Name: Evermore Homes\$142 WILLOW BUTTE CIR\$688,088.0082503-076MODEL SITE3142 WILLOW BUTTE CIR\$688,088.004/4/2025NEW SINGLE FAMILY103-69-626\$18,764.143/20/2025ISSUEDGRANITE DELLS ESTATES PHASE 3C\$18,764.143/20/2025ISSUEDGRANITE DELLS ESTATES PHASE 3C\$18,764.14MODEL SITE5226 DELLS RAIL TRL\$617,416.004/4/2025NEW SINGLE FAMILY103-69-429\$18,192.743/21/2025ISSUEDGRANITE DELLS ESTATES PHASE 3B\$18,192.743/21/2025ISSUEDGRANITE DELLS ESTATES PHASE 3B\$18,192.74MODEL SITESALES AZ LLC\$18,192.74\$103-69-429\$18,192.74MODEL SITEGRANITE DELLS ESTATES PHASE 3B\$18,192.74\$103-69-429\$18,192.74MODEL SITEMODEL SITE6104 LONESOME DR\$296,494.00			Fees Paid:	\$668.18
3/6/2025ISSUED\$14,142.92wner Name: ASH-DORN LLC bontractor Name: Evermore HomesB2503-076MODEL SITE3142 WILLOW BUTTE CIR\$688,088.004/4/2025NEW SINGLE FAMILY103-69-6263/20/2025ISSUEDGRANITE DELLS ESTATES PHASE 3C\$18,764.143/20/2025ISSUEDGRANITE DELLS ESTATES PHASE 3C\$18,764.14MODEL SITE5226 DELLS RAIL TRL\$617,416.004/4/2025NEW SINGLE FAMILY103-69-429\$18,192.743/21/2025ISSUEDGRANITE DELLS ESTATES PHASE 3B\$18,192.743/21/2025ISSUEDGRANITE DELLS ESTATES PHASE 3B\$18,192.743/21/2025ISSUEDGRANITE DELLS ESTATES PHASE 3B\$18,192.74wner Name: WOODSIDE HOMES SALES AZ LLC ontractor Name: WOODSIDE HOMES SALES AZ LLC\$104 LONESOME DR\$296,494.00	B2503-017	MODEL SITE	6129 LONESOME DR	\$291,546.00
winer Name: ASH-DORN LLC ontractor Name: Evermore Homes B2503-076 MODEL SITE 3142 WILLOW BUTTE CIR \$688,088.00 4/4/2025 NEW SINGLE FAMILY 103-69-626 \$18,764.14 3/20/2025 ISSUED GRANITE DELLS ESTATES PHASE 3C \$18,764.14 winer Name: WOODSIDE HOMES SALES AZ LLC ontractor Name: Woodside Homes of AZ LLC B2503-077 MODEL SITE 5226 DELLS RAIL TRL \$617,416.00 4/4/2025 NEW SINGLE FAMILY 103-69-429 \$18,192.74 3/21/2025 ISSUED GRANITE DELLS ESTATES PHASE 3B \$18,192.74 3/21/2025 ISSUED GRANITE DELLS ESTATES PHASE 3B \$18,192.74 B2503-092 MODEL SITE 6104 LONESOME DR \$296,494.00	4/7/2025	NEW SINGLE FAMILY	102-05-060	\$14,142.92
B2503-076MODEL SITE3142 WILLOW BUTTE CIR\$6688,088.004/4/2025NEW SINGLE FAMILY103-69-626\$18,764.143/20/2025ISSUEDGRANITE DELLS ESTATES PHASE 3C\$18,764.14wner Name: WOODSIDE HOMES SALES AZ LLC contractor Name: Woodside Homes of AZ LLC\$226 DELLS RAIL TRL\$617,416.004/4/2025NEW SINGLE FAMILY103-69-429\$18,192.743/21/2025ISSUEDGRANITE DELLS ESTATES PHASE 3B\$18,192.743/21/2025ISSUEDGRANITE DELLS ESTATES PHASE 3B\$18,192.74B2503-092MODEL SITE\$6104 LONESOME DR\$296,494.00	3/6/2025	ISSUED		\$14,142.92
4/4/2025NEW SINGLE FAMILY103-69-626\$18,764.143/20/2025ISSUEDGRANITE DELLS ESTATES PHASE 3C\$18,764.14wner Name: WOODSIDE HOMES SALES AZ LLC ontractor Name: Woodside Homes of AZ LLC\$18,764.14 B2503-077 MODEL SITE5226 DELLS RAIL TRL\$617,416.004/4/2025NEW SINGLE FAMILY103-69-429\$18,192.743/21/2025ISSUEDGRANITE DELLS ESTATES PHASE 3B\$18,192.74wner Name: WOODSIDE HOMES SALES AZ LLC ontractor Name: WOODSIDE HOMES SALES AZ LLC\$104 LONESOME DR\$296,494.00				
3/20/2025ISSUEDGRANITE DELLS ESTATES PHASE 3C\$18,764.14wner Name: WOODSIDE HOMES SALES AZ LLCB2503-077MODEL SITE5226 DELLS RAIL TRL\$617,416.004/4/2025NEW SINGLE FAMILY103-69-429\$18,192.743/21/2025ISSUEDGRANITE DELLS ESTATES PHASE 3B\$18,192.74wner Name: WOODSIDE HOMES SALES AZ LLCGRANITE DELLS ESTATES PHASE 3B\$18,192.74b12503-092MODEL SITE6104 LONESOME DR\$296,494.00	B2503-076	MODEL SITE	3142 WILLOW BUTTE CIR	\$688,088.00
wner Name: WOODSIDE HOMES SALES AZ LLCb2503-077MODEL SITE5226 DELLS RAIL TRL\$617,416.004/4/2025NEW SINGLE FAMILY103-69-429\$18,192.743/21/2025ISSUEDGRANITE DELLS ESTATES PHASE 3B\$18,192.74wner Name: WOODSIDE HOMES SALES AZ LLC ontractor Name: Woodside Homes of AZ LLCMODEL SITE6104 LONESOME DR\$296,494.00	4/4/2025	NEW SINGLE FAMILY	103-69-626	\$18,764.14
B2503-077MODEL SITE5226 DELLS RAIL TRL\$617,416.004/4/2025NEW SINGLE FAMILY103-69-429\$18,192.743/21/2025ISSUEDGRANITE DELLS ESTATES PHASE 3B\$18,192.74wner Name: WOODSIDE HOMES SALES AZ LLC contractor Name: Woodside Homes of AZ LLC6104 LONESOME DR\$296,494.00	3/20/2025	ISSUED	GRANITE DELLS ESTATES PHASE 3C	\$18,764.14
4/4/2025NEW SINGLE FAMILY103-69-429\$18,192.743/21/2025ISSUEDGRANITE DELLS ESTATES PHASE 3B\$18,192.74wner Name: WOODSIDE HOMES SALES AZ LLC ontractor Name: Woodside Homes of AZ LLC5104 LONESOME DR\$296,494.00				
3/21/2025ISSUEDGRANITE DELLS ESTATES PHASE 3B\$18,192.74wner Name: WOODSIDE HOMES SALES AZ LLC ontractor Name: Woodside Homes of AZ LLC\$296,494.00B2503-092MODEL SITE6104 LONESOME DR\$296,494.00	B2503-077	MODEL SITE	5226 DELLS RAIL TRL	\$617,416.00
wner Name: WOODSIDE HOMES SALES AZ LLC ontractor Name: Woodside Homes of AZ LLC B2503-092 MODEL SITE 6104 LONESOME DR \$296,494.00	4/4/2025	NEW SINGLE FAMILY	103-69-429	\$18,192.74
B2503-092 MODEL SITE 6104 LONESOME DR \$296,494.00	3/21/2025	ISSUED	GRANITE DELLS ESTATES PHASE 3B	\$18,192.74
4/7/2025 NEW SINGLE FAMILY 102-05-051 \$14,200.10	B2503-092	MODEL SITE	6104 LONESOME DR	\$296,494.00
	4/7/2025	NEW SINGLE FAMILY	102-05-051	\$14,200.10

CITYOF PRESCOTT



		(City	of	Pr	escott
	_	_				

Date Range Between 4/1/2025 and 4/30/2025

3/25/2025	ISSUED		\$14,200.10
wner Name: ASH-DORN ontractor Name: DH AZ			
B2503-093	MODEL SITE	1198 BRANDING IRON PASS	\$345,463.00
4/7/2025	NEW SINGLE FAMILY	102-05-115	\$14,704.54
3/25/2025	ISSUED		\$14,704.54
wner Name: DH AZ Con ontractor Name: DH AZ			
B2503-098	MODEL SITE	6147 SUMMIT TRL	\$326,308.00
4/11/2025	NEW SINGLE FAMILY	102-05-110	\$14,534.12
3/25/2025	ISSUED		\$14,534.12
wner Name: DH AZ Con ontractor Name: DH AZ			
B2503-105	MODEL SITE	6143 SUMMIT TRL	\$376,563.00
4/11/2025	NEW SINGLE FAMILY	102-05-109	\$15,577.25
3/26/2025	ISSUED		\$15,577.25
wner Name: DH AZ Con ontractor Name: DH AZ			
		5124 IRON ROCK PL	\$552,549.00
ontractor Name: DH AZ	Construction LLC	5124 IRON ROCK PL 103-04-607	\$552,549.00 \$17,667.14
ontractor Name: DH AZ B2503-108	Construction LLC MODEL SITE		
ontractor Name: DH AZ B2503-108 4/1/2025 3/26/2025 wner Name: GRANITE D	Construction LLC MODEL SITE NEW SINGLE FAMILY	103-04-607	\$17,667.14
ontractor Name: DH AZ B2503-108 4/1/2025 3/26/2025 wner Name: GRANITE D	Construction LLC MODEL SITE NEW SINGLE FAMILY ISSUED FELLS ESTATES PROPERTIES, INC	103-04-607	\$17,667.14
ontractor Name: DH AZ B2503-108 4/1/2025 3/26/2025 wner Name: GRANITE D ontractor Name: Abbott	Construction LLC MODEL SITE NEW SINGLE FAMILY ISSUED ELLS ESTATES PROPERTIES, INC Rhoton Investments LLC	103-04-607 GRANITE DELLS ESTATES PHASE 5	\$17,667.14 \$17,667.14
B2503-108 4/1/2025 3/26/2025 wner Name: GRANITE D ontractor Name: Abbott B2504-003	Construction LLC MODEL SITE NEW SINGLE FAMILY ISSUED FELLS ESTATES PROPERTIES, INC Rhoton Investments LLC MODEL SITE	103-04-607 GRANITE DELLS ESTATES PHASE 5 3126 LEANING ROCK RD	\$17,667.14 \$17,667.14 \$629,173.00
ontractor Name: DH AZ B2503-108 4/1/2025 3/26/2025 wner Name: GRANITE D ontractor Name: Abbott B2504-003 4/4/2025	Construction LLC MODEL SITE NEW SINGLE FAMILY ISSUED PELLS ESTATES PROPERTIES, INC Rhoton Investments LLC MODEL SITE NEW SINGLE FAMILY ISSUED E HOMES SALES AZ LLC	103-04-607 GRANITE DELLS ESTATES PHASE 5 3126 LEANING ROCK RD 103-69-614	\$17,667.14 \$17,667.14 \$629,173.00 \$18,267.71
ontractor Name: DH AZ B2503-108 4/1/2025 3/26/2025 wner Name: GRANITE D ontractor Name: Abbott B2504-003 4/4/2025 4/1/2025 wner Name: WOODSIDE	Construction LLC MODEL SITE NEW SINGLE FAMILY ISSUED PELLS ESTATES PROPERTIES, INC Rhoton Investments LLC MODEL SITE NEW SINGLE FAMILY ISSUED E HOMES SALES AZ LLC	103-04-607 GRANITE DELLS ESTATES PHASE 5 3126 LEANING ROCK RD 103-69-614	\$17,667.14 \$17,667.14 \$629,173.00 \$18,267.71
B2503-108 4/1/2025 3/26/2025 wner Name: GRANITE D ontractor Name: Abbott B2504-003 4/4/2025 4/1/2025 wner Name: WOODSIDE ontractor Name: Woods	Construction LLC MODEL SITE NEW SINGLE FAMILY ISSUED FELLS ESTATES PROPERTIES, INC Rhoton Investments LLC MODEL SITE NEW SINGLE FAMILY ISSUED E HOMES SALES AZ LLC side Homes of AZ LLC	103-04-607 GRANITE DELLS ESTATES PHASE 5 3126 LEANING ROCK RD 103-69-614 GRANITE DELLS ESTATES PHASE 3C	\$17,667.14 \$17,667.14 \$629,173.00 \$18,267.71 \$18,267.71
ontractor Name: DH AZ B2503-108 4/1/2025 3/26/2025 wner Name: GRANITE D ontractor Name: Abbott B2504-003 4/4/2025 4/1/2025 wner Name: WOODSIDE ontractor Name: Woods B2504-004	Construction LLC MODEL SITE NEW SINGLE FAMILY ISSUED ELLS ESTATES PROPERTIES, INC Rhoton Investments LLC MODEL SITE NEW SINGLE FAMILY ISSUED HOMES SALES AZ LLC side Homes of AZ LLC MODEL SITE	103-04-607 GRANITE DELLS ESTATES PHASE 5 3126 LEANING ROCK RD 103-69-614 GRANITE DELLS ESTATES PHASE 3C 5262 DELLS RAIL TRL	\$17,667.14 \$17,667.14 \$629,173.00 \$18,267.71 \$18,267.71 \$18,267.71
Additional and a second state of the second st	Construction LLC MODEL SITE NEW SINGLE FAMILY ISSUED FELLS ESTATES PROPERTIES, INC Rhoton Investments LLC MODEL SITE NEW SINGLE FAMILY ISSUED HOMES SALES AZ LLC MODEL SITE NEW SINGLE FAMILY ISSUED E HOMES SALES AZ LLC	103-04-607 GRANITE DELLS ESTATES PHASE 5 3126 LEANING ROCK RD 103-69-614 GRANITE DELLS ESTATES PHASE 3C 5262 DELLS RAIL TRL 103-69-406	\$17,667.14 \$17,667.14 \$629,173.00 \$18,267.71 \$18,267.71 \$18,267.71 \$549,267.00 \$17,540.52
ontractor Name: DH AZ B2503-108 4/1/2025 3/26/2025 wner Name: GRANITE D ontractor Name: Abbott B2504-003 4/4/2025 4/1/2025 wner Name: WOODSIDE 000000000000000000000000000000000000	Construction LLC MODEL SITE NEW SINGLE FAMILY ISSUED FELLS ESTATES PROPERTIES, INC Rhoton Investments LLC MODEL SITE NEW SINGLE FAMILY ISSUED HOMES SALES AZ LLC MODEL SITE NEW SINGLE FAMILY ISSUED E HOMES SALES AZ LLC	103-04-607 GRANITE DELLS ESTATES PHASE 5 3126 LEANING ROCK RD 103-69-614 GRANITE DELLS ESTATES PHASE 3C 5262 DELLS RAIL TRL 103-69-406	\$17,667.14 \$17,667.14 \$629,173.00 \$18,267.71 \$18,267.71 \$18,267.71 \$549,267.00 \$17,540.52
B2503-108 4/1/2025 3/26/2025 wner Name: GRANITE D ontractor Name: Abbott B2504-003 4/4/2025 4/1/2025 wner Name: WOODSIDE ontractor Name: Woods B2504-004 4/4/2025 4/1/2025 wner Name: WOODSIDE ontractor Name: WOODSIDE	Construction LLC MODEL SITE NEW SINGLE FAMILY ISSUED FELLS ESTATES PROPERTIES, INC Rhoton Investments LLC MODEL SITE NEW SINGLE FAMILY ISSUED HOMES SALES AZ LLC Side Homes of AZ LLC E HOMES SALES AZ LLC SIGE HOMES SALES AZ LLC SIGE HOMES SALES AZ LLC	103-04-607 GRANITE DELLS ESTATES PHASE 5 3126 LEANING ROCK RD 103-69-614 GRANITE DELLS ESTATES PHASE 3C 5262 DELLS RAIL TRL 103-69-406 GRANITE DELLS ESTATES PHASE 3B	\$17,667.14 \$17,667.14 \$629,173.00 \$18,267.71 \$18,267.71 \$18,267.71 \$18,267.70 \$549,267.00 \$17,540.52 \$17,540.52

CITY OF PRESCOTT

City of Prescott

Date Range Between 4/1/2025 and 4/30/2025

Owner Name: WOODSIDE HOMES SALES AZ LLC Contractor Name: Woodside Homes of AZ LLC

CITY OF PRESCOTT

B2504-027	MODEL SITE	5233 MEANDERING TRL	\$460,039.00
4/22/2025	NEW SINGLE FAMILY	103-69-342	\$16,401.32
4/9/2025	ISSUED	GRANITE DELLS ESTATES PHASE 3A	\$16,401.32
Dwner Name: WOODSII Contractor Name: Wood	DE HOMES SALES AZ LLC dside Homes of AZ LLC		
B2504-028	MODEL SITE	5218 MEANDERING TRL	\$468,295.00
4/17/2025	NEW SINGLE FAMILY	103-69-353	\$16,455.36
4/9/2025	ISSUED	GRANITE DELLS ESTATES PHASE 3A	\$16,455.36
Owner Name: WOODSII Contractor Name: Wood	DE HOMES SALES AZ LLC dside Homes of AZ LLC		
B2504-076	MODEL SITE	3329 IRON KING CIR	\$530,750.00
4/30/2025	NEW SINGLE FAMILY	103-69-306	\$17,141.51
4/23/2025	ISSUED	GRANITE DELLS ESTATES PHASE 3A	\$17,141.51
Owner Name: WOODSII Contractor Name: Wood	DE HOMES SALES AZ LLC dside Homes of AZ LLC		
	Number of MOD	DEL SITE/NEW SINGLE FAMILY Permits:	14
		Valuation:	\$6,665,149.00
		Fees Charged:	\$230,977.52
		Fees Paid:	\$230,977.52
B2204-002	MULTIFAMILY	609 BAGBY DR BLDG A	\$3,189,381.00
4/29/2025	NEW FOUR OR MORE UNITS	113-03-076A	\$87,849.14
3/31/2022	ISSUED		\$87,849.14
Owner Name: MONTEZ Contractor Name: Foun	UMA HEIGHTS INVESTORS LLC ders Building Group		
B2204-037	MULTIFAMILY	609 BAGBY DR BLDG B	\$2,955,015.00
4/29/2025	NEW FOUR OR MORE UNITS	113-03-076A	\$85,493.96
4/7/2022	ISSUED		\$85,493.96
Owner Name: MONTEZ Contractor Name: Foun	UMA HEIGHTS INVESTORS LLC ders Building Group		
B2204-038	MULTIFAMILY	609 BAGBY DR BLDG C	\$4,173,432.00
4/29/2025	NEW FOUR OR MORE UNITS	113-03-076A	\$97,738.01
4/7/2022	ISSUED		\$97,738.01
	UMA HEIGHTS INVESTORS LLC ders Building Group		

CITY OF PRESCOTT Everybody's Hometown

City of Prescott Date Range Between 4/1/2025 and 4/30/2025

B2204-039	MULTIFAMILY	609 BAGBY DR BLDG D	\$5,791,257.00
4/29/2025	NEW FOUR OR MORE UNITS	113-03-076A	\$113,995.80
4/7/2022	ISSUED		\$113,995.80
Owner Name: MONTEZ	UMA HEIGHTS INVESTORS LLC ders Building Group		
B2204-040	MULTIFAMILY	609 BAGBY DR BLDG E	\$5,661,990.00
4/29/2025	NEW FOUR OR MORE UNITS	113-03-076A	\$109,798.14
4/7/2022	ISSUED		\$109,798.14
Owner Name: MONTEZ	UMA HEIGHTS INVESTORS LLC ders Building Group		
B2204-041	MULTIFAMILY	609 BAGBY DR BLDG F	\$3,991,377.00
4/29/2025	NEW FOUR OR MORE UNITS	113-03-076A	\$93,865.13
4/7/2022	ISSUED		\$93,865.13
Owner Name: MONTEZ	UMA HEIGHTS INVESTORS LLC		

Contractor Name: Founders Building Group

	Number of MULTIFAMILY/NE	W FOUR OR MORE UNITS Permits:	6
		Valuation:	\$25,762,452.00
		Fees Charged:	\$588,740.18
		Fees Paid:	\$588,740.18
B2503-069	PLUMBING ONLY	711 DAMERON DR	\$1,000.00
4/21/2025	GAS YARD LINE REPAIR OR REPLACE	113-05-131	\$237.00
3/19/2025	ISSUED	DAMERON TRACT	\$237.00
Owner Name: STEARNS Contractor Name: SHAY	CHRISTINE L SHAPIRO, POA FOR Stearns Christine L		
B2503-097	PLUMBING ONLY	923 FAIR ST UNIT 36	\$850.00
4/8/2025	GAS YARD LINE REPAIR OR REPLACE	113-07-032E	\$179.00
3/25/2025	ISSUED	OSBURN	\$179.00
Owner Name: AZ PARK Contractor Name: Tony	PARTNERS LLC McCarty DBA Phoenix Electric & HVAC	Services	
B2503-099	PLUMBING ONLY	923 FAIR ST UNIT 37	\$850.00
4/9/2025	GAS YARD LINE REPAIR OR	113-07-032E	\$172.00
	REPLACE		
3/25/2025	ISSUED	OSBURN	\$172.00
3/25/2025 Owner Name: AZ PARK	ISSUED		\$172.00



ХІТҮоғ PRES Eserybody's Hom	Ci	ty of Prescott ween 4/1/2025 and 4/30/2025	
4/9/2025	GAS YARD LINE REPAIR OR REPLACE	113-07-032E	\$172.00
3/25/2025	ISSUED	OSBURN	\$172.00
Owner Name: AZ PARK Contractor Name: Tony	PARTNERS LLC v McCarty DBA Phoenix Electric & HVA	AC Services	
B2503-111	PLUMBING ONLY	627 E MOELLER ST	\$2,200.00
4/3/2025	GAS YARD LINE REPAIR OR REPLACE	114-02-047	\$179.00
3/26/2025	FINALED	MOELLER ADDITION	\$179.00
Owner Name: HALFWIT Contractor Name: Goet	HOLDINGS LLC tl's High Desert Mechanical Inc		
B2504-038	PLUMBING ONLY	650 W ROSSER ST	\$1,000.00
4/16/2025	GAS YARD LINE REPAIR OR REPLACE	116-13-001	\$172.00
4/10/2025	ISSUED	LEVEL ACRES	\$172.00
Owner Name: PALMER Contractor Name: N J B			
B2504-061	PLUMBING ONLY	3348 E SUNDANCE CIR	\$1,000.00
4/23/2025	GAS YARD LINE REPAIR OR REPLACE	103-44-092	\$172.00
4/17/2025	ISSUED	RANCH AT PRESCOTT UNIT 3	\$172.00
Owner Name: LEWKO S Contractor Name: Yava			
B2504-084	PLUMBING ONLY	627 E MOELLER ST	\$5,000.00
4/28/2025	GAS YARD LINE REPAIR OR REPLACE	114-02-047	\$172.00
4/23/2025	ISSUED	MOELLER ADDITION	\$172.00
Owner Name: HALFWIT Contractor Name: Burg			
B2504-087	PLUMBING ONLY	101 N MOUNT VERNON AVE	\$1,000.00
4/30/2025	GAS YARD LINE REPAIR OR REPLACE	114-05-111	\$172.00
4/24/2025	ISSUED	EAST PRESCOTT ADD	\$172.00
Owner Name: Schriebe Contractor Name: Shelt	r Cynthia Gardner Irrevoc Tr con & Associates LLC		
Ν	lumber of PLUMBING ONLY/GAS YA	RD LINE REPAIR OR REPLACE Permits:	9
		Valuation:	\$13,750.00
		Fees Charged:	\$1,627.00



City of Prescott

CITYOF PRESCOTT Everybody's Hometown

Date Range Between 4/1/2025 and 4/30/2025

B2502-132	PLUMBING ONLY	1516 NORTHSIDE DR	\$7,900.00
4/30/2025	WATER HEATER CHANGE OF FUEL TYPE	116-17-264A	\$172.00
2/13/2025	ISSUED		\$172.00

Owner Name: Christine & Joseph Sirochman, Brianna Grant Contractor Name: OWNER BUILDER

Numbe	er of PLUMBING ONLY/WATER	HEATER CHANGE OF FUEL TYPE Permits:	1
		Valuation:	\$7,900.00
		Fees Charged:	\$172.00
		Fees Paid:	\$172.00
B2503-112	REROOF	1998 PRESCOTT LAKES PKWY BLDG 6	\$24,416.00
4/10/2025	MULTIFAMILY	106-18-067B	\$251.78
3/27/2025	ISSUED		\$251.78
Owner Name: NNC LEGAC Contractor Name: Gormar			
B2503-117	REROOF	1998 PRESCOTT LAKES PKWY	\$24,416.00
4/10/2025	MULTIFAMILY	106-18-067B	\$251.78
3/28/2025	ISSUED		\$251.78
Owner Name: NNC LEGAC Contractor Name: Gormar			
B2503-118	REROOF	1998 PRESCOTT LAKES PKWY	\$24,416.00
4/10/2025	MULTIFAMILY	106-18-067B	\$251.78
3/28/2025	ISSUED		\$251.78
Owner Name: NNC LEGAC Contractor Name: Gormar			
B2503-119	REROOF	1998 PRESCOTT LAKES PKWY	\$24,416.00
4/10/2025	MULTIFAMILY	106-18-067B	\$251.78
3/28/2025	ISSUED		\$251.78
Owner Name: NNC LEGAC Contractor Name: Gormar			
	Nun	nber of REROOF/MULTIFAMILY Permits:	4
		Valuation:	\$97,664.00
		Fees Charged:	\$1,007.12
		Fees Paid:	\$1,007.12
FTP2504-001	RESIDENTIAL FAST TRACK	1931 PINE TREE DR	\$4,285.00

Permits Issued with Fees and Value

City of Prescott Date Range Between 4/1/2025 and 4/30/2025

	Date Range Betv	veen 4/1/2023 and 4/30/2023	
4/8/2025	ELECTRICAL PANEL REPLACEMENT UP TO 200 AMP	108-26-081	\$130.00
4/2/2025	ISSUED	TIMBER RIDGE UNIT 1	\$130.00
wner Name: PAREGIE ontractor Name: Two	N JULIE ANN & JASON LANCE RS Phase Electric Inc		
FTP2504-007	RESIDENTIAL FAST TRACK PERMIT	2309 COUNTRY PARK DR	\$9,299.00
4/9/2025	ELECTRICAL PANEL REPLACEMENT UP TO 200 AMP	116-01-053	\$130.00
4/4/2025	ISSUED	COUNTRY PARK ESTATES PLAT A	\$130.00
Owner Name: EMMON Contractor Name: Allie			
FTP2504-016	RESIDENTIAL FAST TRACK PERMIT	415 SHALIMAR DR	\$7,999.00
4/15/2025	ELECTRICAL PANEL REPLACEMENT UP TO 200 AMP	108-04-043H	\$130.00
4/14/2025	ISSUED	WESTWOOD PARK	\$130.00
Owner Name: KINNEAF Contractor Name: Allie			
FTP2504-018	RESIDENTIAL FAST TRACK PERMIT	311 UNION ST UNIT A	\$3,500.00
4/16/2025	ELECTRICAL PANEL REPLACEMENT UP TO 200 AMP	109-01-044	\$323.00
4/16/2025	FINALED	PRESCOTT ORIGINAL TOWNSITE	\$323.00
Owner Name: NOBHILL Contractor Name: S and			
FTP2504-019	RESIDENTIAL FAST TRACK PERMIT	1734 BROKEN ARROW DR	\$3,500.00
4/23/2025	ELECTRICAL PANEL REPLACEMENT UP TO 200 AMP	108-21-127	\$130.00
4/17/2025	ISSUED	VILLAGE UNIT 2 AMENDED	\$130.00
Owner Name: ELANDER Contractor Name: Prec	R LINDA SUSAN & ision Electrical Service LLC		
FTP2504-021	RESIDENTIAL FAST TRACK PERMIT	917 JOSEPH ST	\$3,500.00
4/21/2025	ELECTRICAL PANEL REPLACEMENT UP TO 200 AMP	107-14-065	\$130.00
	REPLACEIVIEINT OP TO 200 AIVIP		
4/18/2025	ISSUED	MILE HIGH PROPERTIES 3	\$130.00
	ISSUED STEVEN LAWRENCE & BRENDA ALESHI		\$130.00

CITY of PRESCOTT Everybody's Hometown



City of Prescott Date Range Between 4/1/2025 and 4/30/2025

00	8		
4/30/2025	ELECTRICAL PANEL REPLACEMENT UP TO 200 AMP	109-08-068A	\$130.00
4/25/2025	ISSUED	SUNNYSLOPE ADDITION	\$130.00
Owner Name: DIAS SAM Contractor Name: AAA F			
Number of RESIDENTIA	L FAST TRACK PERMIT/ELECTRICAL P	ANEL REPLACEMENT UP TO 200 AMP Permits:	7
		Valuation:	\$35,583.00
		Fees Charged:	\$1,103.00
		Fees Paid:	\$1,103.00
FTP2503-027	RESIDENTIAL FAST TRACK PERMIT	58 N SILVERBOW CIR	\$31,211.00
4/3/2025	HVAC LIKE FOR LIKE	103-44-111	\$130.00
3/26/2025	ISSUED	RANCH AT PRESCOTT UNIT 3	\$130.00
Owner Name [,] PARKFR R	USSELL LUVING TRUST		

Owner Name: PARKER RUSSELL J LIVING TRUST Contractor Name: Fiscor Plumbing and Air

CITY OF PRESCOTT

Everybody's Hometown

FTP2503-029	RESIDENTIAL FAST TRACK PERMIT	379 NORTHVIEW DR	\$11,180.00
4/2/2025	HVAC LIKE FOR LIKE	116-28-074	\$130.00
3/27/2025	ISSUED	PRESCOTT VIEW NORTH	\$130.00
Owner Name: COREY DE Contractor Name: Comfo	BRA LYNN ort Pro Heating and Cooling Inc		
FTP2503-030	RESIDENTIAL FAST TRACK PERMIT	1436 ST CHARLES AVE	\$30,299.80
4/3/2025	HVAC LIKE FOR LIKE	105-09-370	\$130.00
3/31/2025	ISSUED	CLIFF ROSE UNIT 4 PHASE B	\$130.00
Owner Name: FERO LIVII Contractor Name: Fiscor			

FTP2504-003	RESIDENTIAL FAST TRACK PERMIT	7 WALKING DIAMOND DR	\$29,971.00
4/8/2025	HVAC LIKE FOR LIKE	102-07-027	\$130.00
4/3/2025	ISSUED	ANTELOPE HILLS AMENDED	\$130.00
Owner Name: MCNALLY Contractor Name: Fiscor			
FTP2504-006	RESIDENTIAL FAST TRACK PERMIT	942 ESTRELLA CT	\$16,000.00
FTP2504-006 4/17/2025		942 ESTRELLA CT 116-02-067	\$16,000.00 \$130.00
	PERMIT		

SUPERION

Permits I	ssued	with	Fees	and	Value	S
-----------	-------	------	------	-----	-------	---

Everybody's Home	etann.	ity of Prescott tween 4/1/2025 and 4/30/2025	
FTP2504-011	RESIDENTIAL FAST TRACK PERMIT	2939 HORIZON HILLS DR	\$15,000.00
4/14/2025	HVAC LIKE FOR LIKE	106-21-104	\$130.00
4/10/2025	ISSUED	HORIZON HILLS UNIT 2	\$130.00
wner Name: ALVARAD ontractor Name: Fiscor	O SALVADOR III & BONNIE JT (BD) Plumbing and Air		
FTP2504-014	RESIDENTIAL FAST TRACK PERMIT	1097 TIMBER POINT CIR	\$21,300.00
4/15/2025	HVAC LIKE FOR LIKE	108-27-056G	\$130.00
4/14/2025	ISSUED	TIMBER RIDGE UNIT 2	\$130.00
	GENE L & PATRICIA L TRUST I's High Desert Mechanical Inc		
FTP2504-015	RESIDENTIAL FAST TRACK PERMIT	5711 SNAPDRAGON LN	\$22,135.89
4/16/2025	HVAC LIKE FOR LIKE	106-02-176	\$130.00
4/14/2025	ISSUED	PINON OAKS UNIT 3 PHASE 1	\$130.00
wner Name: ADLER ST ontractor Name: Fiscor			
FTP2504-020	RESIDENTIAL FAST TRACK PERMIT	3075 WINDSOR DR	\$8,488.20
		106-39-056	\$130.00
4/21/2025	HVAC LIKE FOR LIKE		·
4/21/2025 4/18/2025	HVAC LIKE FOR LIKE ISSUED	CRESTVIEW ESTATES UNIT 1	\$130.00
4/18/2025 Owner Name: ALLEN DE	ISSUED BRA K TRUST		
	ISSUED BRA K TRUST		
4/18/2025 Owner Name: ALLEN DE ontractor Name: Fiscor	ISSUED BRA K TRUST • Plumbing and Air RESIDENTIAL FAST TRACK	CRESTVIEW ESTATES UNIT 1	\$130.00
4/18/2025 wner Name: ALLEN DE ontractor Name: Fiscor FTP2504-023	ISSUED BRA K TRUST Plumbing and Air RESIDENTIAL FAST TRACK PERMIT	CRESTVIEW ESTATES UNIT 1 1575 VALLEY RANCH CIR	\$130.00 \$9,721.00
4/18/2025 wner Name: ALLEN DE ontractor Name: Fiscor FTP2504-023 4/28/2025 4/19/2025 wner Name: MEEHAN	ISSUED BRA K TRUST Plumbing and Air RESIDENTIAL FAST TRACK PERMIT HVAC LIKE FOR LIKE	CRESTVIEW ESTATES UNIT 1 1575 VALLEY RANCH CIR 107-12-114 HIDDEN VALLEY RANCH PHASE 2 OC LIV TRUST	\$130.00 \$9,721.00 \$130.00
4/18/2025 Owner Name: ALLEN DE ontractor Name: Fiscor FTP2504-023 4/28/2025 4/19/2025 Owner Name: MEEHAN	ISSUED BRA K TRUST Plumbing and Air RESIDENTIAL FAST TRACK PERMIT HVAC LIKE FOR LIKE ISSUED MICHAEL & CHRISTINA FAMILY REV	CRESTVIEW ESTATES UNIT 1 1575 VALLEY RANCH CIR 107-12-114 HIDDEN VALLEY RANCH PHASE 2 OC LIV TRUST	\$130.00 \$9,721.00 \$130.00
4/18/2025 wner Name: ALLEN DE ontractor Name: Fiscor FTP2504-023 4/28/2025 4/19/2025 wner Name: MEEHAN ontractor Name: Enviro	ISSUED BRA K TRUST Plumbing and Air RESIDENTIAL FAST TRACK PERMIT HVAC LIKE FOR LIKE ISSUED MICHAEL & CHRISTINA FAMILY REV onment Relief Heating & Cooling LLC	CRESTVIEW ESTATES UNIT 1 1575 VALLEY RANCH CIR 107-12-114 HIDDEN VALLEY RANCH PHASE 2 OC LIV TRUST	\$130.00 \$9,721.00 \$130.00 \$130.00
4/18/2025 wner Name: ALLEN DE ontractor Name: Fiscor FTP2504-023 4/28/2025 4/19/2025 wner Name: MEEHAN ontractor Name: Enviro FTP2504-040	ISSUED BRA K TRUST Plumbing and Air RESIDENTIAL FAST TRACK PERMIT HVAC LIKE FOR LIKE ISSUED MICHAEL & CHRISTINA FAMILY REV onment Relief Heating & Cooling LLC RESIDENTIAL FAST TRACK PERMIT	CRESTVIEW ESTATES UNIT 1 1575 VALLEY RANCH CIR 107-12-114 HIDDEN VALLEY RANCH PHASE 2 OC LIV TRUST 5957 SYMPHONY DR	\$130.00 \$9,721.00 \$130.00 \$130.00 \$45,000.00
4/18/2025 Dwner Name: ALLEN DE Contractor Name: Fiscor FTP2504-023 4/28/2025 4/19/2025 Dwner Name: MEEHAN Contractor Name: Enviro FTP2504-040 4/30/2025	ISSUED BRA K TRUST Plumbing and Air RESIDENTIAL FAST TRACK PERMIT HVAC LIKE FOR LIKE ISSUED MICHAEL & CHRISTINA FAMILY REV onment Relief Heating & Cooling LLC RESIDENTIAL FAST TRACK PERMIT HVAC LIKE FOR LIKE ISSUED AMILY TRUST	CRESTVIEW ESTATES UNIT 1 1575 VALLEY RANCH CIR 107-12-114 HIDDEN VALLEY RANCH PHASE 2 OC LIV TRUST 5957 SYMPHONY DR 106-03-213	\$130.00 \$9,721.00 \$130.00 \$130.00 \$45,000.00 \$130.00
4/18/2025 Dwner Name: ALLEN DE Contractor Name: Fiscor FTP2504-023 4/28/2025 4/19/2025 Dwner Name: MEEHAN Contractor Name: Enviro FTP2504-040 4/30/2025 4/28/2025 Dwner Name: CULVER F. Contractor Name: Fiscor	ISSUED BRA K TRUST Plumbing and Air RESIDENTIAL FAST TRACK PERMIT HVAC LIKE FOR LIKE ISSUED MICHAEL & CHRISTINA FAMILY REV onment Relief Heating & Cooling LLC RESIDENTIAL FAST TRACK PERMIT HVAC LIKE FOR LIKE ISSUED AMILY TRUST Plumbing and Air	CRESTVIEW ESTATES UNIT 1 1575 VALLEY RANCH CIR 107-12-114 HIDDEN VALLEY RANCH PHASE 2 OC LIV TRUST 5957 SYMPHONY DR 106-03-213	\$130.00 \$9,721.00 \$130.00 \$130.00 \$45,000.00 \$130.00
4/18/2025 Dwner Name: ALLEN DE Contractor Name: Fiscor FTP2504-023 4/28/2025 4/19/2025 Dwner Name: MEEHAN Contractor Name: Enviro FTP2504-040 4/30/2025 4/28/2025 Dwner Name: CULVER F. Contractor Name: Fiscor	ISSUED BRA K TRUST Plumbing and Air RESIDENTIAL FAST TRACK PERMIT HVAC LIKE FOR LIKE ISSUED MICHAEL & CHRISTINA FAMILY REV onment Relief Heating & Cooling LLC RESIDENTIAL FAST TRACK PERMIT HVAC LIKE FOR LIKE ISSUED AMILY TRUST Plumbing and Air	CRESTVIEW ESTATES UNIT 1 1575 VALLEY RANCH CIR 107-12-114 HIDDEN VALLEY RANCH PHASE 2 OC LIV TRUST 5957 SYMPHONY DR 106-03-213 PINON OAKS UNIT 4 PHASE 3	\$130.00 \$9,721.00 \$130.00 \$130.00 \$45,000.00 \$130.00 \$130.00



City of Prescott Date Range Between 4/1/2025 and 4/30/2025

		Fees Paid:	\$1,430.00
FTP2504-005	RESIDENTIAL FAST TRACK PERMIT	346 BREEZY RD	\$3,660.00
4/8/2025	WATER HEATER LIKE FOR LIKE	105-03-498	\$130.00
4/3/2025	FINALED	CLOUDSTONE UNIT 1	\$130.00
Owner Name: GASSER D Contractor Name: Gold			
FTP2504-012	RESIDENTIAL FAST TRACK PERMIT	725 MINGUS AVE	\$1,925.00
4/15/2025	WATER HEATER LIKE FOR LIKE	116-16-016	\$130.00
4/11/2025	ISSUED	VERDE VISTA	\$130.00
Owner Name: RODGERS Contractor Name: Delta	MICHAEL A & LILACH RS Mechanical Inc		
FTP2504-028	RESIDENTIAL FAST TRACK PERMIT	3075 WINDSOR DR	\$3,000.00
4/24/2025	WATER HEATER LIKE FOR LIKE	106-39-056	\$130.00
4/22/2025	ISSUED	CRESTVIEW ESTATES UNIT 1	\$130.00
Owner Name: ALLEN DE			
Contractor Name: Fisco			
	RESIDENTIAL FAST TRACK PERMIT/WA		3
		Valuation:	\$8,585.00
		Valuation: Fees Charged:	\$8,585.00 \$390.00
Number of F	RESIDENTIAL FAST TRACK PERMIT/WA	Valuation: Fees Charged: Fees Paid:	\$8,585.00 \$390.00 \$390.00
		Valuation: Fees Charged:	\$8,585.00 \$390.00
Number of F	RESIDENTIAL FAST TRACK PERMIT/WA	Valuation: Fees Charged: Fees Paid:	\$8,585.00 \$390.00 \$390.00
Number of F FTP2503-011	RESIDENTIAL FAST TRACK PERMIT/WA RESIDENTIAL FAST TRACK PERMIT WINDOW AND DOOR SAME	Valuation: Fees Charged: Fees Paid: 2226 DESERT WILLOW DR	\$8,585.00 \$390.00 \$390.00 \$5,819.00
Number of F FTP2503-011 4/28/2025 3/12/2025 Owner Name: DAVISON	RESIDENTIAL FAST TRACK PERMIT/WA RESIDENTIAL FAST TRACK PERMIT WINDOW AND DOOR SAME SIZE REPLACMENT ISSUED	Valuation: Fees Charged: Fees Paid: 2226 DESERT WILLOW DR 116-07-108 SANTA FE VILLAGE	\$8,585.00 \$390.00 \$390.00 \$5,819.00 \$130.00
Number of F FTP2503-011 4/28/2025 3/12/2025 Owner Name: DAVISON	RESIDENTIAL FAST TRACK PERMIT/WA RESIDENTIAL FAST TRACK PERMIT WINDOW AND DOOR SAME SIZE REPLACMENT ISSUED VICKIE J (BD)	Valuation: Fees Charged: Fees Paid: 2226 DESERT WILLOW DR 116-07-108 SANTA FE VILLAGE	\$8,585.00 \$390.00 \$390.00 \$5,819.00 \$130.00
Number of F FTP2503-011 4/28/2025 3/12/2025 Owner Name: DAVISON Contractor Name: South	RESIDENTIAL FAST TRACK PERMIT/WA RESIDENTIAL FAST TRACK PERMIT WINDOW AND DOOR SAME SIZE REPLACMENT ISSUED VICKIE J (BD) west Windows and doors LLC (DBA : F RESIDENTIAL FAST TRACK	Valuation: Fees Charged: Fees Paid: 2226 DESERT WILLOW DR 116-07-108 SANTA FE VILLAGE	\$8,585.00 \$390.00 \$390.00 \$5,819.00 \$130.00 \$130.00
Number of F FTP2503-011 4/28/2025 3/12/2025 Owner Name: DAVISON Contractor Name: South FTP2503-028	RESIDENTIAL FAST TRACK PERMIT/WA RESIDENTIAL FAST TRACK PERMIT WINDOW AND DOOR SAME SIZE REPLACMENT ISSUED VICKIE J (BD) west Windows and doors LLC (DBA : F RESIDENTIAL FAST TRACK PERMIT WINDOW AND DOOR SAME	Valuation: Fees Charged: Fees Paid: 2226 DESERT WILLOW DR 116-07-108 SANTA FE VILLAGE SANTA FE VILLAGE Renewal by Andersen) 605 W DELANO AVE	\$8,585.00 \$390.00 \$390.00 \$5,819.00 \$130.00 \$130.00 \$130.00
Number of F FTP2503-011 4/28/2025 3/12/2025 Owner Name: DAVISON Contractor Name: South FTP2503-028 4/4/2025 3/27/2025 Owner Name: DE LA CRI	RESIDENTIAL FAST TRACK PERMIT/WA RESIDENTIAL FAST TRACK PERMIT WINDOW AND DOOR SAME SIZE REPLACMENT ISSUED VICKIE J (BD) Inwest Windows and doors LLC (DBA : F RESIDENTIAL FAST TRACK PERMIT WINDOW AND DOOR SAME SIZE REPLACMENT	Valuation: Fees Charged: Fees Paid: 2226 DESERT WILLOW DR 116-07-108 SANTA FE VILLAGE SANTA FE VILLAGE Cenewal by Andersen) 605 W DELANO AVE 116-13-012 LEVEL ACRES	\$8,585.00 \$390.00 \$390.00 \$5,819.00 \$130.00 \$130.00 \$130.00 \$13,984.00 \$130.00

CITY OF PRESCOTT



Everybody's Hom	ot a lin u	City of Prescott tween 4/1/2025 and 4/30/2025	
4/8/2025	WINDOW AND DOOR SAME SIZE REPLACMENT	108-15-044F	\$130.00
4/3/2025 Dwner Name: MOORE G	ISSUED	COUNTRY CLUB PARK UNIT 4 REPLAT LOT 1	\$130.00
Contractor Name: Instal	l Partners, LLC		
FTP2504-004	RESIDENTIAL FAST TRACK PERMIT	831 PATRICK LN	\$2,495.63
4/8/2025	WINDOW AND DOOR SAME SIZE REPLACMENT	109-06-129F	\$130.00
4/3/2025	ISSUED	HERITAGE HILL REPLAT LOTS 16 AND 17	\$130.00
Dwner Name: LEACH GA Contractor Name: Instal	ARY A & SUSAN DAIGLE JT I Partners, LLC		
FTP2504-008	RESIDENTIAL FAST TRACK PERMIT	1300 HAISLEY RD	\$6,215.00
4/14/2025	WINDOW AND DOOR SAME SIZE REPLACMENT	107-17-119	\$130.00
4/7/2025	ISSUED	HAISLEY HOMESTEAD UNIT 5	\$130.00
4/7/2025 Dwner Name: BOX BRIA Contractor Name: Jeffre	N K & TRISTA A RS	HAISLEY HOMESTEAD UNIT 5	\$130.00
Owner Name: BOX BRIA	N K & TRISTA A RS	HAISLEY HOMESTEAD UNIT 5	\$130.00 \$21,677.00
Owner Name: BOX BRIA Contractor Name: Jeffre	N K & TRISTA A RS y J Sudol Windows LLC RESIDENTIAL FAST TRACK		
Owner Name: BOX BRIA Contractor Name: Jeffre FTP2504-010	N K & TRISTA A RS by J Sudol Windows LLC RESIDENTIAL FAST TRACK PERMIT WINDOW AND DOOR SAME	1018 SCOTT DR	\$21,677.00
Owner Name: BOX BRIA Contractor Name: Jeffre FTP2504-010 4/15/2025 4/8/2025 Owner Name: JOY ASHL	N K & TRISTA A RS by J Sudol Windows LLC RESIDENTIAL FAST TRACK PERMIT WINDOW AND DOOR SAME SIZE REPLACMENT ISSUED	1018 SCOTT DR 116-20-088 HIAWATHA MEADOWS 1 AMENDED #2	\$21,677.00 \$130.00
Owner Name: BOX BRIA Contractor Name: Jeffre FTP2504-010 4/15/2025 4/8/2025 Owner Name: JOY ASHL	N K & TRISTA A RS by J Sudol Windows LLC RESIDENTIAL FAST TRACK PERMIT WINDOW AND DOOR SAME SIZE REPLACMENT ISSUED	1018 SCOTT DR 116-20-088 HIAWATHA MEADOWS 1 AMENDED #2	\$21,677.00 \$130.00
Owner Name: BOX BRIA Contractor Name: Jeffre FTP2504-010 4/15/2025 4/8/2025 Owner Name: JOY ASHL Contractor Name: South	N K & TRISTA A RS by J Sudol Windows LLC RESIDENTIAL FAST TRACK PERMIT WINDOW AND DOOR SAME SIZE REPLACMENT ISSUED EY twest Windows and doors LLC (DBA RESIDENTIAL FAST TRACK	1018 SCOTT DR 116-20-088 HIAWATHA MEADOWS 1 AMENDED #2	\$21,677.00 \$130.00 \$130.00
Owner Name: BOX BRIA Contractor Name: Jeffre FTP2504-010 4/15/2025 4/8/2025 Owner Name: JOY ASHL Contractor Name: South	AN K & TRISTA A RS By J Sudol Windows LLC RESIDENTIAL FAST TRACK PERMIT WINDOW AND DOOR SAME SIZE REPLACMENT ISSUED EY RESIDENTIAL FAST TRACK PERMIT WINDOW AND DOOR SAME	1018 SCOTT DR 116-20-088 HIAWATHA MEADOWS 1 AMENDED #2 A: Renewal by Andersen) 1632 ST ANDREWS WAY	\$21,677.00 \$130.00 \$130.00 \$3,667.63
Dwner Name: BOX BRIA Contractor Name: Jeffre FTP2504-010 4/15/2025 4/8/2025 Dwner Name: JOY ASHL Contractor Name: South FTP2504-022 4/22/2025 4/18/2025 Dwner Name: MCADAM	AN K & TRISTA A RS BY J Sudol Windows LLC RESIDENTIAL FAST TRACK PERMIT WINDOW AND DOOR SAME SIZE REPLACMENT ISSUED EY NWEST WINDOWS and doors LLC (DBA RESIDENTIAL FAST TRACK PERMIT WINDOW AND DOOR SAME SIZE REPLACMENT ISSUED 1 STUART LIVING TRUST	1018 SCOTT DR 116-20-088 HIAWATHA MEADOWS 1 AMENDED #2 A: Renewal by Andersen) 1632 ST ANDREWS WAY 106-48-009	\$21,677.00 \$130.00 \$130.00 \$3,667.63 \$130.00
Dwner Name: BOX BRIA Contractor Name: Jeffre FTP2504-010 4/15/2025 4/8/2025 Dwner Name: JOY ASHL Contractor Name: South FTP2504-022 4/22/2025 4/18/2025	AN K & TRISTA A RS BY J Sudol Windows LLC RESIDENTIAL FAST TRACK PERMIT WINDOW AND DOOR SAME SIZE REPLACMENT ISSUED EY NWEST WINDOWS and doors LLC (DBA RESIDENTIAL FAST TRACK PERMIT WINDOW AND DOOR SAME SIZE REPLACMENT ISSUED 1 STUART LIVING TRUST	1018 SCOTT DR 116-20-088 HIAWATHA MEADOWS 1 AMENDED #2 A: Renewal by Andersen) 1632 ST ANDREWS WAY 106-48-009	\$21,677.00 \$130.00 \$130.00 \$3,667.63 \$130.00
Dwner Name: BOX BRIA Contractor Name: Jeffre FTP2504-010 4/15/2025 4/8/2025 Dwner Name: JOY ASHL Contractor Name: South FTP2504-022 4/22/2025 4/18/2025 Dwner Name: MCADAM Contractor Name: Instal	AN K & TRISTA A RS by J Sudol Windows LLC RESIDENTIAL FAST TRACK PERMIT WINDOW AND DOOR SAME SIZE REPLACMENT ISSUED EY Newest Windows and doors LLC (DBA RESIDENTIAL FAST TRACK PERMIT WINDOW AND DOOR SAME SIZE REPLACMENT ISSUED 1 STUART LIVING TRUST I Partners, LLC RESIDENTIAL FAST TRACK	1018 SCOTT DR 116-20-088 HIAWATHA MEADOWS 1 AMENDED #2 A: Renewal by Andersen) 1632 ST ANDREWS WAY 106-48-009 PINES AT PRESCOTT LAKES PHASE 1	\$21,677.00 \$130.00 \$130.00 \$3,667.63 \$130.00 \$130.00

SUPERION

City of Prescott Date Range Between 4/1/2025 and 4/30/2025

Number of RESIDENTIAL FA	ST TRACK PERMIT/WINDOW	V AND DOOR SAME SIZE REPLACMENT Permits:	8
		Valuation:	\$73,856.48
		Fees Charged:	\$1,040.00
		Fees Paid:	\$1,040.00
ROW2503-011	RIGHT OF WAY	1222 STETSON RD UNIT 5	\$1.50
4/8/2025	CONSTRUCTION	114-06-114	\$0.00
3/31/2025	ISSUED	STETSON PLACE TOWNHOUSES	\$0.00
Owner Name: TETE PROPERTIES Contractor Name: Asphalt Pavir			
ROW2504-002	RIGHT OF WAY	2630 TABOSA DR	\$10,000.00
4/10/2025	CONSTRUCTION	106-23-001R	\$50.00
4/1/2025	ISSUED		\$50.00
Owner Name: BERG BRENNAN / Contractor Name: Canyon Edge			
ROW2504-003	RIGHT OF WAY	2800 SUNDOG RANCH RD	\$922,192.00
4/8/2025	CONSTRUCTION	105-05-006K	\$0.00
4/8/2025	ISSUED		\$0.00
Owner Name: CITY OF PRESCOT Contractor Name: Asphalt Pavir			
ROW2504-004	RIGHT OF WAY	120 W TAMARACK LN	\$50.00
4/10/2025	CONSTRUCTION	105-03-525	\$50.00
4/9/2025	ISSUED	PRESCOTT HIGHLANDS ESTATES	\$50.00
Owner Name: HOYT ROBERT & Contractor Name: Swenson Hor			
ROW2504-005	RIGHT OF WAY	829 PRESCOTT HEIGHTS DR	\$0.00
4/10/2025	CONSTRUCTION	116-17-184	\$50.00
4/9/2025	ISSUED	PRESCOTT HEIGHTS 4TH	\$50.00
Owner Name: Jeff Sowers Contractor Name: Jeff Sowers			
ROW2504-006	RIGHT OF WAY	830 AINSWORTH DR	\$0.00
4/17/2025	CONSTRUCTION	116-19-048A	\$0.00
4/11/2025	ISSUED		\$0.00
Owner Name: LUMEN /CENTUR Contractor Name: The Fishel Co			
ROW2504-007	RIGHT OF WAY	609 BAGBY DR	\$100,000.00
4/17/2025	CONSTRUCTION	113-03-076A	\$50.00

CITY OF PRESCOTT



City of Prescott

CITY of PRESCOTT Everybody's Hometown

Date Range Between	4/1/2025 and 4/30/2025

4/14/2025	ISSUED		\$50.00
wner Name: MONTEZUM ontractor Name: Bayley In			
ROW2504-008	RIGHT OF WAY	128 HARTIN AVE UNIT 1	\$140,000.00
4/17/2025	CONSTRUCTION	114-06-084B	\$0.00
4/14/2025	ISSUED	TRITLE TRACT	\$0.00
wner Name: MASSUCCO J ontractor Name: NPL Cons			
ROW2504-014	RIGHT OF WAY	1003 WILLOW CREEK RD	\$0.00
4/24/2025	CONSTRUCTION	116-19-004H	\$0.00
4/21/2025	ISSUED		\$0.00
wner Name: LUMEN /CEN ontractor Name: The Fishe	TURYLINK I Construction Company (FN)		
ROW2504-015	RIGHT OF WAY	638 WESTERN AVE	\$4,731.67
4/24/2025	CONSTRUCTION	113-11-026	\$0.00
4/21/2025	ISSUED	FLEURYS ADDITION	\$0.00
1, 21, 2025			
wner Name: REESER TERE ontractor Name: Arizona F			
wner Name: REESER TERE		647 W SHELDON ST	\$5,761.61
owner Name: REESER TERE ontractor Name: Arizona P	ublic Service	647 W SHELDON ST 113-10-018	\$5,761.61 \$0.00
wner Name: REESER TERE ontractor Name: Arizona F ROW2504-017	RIGHT OF WAY		
wner Name: REESER TERE ontractor Name: Arizona F ROW2504-017 4/23/2025	RIGHT OF WAY CONSTRUCTION ISSUED	113-10-018	\$0.00
wner Name: REESER TERE ontractor Name: Arizona F ROW2504-017 4/23/2025 4/21/2025 Wner Name: FERRA NORM	RIGHT OF WAY CONSTRUCTION ISSUED	113-10-018	\$0.00
wner Name: REESER TERE ontractor Name: Arizona F ROW2504-017 4/23/2025 4/21/2025 wner Name: FERRA NORM ontractor Name: Arizona F	RIGHT OF WAY CONSTRUCTION ISSUED IA L Public Service	113-10-018 MURPHYS 1ST 2ND 3RD 4TH & 5TH	\$0.00 \$0.00
owner Name: REESER TERE ontractor Name: Arizona P ROW2504-017 4/23/2025 4/21/2025 owner Name: FERRA NORM ontractor Name: Arizona P ROW2504-018	RIGHT OF WAY CONSTRUCTION ISSUED IA L Public Service RIGHT OF WAY	113-10-018 MURPHYS 1ST 2ND 3RD 4TH & 5TH 1801 THUMB BUTTE RD	\$0.00 \$0.00 \$6,257.49
owner Name: REESER TERE ontractor Name: Arizona F ROW2504-017 4/23/2025 4/21/2025 Wwner Name: FERRA NORM ontractor Name: Arizona F ROW2504-018 4/23/2025	RIGHT OF WAY CONSTRUCTION ISSUED IA L Public Service RIGHT OF WAY CONSTRUCTION ISSUED	113-10-018 MURPHYS 1ST 2ND 3RD 4TH & 5TH 1801 THUMB BUTTE RD 108-14-002	\$0.00 \$0.00 \$6,257.49 \$0.00
wner Name: REESER TERE ontractor Name: Arizona F ROW2504-017 4/23/2025 4/21/2025 wner Name: FERRA NORM ontractor Name: Arizona F ROW2504-018 4/23/2025 4/21/2025 wner Name: BAGBY J & E	RIGHT OF WAY CONSTRUCTION ISSUED IA L Public Service RIGHT OF WAY CONSTRUCTION ISSUED	113-10-018 MURPHYS 1ST 2ND 3RD 4TH & 5TH 1801 THUMB BUTTE RD 108-14-002	\$0.00 \$0.00 \$6,257.49 \$0.00
wner Name: REESER TERE ontractor Name: Arizona F ROW2504-017 4/23/2025 4/21/2025 wner Name: FERRA NORM ontractor Name: Arizona F ROW2504-018 4/23/2025 4/21/2025 wner Name: BAGBY J & E ontractor Name: Arizona F	RIGHT OF WAY CONSTRUCTION ISSUED IA L Vublic Service RIGHT OF WAY CONSTRUCTION ISSUED FAMILY TRUST Vublic Service	113-10-018 MURPHYS 1ST 2ND 3RD 4TH & 5TH 1801 THUMB BUTTE RD 108-14-002 COUNTRY CLUB PARK UNIT 2	\$0.00 \$0.00 \$6,257.49 \$0.00 \$0.00
wner Name: REESER TERE ontractor Name: Arizona F ROW2504-017 4/23/2025 4/21/2025 wner Name: FERRA NORM ontractor Name: Arizona F ROW2504-018 4/23/2025 4/21/2025 wner Name: BAGBY J & E ontractor Name: Arizona F	RIGHT OF WAY CONSTRUCTION ISSUED IA L Public Service RIGHT OF WAY CONSTRUCTION ISSUED FAMILY TRUST Public Service RIGHT OF WAY	113-10-018 MURPHYS 1ST 2ND 3RD 4TH & 5TH 1801 THUMB BUTTE RD 108-14-002 COUNTRY CLUB PARK UNIT 2 119 APOLLO HEIGHTS DR	\$0.00 \$0.00 \$6,257.49 \$0.00 \$0.00 \$0.00
wwner Name: REESER TERE ontractor Name: Arizona F ROW2504-017 4/23/2025 4/21/2025 wwner Name: FERRA NORM ontractor Name: Arizona F ROW2504-018 4/23/2025 4/21/2025 wwner Name: BAGBY J & E ontractor Name: Arizona F ROW2504-019 4/24/2025	RIGHT OF WAY CONSTRUCTION ISSUED IA L Public Service RIGHT OF WAY CONSTRUCTION ISSUED FAMILY TRUST Public Service RIGHT OF WAY CONSTRUCTION ISSUED F& JOYCE ANN RS	113-10-018 MURPHYS 1ST 2ND 3RD 4TH & 5TH 1801 THUMB BUTTE RD 108-14-002 COUNTRY CLUB PARK UNIT 2 119 APOLLO HEIGHTS DR	\$0.00 \$0.00 \$6,257.49 \$0.00 \$0.00 \$5,761.61 \$0.00
wwner Name: REESER TERE ontractor Name: Arizona P ROW2504-017 4/23/2025 4/21/2025 wwner Name: FERRA NORM ontractor Name: Arizona P ROW2504-018 4/23/2025 4/21/2025 wwner Name: BAGBY J & E ontractor Name: Arizona P ROW2504-019 4/24/2025 4/21/2025 wwner Name: EPPES DAVID	RIGHT OF WAY CONSTRUCTION ISSUED IA L Public Service RIGHT OF WAY CONSTRUCTION ISSUED FAMILY TRUST Public Service RIGHT OF WAY CONSTRUCTION ISSUED F& JOYCE ANN RS	113-10-018 MURPHYS 1ST 2ND 3RD 4TH & 5TH 1801 THUMB BUTTE RD 108-14-002 COUNTRY CLUB PARK UNIT 2 119 APOLLO HEIGHTS DR	\$0.00 \$0.00 \$6,257.49 \$0.00 \$0.00 \$5,761.61 \$0.00
wwner Name: REESER TERE ontractor Name: Arizona P ROW2504-017 4/23/2025 4/21/2025 wwner Name: FERRA NORM ontractor Name: Arizona P ROW2504-018 4/23/2025 4/21/2025 wwner Name: BAGBY J & E ontractor Name: Arizona P ROW2504-019 4/24/2025 4/21/2025 wwner Name: EPPES DAVID ontractor Name: Arizona P	RIGHT OF WAY CONSTRUCTION ISSUED IA L Ublic Service RIGHT OF WAY CONSTRUCTION ISSUED FAMILY TRUST Ublic Service RIGHT OF WAY CONSTRUCTION ISSUED F& JOYCE ANN RS Ublic Service	113-10-018 MURPHYS 1ST 2ND 3RD 4TH & 5TH 1801 THUMB BUTTE RD 108-14-002 COUNTRY CLUB PARK UNIT 2 119 APOLLO HEIGHTS DR 111-01-020K	\$0.00 \$0.00 \$6,257.49 \$0.00 \$0.00 \$5,761.61 \$0.00 \$0.00

City of Prescott

Date Range Between 4/1/2025 and 4/30/2025

Owner Name: FERRIER WILLIAM D & KELLI M RS Contractor Name: Arizona Public Service

CITY OF PRESCOTT

ROW2504-021	RIGHT OF WAY	301 DOUBLE D DR	\$5,000.00
4/24/2025	CONSTRUCTION	110-04-139	\$0.00
4/22/2025	ISSUED	KNOLL	\$0.00
Owner Name: WILLIAMS JE Contractor Name: Unisourc	FFREY & NANNETTE LIVING T e Energy Services Inc	RUST	
ROW2504-022	RIGHT OF WAY	1335 GAIL GARDNER WAY	\$787,394.00
4/28/2025	CONSTRUCTION	115-05-166G	\$0.00
4/23/2025	PROCESSING	SHOPS AT THE BOULDERS	\$0.00
Owner Name: Prescott Pub Contractor Name: Sunland	lic Works Department Asphalt & Construction, LLC		
ROW2504-023	RIGHT OF WAY	2204 SKYLINE DR	\$16,277.00
4/28/2025	CONSTRUCTION	108-17-015	\$0.00
4/23/2025	ISSUED	COUNTRY CLUB PARK UNIT 4 AMENDED	\$0.00
Owner Name: THENO-VAN Contractor Name: Arizona F	BOURGONDIEN LIVING TRUS Public Service	т	
ROW2504-024	RIGHT OF WAY	1715 THUMB BUTTE RD	\$8,651.86
ROW2504-024 4/28/2025	RIGHT OF WAY	1715 THUMB BUTTE RD 108-14-028	\$8,651.86 \$0.00
4/28/2025 4/23/2025 Dwner Name: WILCOX PAU	CONSTRUCTION ISSUED L M & KATHERINE JOCSING-N	108-14-028	\$0.00
4/28/2025 4/23/2025 Dwner Name: WILCOX PAU	CONSTRUCTION ISSUED L M & KATHERINE JOCSING-N	108-14-028	\$0.00
4/28/2025 4/23/2025 Dwner Name: WILCOX PAU Contractor Name: Arizona F	CONSTRUCTION ISSUED L M & KATHERINE JOCSING-N Public Service	108-14-028 IONATO &	\$0.00 \$0.00
4/28/2025 4/23/2025 Dwner Name: WILCOX PAU Contractor Name: Arizona F ROW2504-025	CONSTRUCTION ISSUED L M & KATHERINE JOCSING-N Public Service RIGHT OF WAY	108-14-028 IONATO & 618 REDONDO RD	\$0.00 \$0.00 \$4,731.67
4/28/2025 4/23/2025 Owner Name: WILCOX PAU Contractor Name: Arizona P ROW2504-025 4/28/2025 4/23/2025 Owner Name: WISE FAMILY	CONSTRUCTION ISSUED L M & KATHERINE JOCSING-N Public Service RIGHT OF WAY CONSTRUCTION ISSUED	108-14-028 IONATO & 618 REDONDO RD 109-06-066A	\$0.00 \$0.00 \$4,731.67 \$0.00
4/28/2025 4/23/2025 Owner Name: WILCOX PAU Contractor Name: Arizona F ROW2504-025 4/28/2025 4/23/2025 Owner Name: WISE FAMILY	CONSTRUCTION ISSUED L M & KATHERINE JOCSING-N Public Service RIGHT OF WAY CONSTRUCTION ISSUED	108-14-028 IONATO & 618 REDONDO RD 109-06-066A	\$0.00 \$0.00 \$4,731.67 \$0.00
4/28/2025 4/23/2025 Owner Name: WILCOX PAU Contractor Name: Arizona F ROW2504-025 4/28/2025 4/23/2025 Owner Name: WISE FAMILY Contractor Name: Arizona F	CONSTRUCTION ISSUED L M & KATHERINE JOCSING-N Public Service RIGHT OF WAY CONSTRUCTION ISSUED	108-14-028 IONATO & 618 REDONDO RD 109-06-066A ANDERSON HEIGHTS ADD AMENDED	\$0.00 \$0.00 \$4,731.67 \$0.00 \$0.00
4/28/2025 4/23/2025 Owner Name: WILCOX PAU Contractor Name: Arizona F ROW2504-025 4/28/2025 4/23/2025 Owner Name: WISE FAMILY Contractor Name: Arizona F ROW2504-026	CONSTRUCTION ISSUED L M & KATHERINE JOCSING-N Public Service RIGHT OF WAY CONSTRUCTION ISSUED TRUST Public Service RIGHT OF WAY	108-14-028 IONATO & 618 REDONDO RD 109-06-066A ANDERSON HEIGHTS ADD AMENDED 505 W LEROUX ST	\$0.00 \$0.00 \$4,731.67 \$0.00 \$0.00 \$4,731.67
4/28/2025 4/23/2025 Owner Name: WILCOX PAU Contractor Name: Arizona F ROW2504-025 4/28/2025 4/23/2025 Owner Name: WISE FAMILY Contractor Name: Arizona F ROW2504-026 4/28/2025 4/23/2025 Owner Name: BOOTH GWE	CONSTRUCTION ISSUED L M & KATHERINE JOCSING-N Public Service RIGHT OF WAY CONSTRUCTION ISSUED RIGHT OF WAY CONSTRUCTION ISSUED	108-14-028 IONATO & 618 REDONDO RD 109-06-066A ANDERSON HEIGHTS ADD AMENDED 505 W LEROUX ST 109-09-036	\$0.00 \$0.00 \$4,731.67 \$0.00 \$0.00 \$4,731.67 \$0.00
4/28/2025 4/23/2025 Owner Name: WILCOX PAU Contractor Name: Arizona F ROW2504-025 4/28/2025 4/23/2025 Owner Name: WISE FAMILY Contractor Name: Arizona F ROW2504-026 4/28/2025	CONSTRUCTION ISSUED L M & KATHERINE JOCSING-N Public Service RIGHT OF WAY CONSTRUCTION ISSUED RIGHT OF WAY CONSTRUCTION ISSUED	108-14-028 IONATO & 618 REDONDO RD 109-06-066A ANDERSON HEIGHTS ADD AMENDED 505 W LEROUX ST 109-09-036	\$0.00 \$0.00 \$4,731.67 \$0.00 \$0.00 \$4,731.67 \$0.00
4/28/2025 4/23/2025 Owner Name: WILCOX PAU Contractor Name: Arizona F ROW2504-025 4/28/2025 4/23/2025 Owner Name: WISE FAMILY Contractor Name: Arizona F ROW2504-026 4/28/2025 4/23/2025 Owner Name: BOOTH GWE Contractor Name: Arizona F	CONSTRUCTION ISSUED L M & KATHERINE JOCSING-N Public Service RIGHT OF WAY CONSTRUCTION ISSUED RIGHT OF WAY CONSTRUCTION ISSUED NDOLYN M Public Service	108-14-028 IONATO & 618 REDONDO RD 109-06-066A ANDERSON HEIGHTS ADD AMENDED 505 W LEROUX ST 109-09-036 HOOKER TRACT	\$0.00 \$0.00 \$4,731.67 \$0.00 \$0.00 \$4,731.67 \$0.00 \$0.00 \$0.00



City of Prescott Date Range Between 4/1/2025 and 4/30/2025

	Number of RI	GHT OF WAY/CONSTRUCTION Permits:	21
		Valuation:	\$2,033,324.69
		Fees Charged:	\$200.00
		Fees Paid:	\$200.00
ROW2504-016	RIGHT OF WAY	1402 LINWOOD AVE	\$5,000.00
4/23/2025	LICENSE AGREEMENT	111-09-132	\$0.00
4/21/2025	ISSUED	LINCOLN PARK TRACT	\$0.00
vner Name: WALTON/M ntractor Name: Arizona	CGEE REVOCABLE TRUST Public Service		
	Number of RIGHT (DF WAY/LICENSE AGREEMENT Permits:	1
		Valuation:	\$5,000.00
		Fees Charged:	\$0.00
		Fees Paid:	\$0.00
ROW2503-010	RIGHT OF WAY	120 W GURLEY ST UNIT 100	\$21,785.00
4/1/2025	MAINTENANCE	113-15-115	\$50.00
3/25/2025	ISSUED	PRESCOTT ORIGINAL TOWNSITE	\$50.00
vner Name: B O B MANA ntractor Name: Comme			
ROW2504-001	RIGHT OF WAY		\$18,111.70
		000 11 01 IT	40.00
4/7/2025	MAINTENANCE	800-11-014T	\$0.00
4/7/2025 4/1/2025	MAINTENANCE FINALED	WILLOW LAKE ESTATES UNIT 4	\$0.00 \$0.00
4/1/2025 vner Name: CITY OF PRE	FINALED	WILLOW LAKE ESTATES UNIT 4	
4/1/2025 vner Name: CITY OF PRE	FINALED	WILLOW LAKE ESTATES UNIT 4	
4/1/2025 vner Name: CITY OF PRE ntractor Name: Valley Fe	FINALED SCOTT ence Company DBA: Arizona Hig	WILLOW LAKE ESTATES UNIT 4 hway Safety Specialists Inc	\$0.00
4/1/2025 vner Name: CITY OF PRE ntractor Name: Valley Fe ROW2504-009	FINALED SCOTT ence Company DBA: Arizona Hig RIGHT OF WAY	WILLOW LAKE ESTATES UNIT 4 hway Safety Specialists Inc 799 GAIL GARDNER WAY	\$0.00 \$2,000.00
4/1/2025 vner Name: CITY OF PRE ntractor Name: Valley Fe ROW2504-009 4/21/2025	FINALED SCOTT ence Company DBA: Arizona Hig RIGHT OF WAY MAINTENANCE ISSUED	WILLOW LAKE ESTATES UNIT 4 hway Safety Specialists Inc 799 GAIL GARDNER WAY 111-11-069	\$0.00 \$2,000.00 \$0.00
4/1/2025 vner Name: CITY OF PRE ntractor Name: Valley Fe ROW2504-009 4/21/2025 4/14/2025 vner Name: Jordan Vana	FINALED SCOTT ence Company DBA: Arizona Hig RIGHT OF WAY MAINTENANCE ISSUED	WILLOW LAKE ESTATES UNIT 4 hway Safety Specialists Inc 799 GAIL GARDNER WAY 111-11-069	\$0.00 \$2,000.00 \$0.00
4/1/2025 vner Name: CITY OF PRE ntractor Name: Valley Fe ROW2504-009 4/21/2025 4/14/2025 vner Name: Jordan Vana ntractor Name: Arizona	FINALED SCOTT ence Company DBA: Arizona Hig RIGHT OF WAY MAINTENANCE ISSUED sssche Public Service	WILLOW LAKE ESTATES UNIT 4 hway Safety Specialists Inc 799 GAIL GARDNER WAY 111-11-069 GARDENLAND TRACT 1ST ADD	\$0.00 \$2,000.00 \$0.00 \$0.00
4/1/2025 vner Name: CITY OF PRE ntractor Name: Valley Fo ROW2504-009 4/21/2025 4/14/2025 vner Name: Jordan Vana ntractor Name: Arizona ROW2504-010	FINALED SCOTT ence Company DBA: Arizona Hig RIGHT OF WAY MAINTENANCE ISSUED sssche Public Service RIGHT OF WAY	WILLOW LAKE ESTATES UNIT 4 hway Safety Specialists Inc 799 GAIL GARDNER WAY 111-11-069 GARDENLAND TRACT 1ST ADD 202 SAN CARLOS RD	\$0.00 \$2,000.00 \$0.00 \$0.00 \$5,000.00
4/1/2025 vner Name: CITY OF PRE ntractor Name: Valley Fo ROW2504-009 4/21/2025 4/14/2025 vner Name: Jordan Vana ntractor Name: Arizona ROW2504-010 4/21/2025	FINALED SCOTT ence Company DBA: Arizona Hig RIGHT OF WAY MAINTENANCE ISSUED RIGHT OF WAY MAINTENANCE ISSUED	WILLOW LAKE ESTATES UNIT 4 hway Safety Specialists Inc 799 GAIL GARDNER WAY 111-11-069 GARDENLAND TRACT 1ST ADD 202 SAN CARLOS RD	\$0.00 \$2,000.00 \$0.00 \$0.00 \$5,000.00 \$0.00
4/1/2025 vner Name: CITY OF PRE ntractor Name: Valley Fo ROW2504-009 4/21/2025 4/14/2025 vner Name: Jordan Vana ntractor Name: Arizona ROW2504-010 4/21/2025 4/16/2025 vner Name: XXXXX	FINALED SCOTT ence Company DBA: Arizona Hig RIGHT OF WAY MAINTENANCE ISSUED RIGHT OF WAY MAINTENANCE ISSUED	WILLOW LAKE ESTATES UNIT 4 hway Safety Specialists Inc 799 GAIL GARDNER WAY 111-11-069 GARDENLAND TRACT 1ST ADD 202 SAN CARLOS RD	\$0.00 \$2,000.00 \$0.00 \$0.00 \$5,000.00 \$0.00
4/1/2025 vner Name: CITY OF PRE ntractor Name: Valley Fo ROW2504-009 4/21/2025 4/14/2025 vner Name: Jordan Vana ntractor Name: Arizona ROW2504-010 4/21/2025 4/16/2025 vner Name: XXXXX intractor Name: Arizona	FINALED SCOTT ence Company DBA: Arizona Hig RIGHT OF WAY MAINTENANCE ISSUED RIGHT OF WAY MAINTENANCE ISSUED Public Service	WILLOW LAKE ESTATES UNIT 4 hway Safety Specialists Inc 799 GAIL GARDNER WAY 111-11-069 GARDENLAND TRACT 1ST ADD 202 SAN CARLOS RD 108-01-096A	\$0.00 \$2,000.00 \$0.00 \$0.00 \$5,000.00 \$0.00 \$0.00

CITY OF PRESCOTT



City of Prescott Date Range Between 4/1/2025 and 4/30/2025

CITYOF PRESCOTT

Everybody's Hometown

Owner Name: XXXX Contractor Name: Arizona F	Public Service		
ROW2504-013	RIGHT OF WAY	1726 FAR VIEW LN	\$5,000.00
4/21/2025	MAINTENANCE	111-09-070	\$0.00
4/17/2025	ISSUED		\$0.00
Owner Name: XXXX Contractor Name: Arizona F	Public Service		
ROW2504-029	RIGHT OF WAY	2080 W THUMB BUTTE RD	\$5,000.00
4/28/2025	MAINTENANCE	111-03-069	\$0.00
4/24/2025	ISSUED	IDYLWILD TRACT	\$0.00
Owner Name: XXXX Contractor Name: Arizona F	Public Service		
	Number of F	RIGHT OF WAY/MAINTENANCE Permits:	7
		Valuation	\$61 896 70

		Valuation:	\$61,896.70
		Fees Charged:	\$50.00
		Fees Paid:	\$50.00
B2501-100	SIGNS	5395 GRANITE DELLS PKWY	\$25,302.40
4/10/2025	MONUMENT	103-01-850	\$380.26
1/23/2025	ISSUED	KEYSTONE AT GRANITE DELLS	\$380.26
wner Name: KEYSTONE A ontractor Name: Keystone			
B2503-116	SIGNS	2245 E STATE ROUTE 69	\$895.00
4/7/2025	MONUMENT	112-05-028A	\$130.00
3/28/2025	ISSUED		\$130.00

Owner Name: WINDSOR LPS LLC Contractor Name: A and B Sign Company Inc

		Number of SIGNS/MONUMENT Permits:	2
		Valuation:	\$26,197.40
		Fees Charged:	\$510.26
		Fees Paid:	\$510.26
B2504-055	SIGNS	623 MILLER VALLEY RD	\$3,745.37
4/21/2025	MULTIPLE SIGNS	113-07-011	\$250.26
4/16/2025	ISSUED	BRANNEN TRACT	\$250.26

Owner Name: HOLLISTER FAMILY TRUST Contractor Name: A and B Sign Company Inc



City of Prescott

Date Range Between 4/1/2025 and 4/30/2025

	Numb	per of SIGNS/MULTIPLE SIGNS Permits:	1
		Valuation:	\$3,745.37
		Fees Charged:	\$250.26
		Fees Paid:	\$250.26
B2312-075	SIGNS	203 N CORTEZ ST	\$6,000.00
4/16/2025	WALL MOUNT	113-16-015	\$315.26
12/16/2023	ISSUED	PRESCOTT ORIGINAL TOWNSITE	\$315.26
Owner Name: ROBINIA LLC Contractor Name: Donovan	Building and Restoration LLC		
B2503-110	SIGNS	3112 CLEARWATER DR UNIT B	\$2,091.55
4/4/2025	WALL MOUNT	106-49-018C	\$250.26
3/26/2025	ISSUED	CROSSINGS AT WILLOW CREEK BUSINESS PARK UNIT 4 R	\$250.26
Owner Name: PARK WEST P Contractor Name: A and B Si B2504-033	gn Company Inc		¢1.0E0.00
	SIGNS	255 E SHELDON ST	\$1,050.00
4/16/2025	WALL MOUNT	113-16-017B	\$250.26
4/9/2025	ISSUED	PRESCOTT ORIGINAL TOWNSITE REPLAT BLOCK 4 LOTS 1,3 AND 5	\$250.26
Owner Name: KAIBABINATO Contractor Name: A and B Si			
B2504-037	SIGNS	710 N MONTEZUMA ST	\$15,268.74
4/14/2025	WALL MOUNT	113-02-068H	\$315.26
4/10/2025	ISSUED	DAMERON PARK ADDITION REPLAT PORTIONS BLOCK 9	\$315.26
Owner Name: MONTEZUMA Contractor Name: A and B Si	-		
	Nu	mber of SIGNS/WALL MOUNT Permits:	4
		Valuation:	\$24,410.29
		Fees Charged:	\$1,131.04
		Fees Paid:	\$1,131.04

CITY OF PRESCOTT

		ed with Fees and Valu	es
ТҮоғ PRES Everybody's Hom	cetaum. Ci	ity of Prescott ween 4/1/2025 and 4/30/2025	
4/29/2025	ADDITION	108-20-067A	\$2,730.54
11/5/2024	ISSUED	FOREST RIDGE AT HASSAYAMPA	\$2,730.54
ner Name: David Ma tractor Name: Prese	ancini cott Culture Construction LLC		
B2502-120	SINGLE FAMILY RESIDENTIAL AND DUPLEXES	789 TENNEY LN	\$8,824.00
4/3/2025	ADDITION	110-06-078	\$172.00
2/12/2025	ISSUED	TENNEY RANCH FINAL PLAT	\$172.00
ner Name: TAYLOR I ntractor Name: Elan	PHILIP & MARY FAMILY TRUST Electric Inc		
B2502-157	SINGLE FAMILY RESIDENTIAL AND DUPLEXES	999 CUSTER LN	\$19,480.00
4/3/2025	ADDITION	116-27-009	\$214.02
2/20/2025	ISSUED	RIDGEVIEW ESTATES	\$214.02
ner Name: PISANO H tractor Name: Elan	KIM M B SEPARATE PROP TRUST Electric Inc		
Nu	Imber of SINGLE FAMILY RESIDENTIA	L AND DUPLEXES/ADDITION Permits:	3
		Valuation:	\$206,669.00
		Fees Charged:	\$3,116.56
		Fees Paid:	\$3,116.56
B2502-014	SINGLE FAMILY RESIDENTIAL AND DUPLEXES	1305 W ADAMS AVE UNIT 83	\$21,000.00
4/10/2025	NEW MANUFACTURED BUILDING	115-06-133C	\$225.65
2/4/2025	ISSUED		\$225.65
ner Name: Angela O tractor Name: Hom	'Sullivan e Tech Foundation Systems Inc		
Number of SING	LE FAMILY RESIDENTIAL AND DUPLE	KES/NEW MANUFACTURED BUILDING Permits:	1
		Valuation:	\$21,000.00
		Fees Charged:	\$225.65
		· · ·	6005 CF

		i ces chargea.	Ŷ LE 5105	
		Fees Paid:	\$225.65	
B2312-006	SINGLE FAMILY RESIDENTIAL AND DUPLEXES	989 SCHEMMER DR	\$778,370.00	
4/17/2025	NEW SINGLE FAMILY	111-11-148L	\$20,850.33	
12/1/2023	ISSUED		\$20,850.33	
Owner Name: KNAUP S Contractor Name: R E S				
B2407-111	SINGLE FAMILY RESIDENTIAL AND DUPLEXES	1062 DRY GULCH DR	\$574,534.00	



City of Prescott Date Range Between 4/1/2025 and 4/30/2025

4/30/2025	NEW SINGLE FAMILY	103-18-491	\$18,970.66
7/19/2024	ISSUED	YAVAPAI HILLS UNIT 9 PHASE 5A	\$18,970.66
Owner Name: TOTH DE Contractor Name: T L C			
B2408-110	SINGLE FAMILY RESIDENTIAL AND DUPLEXES	218 SUMMIT POINTE DR	\$657,364.00
4/17/2025	NEW SINGLE FAMILY	109-16-032	\$19,843.98
8/22/2024	ISSUED	SUMMIT POINTE BY CRYSTAL CREEK AMENDED	\$19,843.98
Owner Name: PATRICK Contractor Name: Wint			
B2409-082	SINGLE FAMILY RESIDENTIAL AND DUPLEXES	2540 SANDIA DR	\$312,576.00
4/15/2025	NEW SINGLE FAMILY	116-10-081	\$12,623.28
9/18/2024	ISSUED	SUBURBAN ACRES	\$12,623.28
Owner Name: Americar Contractor Name: Prime	n Investment Properties LLC e Time Homes LLC		
B2409-110	SINGLE FAMILY RESIDENTIAL AND DUPLEXES	1695 STATES ST	\$609,811.00
4/1/2025	NEW SINGLE FAMILY	105-04-240	\$19,173.03
9/23/2024	ISSUED	CLIFF ROSE UNIT 7	\$19,173.03
Owner Name: JGSR LLC Contractor Name: Thon	npson Brothers Masonry LLC		
		758 W LEE BLVD	\$520,541.00
Contractor Name: Thon	npson Brothers Masonry LLC SINGLE FAMILY RESIDENTIAL	758 W LEE BLVD 112-01-095	\$520,541.00 \$18,076.60
Contractor Name: Thon B2410-055	npson Brothers Masonry LLC SINGLE FAMILY RESIDENTIAL AND DUPLEXES		
Contractor Name: Thon B2410-055 4/14/2025 10/15/2024 Dwner Name: MCATEE	npson Brothers Masonry LLC SINGLE FAMILY RESIDENTIAL AND DUPLEXES NEW SINGLE FAMILY	112-01-095	\$18,076.60
Contractor Name: Thon B2410-055 4/14/2025 10/15/2024 Dwner Name: MCATEE	npson Brothers Masonry LLC SINGLE FAMILY RESIDENTIAL AND DUPLEXES NEW SINGLE FAMILY ISSUED DAVID S & SHAWNI L (JT)	112-01-095	\$18,076.60
Contractor Name: Thon B2410-055 4/14/2025 10/15/2024 Dwner Name: MCATEE Contractor Name: David	npson Brothers Masonry LLC SINGLE FAMILY RESIDENTIAL AND DUPLEXES NEW SINGLE FAMILY ISSUED DAVID S & SHAWNI L (JT) d McAtee - OWNER BUILDER SINGLE FAMILY RESIDENTIAL	112-01-095 RANCH AT PRESCOTT UNIT 6	\$18,076.60 \$18,076.60
Contractor Name: Thon B2410-055 4/14/2025 10/15/2024 Owner Name: MCATEE Contractor Name: David B2411-084	npson Brothers Masonry LLC SINGLE FAMILY RESIDENTIAL AND DUPLEXES NEW SINGLE FAMILY ISSUED DAVID S & SHAWNI L (JT) d McAtee - OWNER BUILDER SINGLE FAMILY RESIDENTIAL AND DUPLEXES	112-01-095 RANCH AT PRESCOTT UNIT 6 5641 MERIDIAN CT	\$18,076.60 \$18,076.60 \$521,651.00
Contractor Name: Thon B2410-055 4/14/2025 10/15/2024 Dwner Name: MCATEE Contractor Name: David B2411-084 4/2/2025	And Duplexes New Single Family Residential AND Duplexes New Single Family ISSUED DAVID S & SHAWNI L (JT) McAtee - OWNER BUILDER SINGLE FAMILY RESIDENTIAL AND DUPLEXES NEW SINGLE FAMILY ISSUED AY COMMUNITIES INC	112-01-095 RANCH AT PRESCOTT UNIT 6 5641 MERIDIAN CT 106-04-011	\$18,076.60 \$18,076.60 \$521,651.00 \$17,855.83
Contractor Name: Thon B2410-055 4/14/2025 10/15/2024 Dwner Name: MCATEE Contractor Name: David B2411-084 4/2/2025 11/19/2024 Dwner Name: MANDAL	And Duplexes New Single Family Residential AND Duplexes New Single Family ISSUED DAVID S & SHAWNI L (JT) McAtee - OWNER BUILDER SINGLE FAMILY RESIDENTIAL AND DUPLEXES NEW SINGLE FAMILY ISSUED AY COMMUNITIES INC	112-01-095 RANCH AT PRESCOTT UNIT 6 5641 MERIDIAN CT 106-04-011	\$18,076.60 \$18,076.60 \$521,651.00 \$17,855.83
Contractor Name: Thon B2410-055 4/14/2025 10/15/2024 Dwner Name: MCATEE Contractor Name: David B2411-084 4/2/2025 11/19/2024 Dwner Name: MANDAL Contractor Name: MHI	And DUPLEXES NEW SINGLE FAMILY RESIDENTIAL AND DUPLEXES NEW SINGLE FAMILY ISSUED DAVID S & SHAWNI L (JT) MCAtee - OWNER BUILDER SINGLE FAMILY RESIDENTIAL AND DUPLEXES NEW SINGLE FAMILY ISSUED AY COMMUNITIES INC Residential Inc	112-01-095 RANCH AT PRESCOTT UNIT 6 5641 MERIDIAN CT 106-04-011 HIDDEN HILLS PHASE 1A & 1B	\$18,076.60 \$18,076.60 \$521,651.00 \$17,855.83 \$17,855.83



CITYOF PRESCOTT



City of Prescott Date Range Between 4/1/2025 and 4/30/2025

Owner Name: JCI INVESTMENTS LLC Contractor Name: MHI Residential Inc

Everybody's Hometown

4/23/2025	SINGLE FAMILY RESIDENTIAL AND DUPLEXES	1580 SOUTHVIEW DR	\$511,945.00
	NEW SINGLE FAMILY	106-25-034	\$18,234.26
11/19/2024	ISSUED	SOUTHVIEW UNIT 1	\$18,234.26
Owner Name: DANNISON Contractor Name: Skyligh			
B2411-110	SINGLE FAMILY RESIDENTIAL AND DUPLEXES	473 ROCKRIMMON CIR	\$745,072.00
4/28/2025	NEW SINGLE FAMILY	112-02-134A	\$20,657.75
11/26/2024	ISSUED	RANCH AT PRESCOTT UNIT 7 AMND	\$20,657.75
Owner Name: SHAHIDI JC Contractor Name: Crysta			
B2411-111	SINGLE FAMILY RESIDENTIAL AND DUPLEXES	1330 NORTHRIDGE DR	\$1,057,701.00
4/18/2025	NEW SINGLE FAMILY	105-11-163	\$23,549.66
11/26/2024	ISSUED	ESTATES UNIT 1 AT PRESCOTT LAKES	\$23,549.66
Owner Name: SCHOEN D Contractor Name: South	OUGLAS MELVIN & LYNDA MAXW Star Construction LLC	ELL TRUST	
B2412-150	SINGLE FAMILY RESIDENTIAL AND DUPLEXES	5225 DELLS POINT RD	\$539,837.00
B2412-150 4/30/2025		5225 DELLS POINT RD 103-69-535	\$539,837.00 \$17,191.42
	AND DUPLEXES		
4/30/2025 12/30/2024	AND DUPLEXES NEW SINGLE FAMILY ISSUED S SCOTT L & LOUANN RS (BD)	103-69-535	\$17,191.42
4/30/2025 12/30/2024 Owner Name: SEDGWICK	AND DUPLEXES NEW SINGLE FAMILY ISSUED S SCOTT L & LOUANN RS (BD)	103-69-535	\$17,191.42
4/30/2025 12/30/2024 Owner Name: SEDGWICK ontractor Name: Gardne	AND DUPLEXES NEW SINGLE FAMILY ISSUED C SCOTT L & LOUANN RS (BD) er Custom Homes LLC SINGLE FAMILY RESIDENTIAL	103-69-535 GRANITE DELLS ESTATES PHASE 3B	\$17,191.42 \$17,191.42
4/30/2025 12/30/2024 Owner Name: SEDGWICK Contractor Name: Gardno B2412-151	AND DUPLEXES NEW SINGLE FAMILY ISSUED & SCOTT L & LOUANN RS (BD) er Custom Homes LLC SINGLE FAMILY RESIDENTIAL AND DUPLEXES	103-69-535 GRANITE DELLS ESTATES PHASE 3B 5114 IRON STONE WAY	\$17,191.42 \$17,191.42 \$671,456.00
4/30/2025 12/30/2024 Owner Name: SEDGWICK Contractor Name: Gardno B2412-151 4/10/2025 12/30/2024 Owner Name: CHASE TER	AND DUPLEXES NEW SINGLE FAMILY ISSUED C SCOTT L & LOUANN RS (BD) er Custom Homes LLC SINGLE FAMILY RESIDENTIAL AND DUPLEXES NEW SINGLE FAMILY ISSUED	103-69-535 GRANITE DELLS ESTATES PHASE 3B 5114 IRON STONE WAY 103-04-566	\$17,191.42 \$17,191.42 \$671,456.00 \$19,800.27
4/30/2025 12/30/2024 Owner Name: SEDGWICK Contractor Name: Gardno B2412-151 4/10/2025 12/30/2024 Owner Name: CHASE TER	AND DUPLEXES NEW SINGLE FAMILY ISSUED C SCOTT L & LOUANN RS (BD) er Custom Homes LLC SINGLE FAMILY RESIDENTIAL AND DUPLEXES NEW SINGLE FAMILY ISSUED	103-69-535 GRANITE DELLS ESTATES PHASE 3B 5114 IRON STONE WAY 103-04-566	\$17,191.42 \$17,191.42 \$671,456.00 \$19,800.27
4/30/2025 12/30/2024 Owner Name: SEDGWICK Contractor Name: Gardne B2412-151 4/10/2025 12/30/2024 Owner Name: CHASE TER Contractor Name: Gardne	AND DUPLEXES NEW SINGLE FAMILY ISSUED SCOTT L & LOUANN RS (BD) er Custom Homes LLC SINGLE FAMILY RESIDENTIAL AND DUPLEXES NEW SINGLE FAMILY ISSUED RRI ANN TRUST er Custom Homes LLC SINGLE FAMILY RESIDENTIAL	103-69-535 GRANITE DELLS ESTATES PHASE 3B 5114 IRON STONE WAY 103-04-566 GRANITE DELLS ESTATES PHASE 5	\$17,191.42 \$17,191.42 \$671,456.00 \$19,800.27 \$19,800.27

Number of SINGLE FAMILY RESIDENTIAL AND DUPLEXES/NEW SINGLE FAMILY Permits:





Everybody's Hometown

City of Prescott Date Range Between 4/1/2025 and 4/30/2025

		Valuation:	\$8,639,075.00
		Fees Charged:	\$272,007.93
		Fees Paid:	\$272,007.93
B2408-021	SINGLE FAMILY RESIDENTIAL AND DUPLEXES	248 S VIRGINIA ST	\$146,301.00
4/10/2025	REMODEL	110-01-080	\$2,804.61
8/5/2024	ISSUED	EAST PRESCOTT ADD	\$2,804.61
vner Name: ZORICH ontractor Name: Rob	ROBERT ert Zorich- Owner Builder		
B2501-133	SINGLE FAMILY RESIDENTIAL AND DUPLEXES	2229 CLUBHOUSE DR	\$7,000.00
4/9/2025	REMODEL	102-06-043	\$172.00
1/29/2025	ISSUED	PRESCOTT RESORT	\$172.00
wner Name: QUIGLE ontractor Name: Retr	Y FRANCIS J & CAROLINE B JT rac Renovations LLC		
B2501-135	SINGLE FAMILY RESIDENTIAL AND DUPLEXES	1736 TRINITY ROSE DR	\$215,000.00
4/3/2025	REMODEL	106-18-725	\$1,759.75
1/30/2025	ISSUED	PINNACLE 3 AT PRESCOTT LAKES	\$1,759.75
	HILL MARY L LIVING TRUST oney Construction LLC		
B2503-032	SINGLE FAMILY RESIDENTIAL AND DUPLEXES	590 SYCAMORE CANYON	\$35,656.00
4/4/2025	REMODEL	110-18-017	\$337.77
3/12/2025	ISSUED	QUAIL HOLLOW UNITS 1 & 2	\$337.77
	AMES & MARY LIVING TRUST ona Foundation Solutions LLC		
B2503-065	SINGLE FAMILY RESIDENTIAL AND DUPLEXES	3204 E SILVER CLIFF CIR	\$74,606.00
4/8/2025	REMODEL	103-44-067	\$635.74
3/19/2025	ISSUED	RANCH AT PRESCOTT UNIT 3	\$635.74
	OBBY D & LOTTIE E JT ona Foundation Solutions LLC		
B2503-082	SINGLE FAMILY RESIDENTIAL AND DUPLEXES	1345 SABATINA ST	\$42,935.00
			6202 AC
4/11/2025	REMODEL	106-18-427	\$393.46

Owner Name: EVERETT TRUST Contractor Name: Arizona Foundation Solutions LLC



Permits	Issued	with	Fees	and	Values
---------	--------	------	------	-----	--------

City of Prescott
Date Range Between 4/1/2025 and 4/30/2025

B2503-114	SINGLE FAMILY RESIDENTIAL AND DUPLEXES	330 LONG BRANCH W	\$80,000.00
4/24/2025	REMODEL	107-20-077	\$677.00
3/27/2025	ISSUED	HIDDEN VALLEY RANCH PHASE 10	\$677.00
Owner Name: OPPELT F Contractor Name: Marj	RICHARD & KATHRYN (RS) anen Builders LLC		
B2504-006	SINGLE FAMILY RESIDENTIAL AND DUPLEXES	1716 ALPINE MEADOWS LN UNIT 102	\$200,000.00
4/23/2025	REMODEL	108-07-006	\$1,595.00
4/2/2025	ISSUED	HASSAYAMPA CONDOS RCD	\$1,595.00
	Y MICHAEL G & CHERYL Y REVOCAB tree Custom Homes LLC	LE TRUST	
B2504-011	SINGLE FAMILY RESIDENTIAL AND DUPLEXES	503 BRIDGEWAY CIR	\$12,727.00
4/28/2025	REMODEL	106-18-633	\$172.00
4/28/2025 4/4/2025		106-18-633 PINNACLE AT PRESCOTT LAKES UNIT 2 PHASE 1	\$172.00 \$172.00
	REMODEL ISSUED RRY D & P RENEE RS	PINNACLE AT PRESCOTT LAKES UNIT 2	
4/4/2025 Dwner Name: RICH TER	REMODEL ISSUED RRY D & P RENEE RS	PINNACLE AT PRESCOTT LAKES UNIT 2	
4/4/2025 Owner Name: RICH TER Contractor Name: John	REMODEL ISSUED RRY D & P RENEE RS son Patio Covers LLC SINGLE FAMILY RESIDENTIAL	PINNACLE AT PRESCOTT LAKES UNIT 2 PHASE 1	\$172.00
4/4/2025 Owner Name: RICH TER Contractor Name: John B2504-054	REMODEL ISSUED RRY D & P RENEE RS son Patio Covers LLC SINGLE FAMILY RESIDENTIAL AND DUPLEXES	PINNACLE AT PRESCOTT LAKES UNIT 2 PHASE 1 1354 SABATINA ST	\$172.00 \$42,194.00
4/4/2025 Owner Name: RICH TER Contractor Name: John B2504-054 4/29/2025 4/16/2025 Owner Name: Z1354SA	REMODEL ISSUED RRY D & P RENEE RS son Patio Covers LLC SINGLE FAMILY RESIDENTIAL AND DUPLEXES REMODEL ISSUED	PINNACLE AT PRESCOTT LAKES UNIT 2 PHASE 1 1354 SABATINA ST 106-18-431 LAKESIDE PHASE 1B AT PRESCOTT	\$172.00 \$42,194.00 \$387.78
4/4/2025 Owner Name: RICH TER Contractor Name: John B2504-054 4/29/2025 4/16/2025 Owner Name: Z1354SA	REMODEL ISSUED RRY D & P RENEE RS son Patio Covers LLC SINGLE FAMILY RESIDENTIAL AND DUPLEXES REMODEL ISSUED BA LLC	PINNACLE AT PRESCOTT LAKES UNIT 2 PHASE 1 1354 SABATINA ST 106-18-431 LAKESIDE PHASE 1B AT PRESCOTT	\$172.00 \$42,194.00 \$387.78
4/4/2025 Owner Name: RICH TER Contractor Name: John B2504-054 4/29/2025 4/16/2025 Owner Name: Z1354SA Contractor Name: Arizo	REMODEL ISSUED RRY D & P RENEE RS son Patio Covers LLC SINGLE FAMILY RESIDENTIAL AND DUPLEXES REMODEL ISSUED BA LLC ona Foundation Solutions LLC SINGLE FAMILY RESIDENTIAL	PINNACLE AT PRESCOTT LAKES UNIT 2 PHASE 1 1354 SABATINA ST 106-18-431 LAKESIDE PHASE 1B AT PRESCOTT LAKES	\$172.00 \$42,194.00 \$387.78 \$387.78
4/4/2025 Owner Name: RICH TER Contractor Name: John B2504-054 4/29/2025 4/16/2025 Owner Name: Z1354SA Contractor Name: Arizo B2504-064	REMODEL ISSUED RRY D & P RENEE RS son Patio Covers LLC SINGLE FAMILY RESIDENTIAL AND DUPLEXES REMODEL ISSUED BA LLC ona Foundation Solutions LLC SINGLE FAMILY RESIDENTIAL AND DUPLEXES	PINNACLE AT PRESCOTT LAKES UNIT 2 PHASE 1 1354 SABATINA ST 106-18-431 LAKESIDE PHASE 1B AT PRESCOTT LAKES 138 S MOUNT VERNON AVE	\$172.00 \$42,194.00 \$387.78 \$387.78 \$387.78 \$34,186.00
4/4/2025 Dwner Name: RICH TER Contractor Name: John B2504-054 4/29/2025 4/16/2025 Dwner Name: Z1354SA Contractor Name: Arizo B2504-064 4/24/2025 4/18/2025 Dwner Name: REYNOLL	REMODEL ISSUED RRY D & P RENEE RS son Patio Covers LLC SINGLE FAMILY RESIDENTIAL AND DUPLEXES REMODEL ISSUED BA LLC SINGLE FAMILY RESIDENTIAL AND DUPLEXES REMODEL	PINNACLE AT PRESCOTT LAKES UNIT 2 PHASE 1 1354 SABATINA ST 106-18-431 LAKESIDE PHASE 1B AT PRESCOTT LAKES 138 S MOUNT VERNON AVE 110-01-017	\$172.00 \$42,194.00 \$387.78 \$387.78 \$387.78 \$34,186.00 \$326.53
4/4/2025 Dwner Name: RICH TER Contractor Name: John B2504-054 4/29/2025 4/16/2025 Dwner Name: Z1354SA Contractor Name: Arizo B2504-064 4/24/2025 4/18/2025 Dwner Name: REYNOLD Contractor Name: Arizo	REMODEL ISSUED RRY D & P RENEE RS son Patio Covers LLC SINGLE FAMILY RESIDENTIAL AND DUPLEXES REMODEL ISSUED BA LLC SINGLE FAMILY RESIDENTIAL AND DUPLEXES REMODEL ISSUED DS DAVID & STACY (RS) ona Foundation Solutions LLC	PINNACLE AT PRESCOTT LAKES UNIT 2 PHASE 1 1354 SABATINA ST 106-18-431 LAKESIDE PHASE 1B AT PRESCOTT LAKES 138 S MOUNT VERNON AVE 110-01-017	\$172.00 \$42,194.00 \$387.78 \$387.78 \$387.78 \$34,186.00 \$326.53

\$9,261.64

\$9,261.64

\$20,000.00

\$218.00

B2501-061

4/10/2025

SINGLE FAMILY RESIDENTIAL

AND DUPLEXES WINDOWS AND DOORS NEW

AND REPLACE

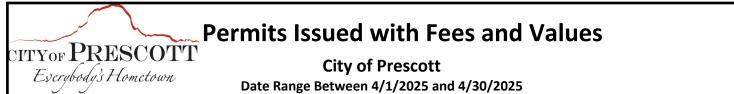
CITY OF PRESCOTT Everybody's Hometown

Fees Charged:

4722 ROCK WREN CT

103-19-100

Fees Paid:



1/16/2025

YAVAPAI HILLS UNIT 3

\$218.00

Owner Name: HALSETH KRISTI & BRIAN RS Contractor Name: McQualitys Development LLC

Number of SINGLE	FAMILY RESIDENTIAL AND DUPLEXES/	1	
		Valuation:	\$20,000.00
		Fees Charged:	\$218.00
		Fees Paid:	\$218.00
FIRE2503-010	SPRAY BOOTHS AND DIPPING SUPPRESSION	710 6TH ST	\$22,647.12
4/1/2025	PRE MANUFACTURED	113-01-050E	\$155.00
3/10/2025	ISSUED	DAMERON PARK ADD	\$155.00

Owner Name: ABC Carstar

Contractor Name: Cintas Corporation No 2 DBA Cintas Fire Protection

ISSUED

Number of SPRAY	BOOTHS AND DIPPING SUPP	RESSION/PRE MANUFACTURED Permits:	1
		Valuation:	\$22,647.12
		Fees Charged:	\$155.00
		Fees Paid:	\$155.00
ENG2503-006	UTILITY MISC	1559 BELLO MONTE DR	\$1.00
4/10/2025	HYDRANT TEST	105-08-363	\$53.87
3/12/2025	CLOSED	ESTANCIA DE PRESCOTT PHASE 2	\$53.87
Owner Name: HAHN TRUST Contractor Name: Az Fire Sp	orinklers LLC		
ENG2503-014	UTILITY MISC	560 NAUVOO AVE	\$0.00
4/2/2025	HYDRANT TEST	106-20-438	\$53.87
3/28/2025	ISSUED	HILLTOP ESTATES	\$53.87
Owner Name: HARRIS BOB & Contractor Name: B & W Fir			
ENG2504-001	UTILITY MISC	1306 TERRACE VIEW DR	\$0.00
4/2/2025	HYDRANT TEST	116-18-066G	\$53.87
4/1/2025	ISSUED		\$53.87
Owner Name: MUNSON WI Contractor Name: Impact Fi			
ENG2504-002	UTILITY MISC	1855 WOODLAND PINES LN	\$22,325.00
4/3/2025	HYDRANT TEST	108-20-159	\$53.87
4/3/2025	ISSUED	PARCEL C-2 AT HASSAYAMPA	\$53.87

City of Prescott Date Range Between 4/1/2025 and 4/30/2025

Owner Name: EVANS FAMILY REVOCABLE TRUST Contractor Name: Mountain Top Plumbing LLC

CITY OF PRESCOTT

ENG2504-003	UTILITY MISC	562 GOLDEN HAWK DR	\$350.00
4/7/2025	HYDRANT TEST	106-45-074	\$160.33
4/3/2025		VIEW POINT (PRESCOTT)	\$160.33
4/3/2025 Owner Name: ARCEO GLOR Contractor Name: Arizona F		VIEW POINT (PRESCOTT)	\$100.33
ENG2504-004	UTILITY MISC	2321 LAKEWOOD DR	\$0.00
4/10/2025	HYDRANT TEST	105-03-174	\$53.87
4/4/2025	ISSUED	PRESCOTT HIGHLANDS UNITS 2-5 REPLAT	\$53.87
Owner Name: ESB VENTURE Contractor Name: Impact Fi			
ENG2504-005	UTILITY MISC	1841 E STATE ROUTE 69 UNIT 122	\$0.00
4/7/2025	HYDRANT TEST	800-07-001S	\$160.33
4/4/2025	FINALED		\$160.33
Owner Name: INDIAN RESE Contractor Name: B & W Fir			
ENG2504-009	UTILITY MISC	5231 STACKING STONE TRL	\$0.00
4/10/2025	HYDRANT TEST	103-69-522	\$53.87
4/9/2025	ISSUED	GRANITE DELLS ESTATES PHASE 3B	\$53.87
Owner Name: WYMORE JOH Contractor Name: Impact Fi			
ENG2504-013	UTILITY MISC	3528 RANCH DR	\$350.00
4/21/2025	HYDRANT TEST	103-49-002B	\$160.33
4/19/2025	ISSUED	RANCH AT PRESCOTT RETAIL CENTER AMENDED	\$160.33
Owner Name: LEE ERIC SCO Contractor Name: Arizona F			
ENG2504-014	UTILITY MISC	518 N HASSAYAMPA DR	\$350.00
ENG2504-014 4/23/2025	_	518 N HASSAYAMPA DR 109-08-017D	\$350.00 \$160.33
	UTILITY MISC		
4/23/2025	UTILITY MISC HYDRANT TEST ISSUED	109-08-017D SUNNYSLOPE ADD REPLAT LOTS 3-5	\$160.33
4/23/2025 4/23/2025 Owner Name: GMK TRUST	UTILITY MISC HYDRANT TEST ISSUED	109-08-017D SUNNYSLOPE ADD REPLAT LOTS 3-5	\$160.33
4/23/2025 4/23/2025 Owner Name: GMK TRUST Contractor Name: Arizona F	UTILITY MISC HYDRANT TEST ISSUED low Testing LLC	109-08-017D SUNNYSLOPE ADD REPLAT LOTS 3-5 BLK D	\$160.33 \$160.33

CITY OF PRESCOTT Everybody's Hometown

City of Prescott Date Range Between 4/1/2025 and 4/30/2025

Owner Name: NOWACZYK NORBERT & Contractor Name: B & W Fire Security Systems LLC

ENG2504-017	UTILITY MISC	461 NEWPORT DR	\$0.00
4/24/2025	HYDRANT TEST	110-05-101	\$53.87
4/24/2025	ISSUED	NEWPORT HEIGHTS UNITS 1 & 2	\$53.87
Dwner Name: ALANIZ A Contractor Name:	NTONIO & SOCORRO G (RS)		
ENG2504-020	UTILITY MISC	6200 WILLOW CREEK RD	\$0.00
4/30/2025	HYDRANT TEST	102-05-326C	\$160.33
4/29/2025	ISSUED		\$160.33
Owner Name: WILLOW Contractor Name: B & V	HILLS V Fire Security Systems LLC		
ENG2504-021	UTILITY MISC	838 MAVRICK MOUNTAIN TRL	\$0.00
4/30/2025	HYDRANT TEST	108-20-067A	\$53.87
4/29/2025	ISSUED	FOREST RIDGE AT HASSAYAMPA	\$53.87
Owner Name: MANCINI Contractor Name: B & M	V Fire Security Systems LLC		
	Number of L	JTILITY MISC/HYDRANT TEST Permits:	14
		Valuation:	\$23,376.00
		Fees Charged:	\$1,286.48
		Fees Paid:	\$1,286.48
ENG2503-002	WATER AND SEWER CONNECTION ONLY	2292 E STATE ROUTE 69	\$2,000.00
4/17/2025	IRRIGATION METER	112-05-058B	\$13,657.48
3/3/2025	ISSUED		\$13,657.48
	OPERTIES LIMITED PARTNERSHIP EY HORN AND ASSOCIATES INC		
Contractor Name: KIMLI	EY HORN AND ASSOCIATES INC	ON ONLY/IRRIGATION METER Permits:	1
Contractor Name: KIMLI	EY HORN AND ASSOCIATES INC	ON ONLY/IRRIGATION METER Permits: Valuation:	1 \$2,000.00
Contractor Name: KIMLI	EY HORN AND ASSOCIATES INC	-	
Contractor Name: KIMLI	EY HORN AND ASSOCIATES INC	Valuation:	\$2,000.00
Contractor Name: KIMLI	EY HORN AND ASSOCIATES INC	Valuation: Fees Charged:	\$2,000.00 \$13,657.48

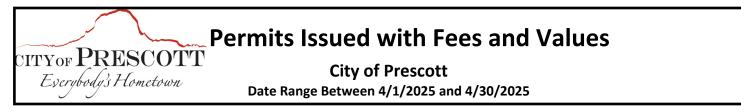
Owner Name: LASS WILLIAM & YVETTE RS

ISSUED

Contractor Name:

2/21/2025

\$8,419.79



Number of WATER AND SEWER CONNECTION ONLY/WATER METER OUTSIDE CITY Permits:	1
Valuation:	\$0.00
Fees Charged:	\$8,419.79
Fees Paid:	\$8,419.79
Total Number of Permits:	235
Total Valuation:	\$70,636,455.29
	44 600 047 04
Total Fees Charged:	\$1,680,247.34

