City of Prescott

CITY OF PRESCOTT Eserybody's Hometown

#### Date Range Between 5/1/2025 and 6/30/2025

PERMIT NUMBER ISSUED DATE	PERMIT TYPE PERMIT SUBTYPE	ADDRESS PARCEL NUMBER	VALUATION TOTAL FEES
APPLIED DATE	STATUS	SUBDIVISION	TOTAL PAID
B2501-069	ACCESSORY STRUCTURES	407 N ARIZONA AVE	\$8,970.00
5/21/2025	COMMERCIAL LESS THAN 200 SQUARE FEET	114-03-042B	\$244.00
1/20/2025	ISSUED	MOELLER ADDITION	\$244.00
Owner Name: Big B Prop Contractor Name: Double			
Number of ACCESS	SORY STRUCTURES/COMMERCIAL	LESS THAN 200 SQUARE FEET Permits:	1
		Valuation:	\$8,970.00
		Fees Charged:	\$244.00
		Fees Paid:	\$244.00
B2503-043	ACCESSORY STRUCTURES	2222 SANDIA DR	\$2,500.00
5/7/2025	RESIDENTIAL LESS THAN 200 SQUARE FEET	116-10-064B	\$261.00
3/13/2025	ISSUED	SUBURBAN ACRES	\$261.00
Owner Name: WILLIAM & Contractor Name: Sheila	& SHEILA HUENINK Huenink - OWNER BUILDER		
B2504-093	ACCESSORY STRUCTURES	3311 ASTER DR	\$5,000.00
5/13/2025	RESIDENTIAL LESS THAN 200 SQUARE FEET	106-08-161	\$130.00
4/24/2025	ISSUED	SANDRETTO HILLS ESTATES PHASE 1	\$130.00
Owner Name: STONE AA Contractor Name: Aaron	. ,		
B2505-099	ACCESSORY STRUCTURES	1730 BOARDWALK AVE	\$5,000.00
5/30/2025	RESIDENTIAL LESS THAN 200 SQUARE FEET	105-09-168	\$130.00
5/22/2025	ISSUED	CLIFF ROSE UNIT 2	\$130.00
Owner Name: STILES MA Contractor Name: Marla			
Number of ACCES	SSORY STRUCTURES/RESIDENTIAL	LESS THAN 200 SQUARE FEET Permits:	3
		Valuation:	\$12,500.00
		Fees Charged:	\$521.00
		Fees Paid:	\$521.00
B2502-150	CERTIFICATE OF OCCUPANCY	6400 LEAR LN	\$0.00
5/1/2025	COMMERCIAL	102-03-068	\$307.00
2/19/2025	FINALED	PRESCOTT REGIONAL AIRPARK & COMM CENTER	\$307.00



**City of Prescott** Date Range Between 5/1/2025 and 6/30/2025

**Owner Name: ARIZONA INDUSTRIAL DEVELOPMENT LLC** Contractor Name: Cavcon Builders, LLC;McCaleb

CITY OF PRESCOTT

contractor Name: Cavcon			
B2503-101	CERTIFICATE OF OCCUPANCY	3021 CENTERPOINTE EAST DR	\$0.00
5/16/2025	COMMERCIAL	103-01-579D	\$258.00
3/25/2025	FINALED	CENTERPOINTE EAST COMMERCE PARK	\$258.00
Owner Name: 3021 CENTE Contractor Name: n/a	ERPOINTE EAST LLC		
B2503-102	CERTIFICATE OF OCCUPANCY	3023 CENTERPOINTE EAST DR	\$0.00
5/16/2025	COMMERCIAL	103-01-579D	\$258.00
3/25/2025	FINALED	CENTERPOINTE EAST COMMERCE PARK	\$258.00
Owner Name: 3021 CENTE Contractor Name: n/a	RPOINTE EAST LLC		
B2504-089	CERTIFICATE OF OCCUPANCY	3112 CLEARWATER DR UNIT A	\$0.00
5/7/2025	COMMERCIAL	106-49-018C	\$258.00
4/24/2025	FINALED	CROSSINGS AT WILLOW CREEK BUSINESS PARK UNIT 4 R	\$258.00
Owner Name: PARK WEST Contractor Name:	PROPERTIES LLC		
B2504-092	CERTIFICATE OF OCCUPANCY	1045 WHIPPLE ST	\$0.00
5/1/2025	COMMERCIAL	115-09-019A	\$258.00
4/24/2025	ISSUED	GARDENLAND TRACT	\$258.00
Owner Name: ADAMS SUS Contractor Name:	SAN E		
B2505-051	CERTIFICATE OF OCCUPANCY	3120 WILLOW CREEK RD UNIT 100	\$0.00
5/29/2025	COMMERCIAL	106-20-426A	\$258.00
5/12/2025	ISSUED	MARKETPLACE AT THE CROSSINGS	\$258.00
Owner Name: DPAAS LLC Contractor Name:			
B2505-052	CERTIFICATE OF OCCUPANCY	2286 CROSSWIND DR	\$0.00
5/28/2025	COMMERCIAL	102-03-014A	\$258.00
5/12/2025	ISSUED	PRESCOTT INDUSTRIAL AIRPARK UNIT 2 REPLAT LOTS 1	\$258.00
Owner Name: ASPEN VALL Contractor Name:	EY PROPERTIES LLC		
B2505-078	CERTIFICATE OF OCCUPANCY	3250 GATEWAY BLVD UNIT 200	\$0.00
	COMMERCIAL		\$258.00

	Permits Issued with Fees and Values	
CITYOF <b>PRESCOTT</b> Everybody's Hometown	<b>City of Prescott</b> Date Range Between 5/1/2025 and 6/30/2025	

5/17/2025

ISSUED

Owner Name: ZL PRESCOTT LLC Contractor Name:

	Number of CERTIFICATE OF OCCUPANCY/COMMERCIAL Permits:		
	Valuation: Fees Charged:		\$0.00
			\$2,113.00
		Fees Paid:	\$2,113.00
B2412-038	COMMERCIAL	6705 GENERATION LN	\$1,530,595.00
5/22/2025	NEW SITE BUILT BUILDING	103-01-839	\$53,931.29
12/10/2024	ISSUED	LIBERATOR COMMERCIAL	\$53,931.29

Owner Name: HARGRAVE 260 LLC Contractor Name: Jebco Construction Companies LLC

	Number of COMMERCIAL/NEW SITE BUILT BUILDING Permits:		1
		Valuation:	\$1,530,595.00
		Fees Charged:	\$53,931.29
		Fees Paid:	\$53,931.29
B2503-047	COMMERCIAL	1901 PRESCOTT LAKES PKWY	\$472,000.00
5/2/2025	TENANT IMPROVEMENT AND REMODEL	106-18-352E	\$3,881.80
3/13/2025	ISSUED		\$3,881.80
wner Name: BASIS SC ontractor Name: Nea			
B2504-002	COMMERCIAL	1320 IRON SPRINGS RD UNIT B	\$12,000.00
5/13/2025	TENANT IMPROVEMENT AND REMODEL	115-05-065R	\$447.98
4/1/2025	ISSUED		\$447.98
wner Name: OASYS II ontractor Name: Laza	NVESTMENTS LLC ros & Son Resurrection Remodeling	LLC	
B2504-007	COMMERCIAL	2575 MELVILLE RD	\$516,000.00
5/19/2025	TENANT IMPROVEMENT AND REMODEL	103-01-191D	\$4,012.40
4/2/2025	ISSUED	PRESCOTT AIRPARK UNIT 1 TRACTS 1- 2	\$4,012.40
wner Name: JACK BE ontractor Name: Bryc	RG FAMILY LIMITED PARTNERSHIP on Corp		
B2504-040	COMMERCIAL	200 E SHELDON ST	\$210,600.00
D2304 040			

Everybody's Hom	1 et duna,	City of Prescott tween 5/1/2025 and 6/30/2025	
4/10/2025	ISSUED		\$1,676.09
Owner Name: NORTHE Contractor Name: Herit	RN AZ HOTEL GROUP LLC tage Roofing Inc		
B2504-090	COMMERCIAL	402 E SHELDON ST	\$19,980.00
5/20/2025	TENANT IMPROVEMENT AND REMODEL	114-02-001A	\$172.25
4/24/2025	ISSUED	MOELLER ADDITION	\$172.25
Owner Name: Bha Inve Contractor Name: Com	stments LLC fort Pro Heating and Cooling Inc		
B2504-108	COMMERCIAL	926 HINMAN ST	\$36,000.00
5/7/2025	TENANT IMPROVEMENT AND REMODEL	115-09-038B	\$244.13
4/29/2025	ISSUED		\$244.13
Owner Name: PRESCOT Contractor Name: Com	T SCHOOL DIST #1 mercial Plumbing of Prescott LLC		
B2505-025	COMMERCIAL	201 S MONTEZUMA ST	\$10,000.00
5/30/2025	TENANT IMPROVEMENT AND REMODEL	109-02-072	\$286.25
5/6/2025	ISSUED	PRESCOTT ORIGINAL TOWNSITE	\$286.25
Owner Name: City of Pr Contractor Name: Ridg			
B2505-032	COMMERCIAL	1131 COUNTRY CLUB DR UNIT SANDY COVE	\$150,000.00
5/28/2025	TENANT IMPROVEMENT AND REMODEL	108-09-086	\$1,212.50
5/7/2025	ISSUED		\$1,212.50
Owner Name: DIOCESE Contractor Name: Chap	OF ARIZONA INC pel Rock Camp and Conference Cent	er	
B2505-053	COMMERCIAL	300 S GRANITE ST	\$250,000.00
5/16/2025	TENANT IMPROVEMENT AND REMODEL	109-02-037	\$179.00
5/12/2025	ISSUED	PRESCOTT ORIGINAL TOWNSITE	\$179.00
	Unified School District #1 ert E Porter Construction Co Inc		
N	umber of COMMERCIAL/TENANT IN	<b>MPROVEMENT AND REMODEL Permits:</b>	9

9	Number of COMMERCIAL/TENANT IMPROVEMENT AND REMODEL Permits:			
\$1,676,580.00	Valuation:			
\$12,112.40	Fees Charged:			
\$12,112.40	Fees Paid:			
\$32,000.00	475 EZ ST	DEMOLITION	B2503-121	

ITY OF PRES	Permits Issu			
City of PrescottEverybody's HometownCity of PrescottDate Range Between 5/1/2025 and 6/30/2025				
5/1/2025	COMMERCIAL	114-01-037	\$309.80	
3/31/2025	FINALED	6TH STREET	\$309.80	
Owner Name: CORNERS Contractor Name: Alpha				
B2505-001	DEMOLITION	840 RODEO DR UNIT D	\$2,500.00	
5/28/2025	COMMERCIAL	111-11-148N	\$179.00	
5/1/2025	ISSUED	DOUGHERTY PARK	\$179.00	
Owner Name: CITY OF P Contractor Name: Jebco	RESCOTT Construction Companies LLC			
	Number o	of DEMOLITION/COMMERCIAL Permits:	2	
		Valuation:	\$34,500.00	
		Fees Charged:	\$488.80	
		Fees Paid:	\$488.80	
B2407-060	DEMOLITION	716 DAMERON DR	\$1,000.00	
5/5/2025	RESIDENTIAL	113-05-113	\$172.00	
7/10/2024	RESIDENTIAL ISSUED	113-05-113 DAMERON TRACT	\$172.00 \$172.00	
	ISSUED rias- Owner Builder	DAMERON TRACT	\$172.00	
7/10/2024 Dwner Name: Roy Frias	ISSUED rias- Owner Builder	DAMERON TRACT of DEMOLITION/RESIDENTIAL Permits:	\$172.00 <b>1</b>	
7/10/2024 Dwner Name: Roy Frias	ISSUED rias- Owner Builder	DAMERON TRACT of DEMOLITION/RESIDENTIAL Permits: Valuation:	\$172.00 1 \$1,000.00	
7/10/2024 Dwner Name: Roy Frias	ISSUED rias- Owner Builder	DAMERON TRACT of DEMOLITION/RESIDENTIAL Permits:	\$172.00 <b>1</b>	
7/10/2024 Dwner Name: Roy Frias	ISSUED rias- Owner Builder	DAMERON TRACT of DEMOLITION/RESIDENTIAL Permits: Valuation: Fees Charged:	\$172.00 1 \$1,000.00 \$172.00	
7/10/2024 Dwner Name: Roy Frias Contractor Name: Roy F	ISSUED rias- Owner Builder Number	DAMERON TRACT of DEMOLITION/RESIDENTIAL Permits: Valuation: Fees Charged: Fees Paid:	\$172.00 1 \$1,000.00 \$172.00 \$172.00	
7/10/2024 Dwner Name: Roy Frias Contractor Name: Roy F B2504-094	ISSUED rias- Owner Builder Number ELECTRICAL ONLY	DAMERON TRACT of DEMOLITION/RESIDENTIAL Permits: Valuation: Fees Charged: Fees Paid: 1003 WILLOW CREEK RD	\$172.00 1 \$1,000.00 \$172.00 \$172.00 \$30,000.00	
7/10/2024 Dwner Name: Roy Frias Contractor Name: Roy F B2504-094 5/7/2025 4/24/2025	ISSUED rias- Owner Builder Number ELECTRICAL ONLY ADD CIRCUITS OR OUTLETS ISSUED YAVAPAI HOSPITAL DISTRICT	DAMERON TRACT of DEMOLITION/RESIDENTIAL Permits: Valuation: Fees Charged: Fees Paid: 1003 WILLOW CREEK RD	\$172.00 1 \$1,000.00 \$172.00 \$172.00 \$30,000.00 \$294.50	
7/10/2024 Dwner Name: Roy Frias Contractor Name: Roy F B2504-094 5/7/2025 4/24/2025 Dwner Name: CENTRAL	ISSUED rias- Owner Builder Number ELECTRICAL ONLY ADD CIRCUITS OR OUTLETS ISSUED YAVAPAI HOSPITAL DISTRICT	DAMERON TRACT of DEMOLITION/RESIDENTIAL Permits: Valuation: Fees Charged: Fees Paid: 1003 WILLOW CREEK RD	\$172.00 1 \$1,000.00 \$172.00 \$172.00 \$30,000.00 \$294.50	
7/10/2024 Dwner Name: Roy Frias Contractor Name: Roy F B2504-094 5/7/2025 4/24/2025 Dwner Name: CENTRAL Contractor Name: Delta	ISSUED rias- Owner Builder Number ELECTRICAL ONLY ADD CIRCUITS OR OUTLETS ISSUED YAVAPAI HOSPITAL DISTRICT Diversified	DAMERON TRACT of DEMOLITION/RESIDENTIAL Permits: Valuation: Fees Charged: Fees Paid: 1003 WILLOW CREEK RD 116-19-004H	\$172.00 1 \$1,000.00 \$172.00 \$172.00 \$30,000.00 \$294.50 \$294.50	
7/10/2024 Dwner Name: Roy Frias Contractor Name: Roy F B2504-094 5/7/2025 4/24/2025 Dwner Name: CENTRAL Contractor Name: Delta B2505-046	ISSUED rias- Owner Builder Number ELECTRICAL ONLY ADD CIRCUITS OR OUTLETS ISSUED YAVAPAI HOSPITAL DISTRICT Diversified ELECTRICAL ONLY	DAMERON TRACT of DEMOLITION/RESIDENTIAL Permits: Valuation: Fees Charged: Fees Paid: 1003 WILLOW CREEK RD 116-19-004H 1391 LONE ELK TRL	\$172.00 1 \$1,000.00 \$172.00 \$172.00 \$30,000.00 \$294.50 \$294.50 \$294.50 \$294.50	
7/10/2024 Dwner Name: Roy Frias Contractor Name: Roy F B2504-094 5/7/2025 4/24/2025 Dwner Name: CENTRAL Contractor Name: Delta B2505-046 5/21/2025	ISSUED rias- Owner Builder Number ELECTRICAL ONLY ADD CIRCUITS OR OUTLETS ISSUED YAVAPAI HOSPITAL DISTRICT Diversified ELECTRICAL ONLY ADD CIRCUITS OR OUTLETS FINALED	DAMERON TRACT of DEMOLITION/RESIDENTIAL Permits: Valuation: Fees Charged: Fees Paid: 1003 WILLOW CREEK RD 116-19-004H 1391 LONE ELK TRL 102-04-065 ANTELOPE CROSSING PHASE 1 FIRST REVISION LOTS 1-9, 113-124, 127-174,	\$172.00 1 \$1,000.00 \$172.00 \$30,000.00 \$294.50 \$294.50 \$294.50 \$294.50 \$294.50 \$294.50	
7/10/2024 Dwner Name: Roy Frias Contractor Name: Roy F B2504-094 5/7/2025 4/24/2025 Dwner Name: CENTRAL Contractor Name: Delta B2505-046 5/21/2025 5/9/2025	ISSUED rias- Owner Builder Number ELECTRICAL ONLY ADD CIRCUITS OR OUTLETS ISSUED YAVAPAI HOSPITAL DISTRICT Diversified ELECTRICAL ONLY ADD CIRCUITS OR OUTLETS FINALED	DAMERON TRACT of DEMOLITION/RESIDENTIAL Permits: Valuation: Fees Charged: Fees Paid: 1003 WILLOW CREEK RD 116-19-004H 1391 LONE ELK TRL 102-04-065 ANTELOPE CROSSING PHASE 1 FIRST REVISION LOTS 1-9, 113-124, 127-174,	\$172.00 1 \$1,000.00 \$172.00 \$30,000.00 \$294.50 \$294.50 \$294.50 \$294.50 \$294.50 \$294.50	
7/10/2024 Dwner Name: Roy Frias Contractor Name: Roy F B2504-094 5/7/2025 4/24/2025 Dwner Name: CENTRAL Contractor Name: Delta B2505-046 5/21/2025 5/9/2025	ISSUED rias- Owner Builder Number ELECTRICAL ONLY ADD CIRCUITS OR OUTLETS ISSUED YAVAPAI HOSPITAL DISTRICT Diversified ELECTRICAL ONLY ADD CIRCUITS OR OUTLETS FINALED I F REVOCABLE TRUST Electric LLC	DAMERON TRACT of DEMOLITION/RESIDENTIAL Permits: Valuation: Pees Charged: Fees Paid: 1003 WILLOW CREEK RD 116-19-004H 1391 LONE ELK TRL 102-04-065 ANTELOPE CROSSING PHASE 1 FIRST REVISION LOTS 1-9, 113-124, 127-174, TRACTS A, B, H, J, K AND L	\$172.00 1 \$1,000.00 \$172.00 \$30,000.00 \$294.50 \$294.50 \$294.50 \$294.50 \$1,237.00 \$1,72.00 \$172.00	



**City of Prescott** Date Range Between 5/1/2025 and 6/30/2025

Owner Name: JONES ROBERT J & KRISTI R TRUST Contractor Name: Arnolds Electric LLC

	Number of ELECTRICAL ONLY/A	DD CIRCUITS OR OUTLETS Permits:	3
		Valuation:	\$33,737.00
		Fees Charged:	\$638.50
		Fees Paid:	\$638.50
B2505-067	ELECTRICAL ONLY	423 PARK AVE	\$2,200.00
5/23/2025	ELECTRICAL REPAIR OR REPLACE	109-08-027D	\$172.00
5/14/2025	ISSUED	SUNNYSLOPE ADDITION	\$172.00
	URTIS & CHLOE GRACE (RS) cona Lights Electric LLC		
B2505-077	ELECTRICAL ONLY	615 W ROSSER ST	\$1,000.00
5/23/2025	ELECTRICAL REPAIR OR REPLACE	116-17-078	\$172.00
5/16/2025	ISSUED	PRESCOTT HEIGHTS 2ND	\$172.00
Owner Name: CHANTL Contractor Name: Jane	ER EDMUNDO & JANEL RS el Chantler		
	Number of ELECTRICAL ONLY/ELECTR	RICAL REPAIR OR REPLACE Permits:	2
		Valuation:	\$3,200.00
		Fees Charged:	\$344.00
		Fees Paid:	\$344.00
B2504-014	ELECTRICAL ONLY	1150 DIXON DR	\$4,200.00
5/19/2025	NEW SERVICE ENTRANCE UPGRADE UP TO 200 AMPS	108-12-014F	\$172.00
4/4/2025	ISSUED	DIXON TRACT	\$172.00
Owner Name: WILLIAN Contractor Name: Mo	MS DAWSON R & HALEY R (RS) rrell Electric		
B2505-049	ELECTRICAL ONLY	885 GAIL GARDNER WAY	\$1,800.00
5/20/2025	NEW SERVICE ENTRANCE UPGRADE UP TO 200 AMPS	115-08-037	\$172.00
5/12/2025	ISSUED		\$172.00
Owner Name: REMLIN Contractor Name: Jam	-		
Number of ELECT	RICAL ONLY/NEW SERVICE ENTRANCE UI	PGRADE UP TO 200 AMPS Permits:	2
		Valuation:	\$6,000.00
		Fees Charged:	\$344.00
		Fees Paid:	\$344.00

CITY of PRESCOTT Everybody's Hometown Date Range Between 5/1/2025 and 6/30/2025			
5/14/2025	PHOTOVOLTAIC OR SOLAR	113-14-070B	\$177.91
2/3/2025	ISSUED	PRESCOTT CITY SUBSTATION 2ND REPLAT LOT 2A	\$177.91
Owner Name: PRESCOT Contractor Name: Pur S			
B2504-077	ELECTRICAL ONLY	3766 BLAZING ORE TRL	\$14,800.00
5/2/2025	PHOTOVOLTAIC OR SOLAR	103-69-643	\$178.22
4/23/2025	ISSUED	GRANITE DELLS ESTATES PHASE 3C	\$178.22
	RHOTON INVESTMENTS LLC DBA tt Rhoton Investments LLC		
B2504-081	ELECTRICAL ONLY	5632 MERIDIAN CT	\$14,800.00
5/6/2025	PHOTOVOLTAIC OR SOLAR	106-04-020	\$178.22
4/23/2025	ISSUED	HIDDEN HILLS PHASE 1A & 1B	\$178.22
	RHOTON INVESTMENTS LLC tt Rhoton Investments LLC		
B2504-103	ELECTRICAL ONLY	3757 BLAZING ORE TRL	\$14,800.00
5/14/2025	PHOTOVOLTAIC OR SOLAR	103-69-640	\$113.22
4/28/2025	ISSUED	GRANITE DELLS ESTATES PHASE 3C	\$113.22
	RHOTON INVESTMENTS LLC tt Rhoton Investments LLC		
B2505-029	ELECTRICAL ONLY	542 LOTUS CT	\$5,187.50
	PHOTOVOLTAIC OR SOLAR	103-19-044	\$172.00
5/14/2025			
5/14/2025 5/7/2025	ISSUED	YAVAPAI HILLS UNIT 3	\$172.00
5/7/2025	ISSUED IM J REVOCABLE TRUST	YAVAPAI HILLS UNIT 3	\$172.00
5/7/2025 Dwner Name: JENSEN K	ISSUED IM J REVOCABLE TRUST	YAVAPAI HILLS UNIT 3 3704 BLAZING ORE TRL	\$172.00 \$14,800.00
5/7/2025 Dwner Name: JENSEN K Contractor Name: Capit	ISSUED IM J REVOCABLE TRUST al Energy LLC		
5/7/2025 Owner Name: JENSEN K Contractor Name: Capit B2505-057	ISSUED IM J REVOCABLE TRUST al Energy LLC ELECTRICAL ONLY	3704 BLAZING ORE TRL	\$14,800.00
5/7/2025 Owner Name: JENSEN K Contractor Name: Capit B2505-057 5/27/2025 5/14/2025 Owner Name: ABBOTT-	ISSUED IM J REVOCABLE TRUST al Energy LLC ELECTRICAL ONLY PHOTOVOLTAIC OR SOLAR	3704 BLAZING ORE TRL 103-04-600	\$14,800.00 \$178.22
5/7/2025 Owner Name: JENSEN K Contractor Name: Capit B2505-057 5/27/2025 5/14/2025 Owner Name: ABBOTT-	ISSUED IM J REVOCABLE TRUST al Energy LLC ELECTRICAL ONLY PHOTOVOLTAIC OR SOLAR ISSUED RHOTON INVESTMENTS LLC	3704 BLAZING ORE TRL 103-04-600	\$14,800.00 \$178.22
5/7/2025 Owner Name: JENSEN K Contractor Name: Capit B2505-057 5/27/2025 5/14/2025 Owner Name: ABBOTT-I Contractor Name: Abbo	ISSUED IM J REVOCABLE TRUST al Energy LLC ELECTRICAL ONLY PHOTOVOLTAIC OR SOLAR ISSUED RHOTON INVESTMENTS LLC tt Rhoton Investments LLC	3704 BLAZING ORE TRL 103-04-600 GRANITE DELLS ESTATES PHASE 5	\$14,800.00 \$178.22 \$178.22
5/7/2025 Owner Name: JENSEN K Contractor Name: Capit B2505-057 5/27/2025 5/14/2025 Owner Name: ABBOTT-I Contractor Name: Abbo	ISSUED IM J REVOCABLE TRUST al Energy LLC ELECTRICAL ONLY PHOTOVOLTAIC OR SOLAR ISSUED RHOTON INVESTMENTS LLC tt Rhoton Investments LLC ELECTRICAL ONLY	3704 BLAZING ORE TRL 103-04-600 GRANITE DELLS ESTATES PHASE 5 5110 ROCK SPIRE CT	\$14,800.00 \$178.22 \$178.22 \$178.22 \$14,800.00
5/7/2025 Owner Name: JENSEN K Contractor Name: Capit B2505-057 5/27/2025 5/14/2025 Owner Name: ABBOTT-I Contractor Name: Abbo B2505-058 5/27/2025 5/14/2025 Owner Name: ABBOTT-I	ISSUED IM J REVOCABLE TRUST al Energy LLC ELECTRICAL ONLY PHOTOVOLTAIC OR SOLAR ISSUED RHOTON INVESTMENTS LLC tt Rhoton Investments LLC ELECTRICAL ONLY PHOTOVOLTAIC OR SOLAR	3704 BLAZING ORE TRL 103-04-600 GRANITE DELLS ESTATES PHASE 5 5110 ROCK SPIRE CT 103-04-596	\$14,800.00 \$178.22 \$178.22 \$178.22 \$14,800.00 \$178.22
5/7/2025 Owner Name: JENSEN K Contractor Name: Capit B2505-057 5/27/2025 5/14/2025 Owner Name: ABBOTT-I Contractor Name: Abbo B2505-058 5/27/2025 5/14/2025 Owner Name: ABBOTT-I	ISSUED IM J REVOCABLE TRUST al Energy LLC ELECTRICAL ONLY PHOTOVOLTAIC OR SOLAR ISSUED RHOTON INVESTMENTS LLC ELECTRICAL ONLY PHOTOVOLTAIC OR SOLAR ISSUED RHOTON INVESTMENTS LLC	3704 BLAZING ORE TRL 103-04-600 GRANITE DELLS ESTATES PHASE 5 5110 ROCK SPIRE CT 103-04-596	\$14,800.00 \$178.22 \$178.22 \$178.22 \$14,800.00 \$178.22

	Permits Issued with Fees and Values	
CITYOF <b>PRESCOTT</b> Everybody's Hometown	<b>City of Prescott</b> Date Range Between 5/1/2025 and 6/30/2025	

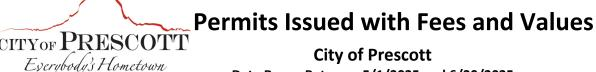
5/14/2025	ISSUED	GRANITE DELLS ESTATES PHASE 5	\$178.22
	RHOTON INVESTMENTS LLC tt Rhoton Investments LLC		
B2505-060	ELECTRICAL ONLY	1535 MARVIN GARDENS LN	\$12,968.75
5/28/2025	PHOTOVOLTAIC OR SOLAR	105-09-076	\$172.00
5/14/2025	ISSUED	CLIFF ROSE UNIT 1	\$172.00
Owner Name: STUDDAR Contractor Name: Capit	RD RICHARD C & KAREN C JT al Energy LLC		
B2505-070	ELECTRICAL ONLY	5624 MERIDIAN CT	\$14,800.00
5/29/2025	PHOTOVOLTAIC OR SOLAR	106-04-022	\$178.22
5/15/2025	ISSUED	HIDDEN HILLS PHASE 1A & 1B	\$178.22

Owner Name: ABBOTT-RHOTON INVESTMENTS LLC Contractor Name: Abbott Rhoton Investments LLC

	Number of ELECTRICAL ONLY/PHOTOVOLTAIC OR SOLAR Permits:		
	Valuation:		
	Fees Charged:		\$1,704.45
		Fees Paid:	\$1,704.45
FEMA2505-002	FEMA FLOOD ZONE	248 S VIRGINIA ST	\$276,512.00
5/5/2025	GENERAL USE	110-01-080	\$3,670.89
5/13/2025	IN REVIEW	EAST PRESCOTT ADD	\$3,670.89

Owner Name: ZORICH ROBERT Contractor Name: Robert Zorich- OWNER BUILDER

	Number of FEMA	A FLOOD ZONE/GENERAL USE Permits:	1 \$276,512.00 \$3,670.89 \$3,670.89
		Valuation:	
		Fees Charged:	
		Fees Paid:	
B2504-107	FENCES AND WALLS	218 N CORTEZ ST	\$100.00
5/14/2025	FENCE 6FT AND UNDER COMMERCIAL OR MULTIFAMILY	113-15-069A	\$179.00
4/29/2025	ISSUED	PRESCOTT ORIGINAL TOWNSITE BLOCK 2 REPLAT LOTS 9AR, 9BR, 11 & 13	\$179.00
ner Name: CRYPTA tractor Name: Mat			
B2505-045	FENCES AND WALLS	5416 SIDE RD	\$91.00
5/27/2025	FENCE 6FT AND UNDER COMMERCIAL OR MULTIFAMILY	103-01-038	\$179.00



Date Range Between 5/1/2025 and 6/30/2025

ser good ys r comee

5/9/2025

ISSUED

\$179.00

Owner Name: DEO IUVANTE LLC Contractor Name: Harper and Son Development Inc

Number of FENCES	Number of FENCES AND WALLS/FENCE 6FT AND UNDER COMMERCIAL OR MULTIFAMILY Permits:		2	
		Valuation:	\$191.00	
		Fees Charged:	\$358.00	
		Fees Paid:	\$358.00	
B2504-060	FENCES AND WALLS	534 LINCOLN AVE	\$2,000.00	
5/7/2025	FENCE 6FT AND UNDER RESIDENTIAL	113-08-100	\$130.00	
4/17/2025	ISSUED	HOME ACRE TRACT	\$130.00	
wner Name: Jason Mazzoi ontractor Name: Jason Ma				
B2505-073	FENCES AND WALLS	3313 WILLOW BUTTE CIR	\$8,000.00	
5/27/2025	FENCE 6FT AND UNDER RESIDENTIAL	103-69-446	\$130.00	
5/15/2025	ISSUED	GRANITE DELLS ESTATES PHASE 3B	\$130.00	

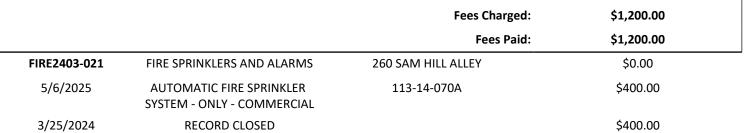
	Valuation:	\$10,000.00	
		<i><b>↓⊥0)000100</b></i>	
	Fees Charged:	\$260.00	
	Fees Paid:	\$260.00	
ES AND WALLS	6051 JENNA LN	\$22,126.00	
IG WALL OVER 32 INCHES	102-05-101	\$348.40	
ISSUED		\$348.40	
	IG WALL OVER 32 INCHES ISSUED	Fees Paid: ES AND WALLS 6051 JENNA LN IG WALL OVER 32 102-05-101 INCHES	Fees Paid:         \$260.00           ES AND WALLS         6051 JENNA LN         \$22,126.00           IG WALL OVER 32         102-05-101         \$348.40           INCHES         ISSUED         \$348.40

Owner Name: DEEP WELL RANCH PROPERTY OWNERS ASSOCIATION Contractor Name: REI Construction

Number of FENCES AND WALLS/RETAINING WALL OVER 32 INCHES Permits:			1
		Valuation:	\$22,126.00
		Fees Charged:	\$348.40
		Fees Paid:	\$348.40
FIRE2411-009	FIRE SPRINKLERS AND ALARMS	3221 TOWER RD	\$10,000.00
5/19/2025	AUTOMATIC FIRE SPRINKLER AND ALARM SYSTEM - COMMERCIAL	106-08-016	\$375.00



UTY of PRES Everybody's Hom	etaum.	ity of Prescott ween 5/1/2025 and 6/30/2025	
11/8/2024	RECORD CLOSED	SANDRETTO HILLS PHASE 1	\$375.00
Owner Name: 3221 TO Contractor Name:	WER DRIVE LLC		
FIRE2412-002	FIRE SPRINKLERS AND ALARMS	132 E SOARING AVE	\$7,000.00
5/13/2025	AUTOMATIC FIRE SPRINKLER AND ALARM SYSTEM - COMMERCIAL	105-08-344	\$225.00
12/2/2024	RECORD CLOSED	ESTANCIA DE PRESCOTT PHASE 2	\$225.00
Owner Name: ACTIVE B Contractor Name:	UILDERS LLC		
FIRE2412-022	FIRE SPRINKLERS AND ALARMS	5624 MERIDIAN CT	\$4,820.00
5/8/2025	AUTOMATIC FIRE SPRINKLER AND ALARM SYSTEM - COMMERCIAL	106-04-022	\$225.00
12/21/2024	RECORD CLOSED	HIDDEN HILLS PHASE 1A & 1B	\$225.00
Owner Name: ABBOTT- Contractor Name:	RHOTON INVESTMENTS LLC		
FIRE2504-030	FIRE SPRINKLERS AND ALARMS	5638 MERIDIAN CT	\$4,820.00
5/29/2025	AUTOMATIC FIRE SPRINKLER AND ALARM SYSTEM - COMMERCIAL	106-04-019	\$225.00
4/17/2025	RECORD CLOSED	HIDDEN HILLS PHASE 1A & 1B	\$225.00
Owner Name: ABBOTT- Contractor Name:	RHOTON INVESTMENTS LLC		
FIRE2505-001	FIRE SPRINKLERS AND ALARMS	1026 SPIRE DR	\$2,800.00
5/12/2025	AUTOMATIC FIRE SPRINKLER AND ALARM SYSTEM - COMMERCIAL	106-08-087A	\$150.00
5/1/2025	RECORD CLOSED	SANDRETTO HILLS PHASE 2 REPLAT LOT 17	\$150.00
Owner Name: DOLCE Cl Contractor Name:	HINO VALLEY HOLDINGS LLC		
Number of FIRE SPRIN	KLERS AND ALARMS/AUTOMATIC F	IRE SPRINKLER AND ALARM SYSTEM - COMMERCIAL Permits:	5
		Valuation:	\$29,440.00
		Face Chaused	ć1 200 00





City of Prescott

CITYOF PRESCOTT Eserybody's Hometown

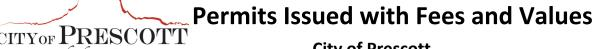
Date Range Between 5/1/2025 and 6/30/2025

Owner Name: HONEY BADGER PROPERTIES LLC UI &
Contractor Name:

FIRE2502-023	FIRE SPRINKLERS AND ALARMS	2455 RUGER RD	\$0.00
5/28/2025	AUTOMATIC FIRE SPRINKLER SYSTEM - ONLY - COMMERCIAL	102-02-006G	\$450.00
2/24/2025	RECORD CLOSED		\$450.00
Owner Name: CITY OF P Contractor Name:	RESCOTT		
FIRE2503-013	FIRE SPRINKLERS AND ALARMS	3128 WILLOW CREEK RD	\$0.00
5/21/2025	AUTOMATIC FIRE SPRINKLER SYSTEM - ONLY - COMMERCIAL	106-20-423	\$470.00
3/14/2025	RECORD CLOSED	MARKETPLACE AT THE CROSSINGS	\$470.00
Owner Name: STORE MA Contractor Name:	ASTER FUNDING XXI LLC		
FIRE2503-026	FIRE SPRINKLERS AND ALARMS	6601 INTER CAL WAY	\$0.00
5/16/2025	AUTOMATIC FIRE SPRINKLER SYSTEM - ONLY - COMMERCIAL	103-50-054D	\$407.50
3/25/2025	RECORD CLOSED	PRESCOTT AIRPARK UNIT 9 1ST REPLAT LOTS 67-68	\$407.50
Owner Name: CJSI LLC Contractor Name:			
FIRE2505-002	FIRE SPRINKLERS AND ALARMS	1003 WILLOW CREEK RD	\$0.00
5/16/2025	AUTOMATIC FIRE SPRINKLER SYSTEM - ONLY - COMMERCIAL	116-19-004H	\$225.00
5/1/2025	RECORD CLOSED		\$225.00
Owner Name: CENTRAL Contractor Name:	YAVAPAI HOSPITAL DISTRICT		
Number of FIRE S	SPRINKLERS AND ALARMS/AUTOMA	ATIC FIRE SPRINKLER SYSTEM - ONLY - COMMERCIAL Permits:	5
		Valuation:	\$0.00
		Fees Charged:	\$1,952.50
		Fees Paid:	\$1,952.50
FIRE2206-005	FIRE SPRINKLERS AND ALARMS	125 ROTONDA WAY	\$1,500.00
5/2/2025	AUTOMATIC FIRE SPRINKLER SYSTEM - RESIDENTIAL	105-08-378	\$225.00
6/6/2022	RECORD CLOSED	ESTANCIA DE PRESCOTT PHASE 2	\$225.00
Owner Name: STERLING Contractor Name:	BUILDERS LLC		
FIRE2411-005	FIRE SPRINKLERS AND ALARMS	218 SUMMIT POINTE DR	\$0.00

TYOF <b>PRES</b> Everybody's Hom	etaum.	ity of Prescott ween 5/1/2025 and 6/30/2025	
5/27/2025	AUTOMATIC FIRE SPRINKLER SYSTEM - RESIDENTIAL	109-16-032	\$225.00
11/4/2024	RECORD CLOSED	SUMMIT POINTE BY CRYSTAL CREEK AMENDED	\$225.00
Dwner Name: MURMAI Contractor Name:	N PATRICIO TOMAS & KAREN LYNN .	JT	
FIRE2411-006	FIRE SPRINKLERS AND ALARMS	218 SUMMIT POINTE DR	\$0.00
5/27/2025	AUTOMATIC FIRE SPRINKLER SYSTEM - RESIDENTIAL	109-16-032	\$225.00
11/4/2024	RECORD CLOSED	SUMMIT POINTE BY CRYSTAL CREEK AMENDED	\$225.00
Dwner Name: MURMAI Contractor Name:	N PATRICIO TOMAS & KAREN LYNN .	JT	
FIRE2412-005	FIRE SPRINKLERS AND ALARMS	340 RAOUL LN	\$0.00
5/16/2025	AUTOMATIC FIRE SPRINKLER SYSTEM - RESIDENTIAL	109-15-020D	\$225.00
12/2/2024	RECORD CLOSED		\$225.00
Dwner Name: THAN MC Contractor Name:	DRE LLC		
FIRE2502-017	FIRE SPRINKLERS AND ALARMS	5108 IRON STONE WAY	\$0.00
5/1/2025	AUTOMATIC FIRE SPRINKLER SYSTEM - RESIDENTIAL	103-04-567	\$225.00
2/18/2025	RECORD CLOSED	GRANITE DELLS ESTATES PHASE 5	\$225.00
Dwner Name: SCHMUC Contractor Name:	KER BRAD S &		
FIRE2504-015	FIRE SPRINKLERS AND ALARMS	562 GOLDEN HAWK DR	\$7,500.00
5/27/2025	AUTOMATIC FIRE SPRINKLER SYSTEM - RESIDENTIAL	106-45-074	\$225.00
4/15/2025	RECORD CLOSED	VIEW POINT (PRESCOTT)	\$225.00
Dwner Name: ARCEO G Contractor Name:	LORIA F (BD)		
FIRE2504-032	FIRE SPRINKLERS AND ALARMS	5231 STACKING STONE TRL	\$0.00
5/16/2025	AUTOMATIC FIRE SPRINKLER SYSTEM - RESIDENTIAL	103-69-522	\$225.00
4/28/2025	RECORD CLOSED	GRANITE DELLS ESTATES PHASE 3B	\$225.00
Owner Name: WYMORE Contractor Name:	E JOHN D REVOCABLE TRUST		
Number of FIRE SPRIN	KLERS AND ALARMS/AUTOMATIC F	IRE SPRINKLER SYSTEM - RESIDENTIAL Permits:	7
		Valuation:	\$9,000.00





**City of Prescott** Date Range Between 5/1/2025 and 6/30/2025

		Fees Charged:	\$1,575.00
		Fees Paid:	\$1,575.00
FIRE2504-019	FIRE SPRINKLERS AND ALARMS	3128 WILLOW CREEK RD	\$1,500.00
5/13/2025	FIRE ALARM AND DETECTION SYSTEM - ONLY - COMMERCIAL	106-20-423	\$469.33
4/15/2025	RECORD CLOSED	MARKETPLACE AT THE CROSSINGS	\$469.33
Owner Name: STORE N Contractor Name:	IASTER FUNDING XXI LLC		
FIRE2504-029	FIRE SPRINKLERS AND ALARMS	1003 WILLOW CREEK RD	\$47,237.51
5/28/2025	FIRE ALARM AND DETECTION SYSTEM - ONLY - COMMERCIAL	116-19-004H	\$225.00
4/17/2025	RECORD CLOSED		\$225.00
Owner Name: CENTRAL Contractor Name:	YAVAPAI HOSPITAL DISTRICT		
FIRE2505-020	FIRE SPRINKLERS AND ALARMS	2455 RUGER RD	\$1,500.00
5/28/2025	FIRE ALARM AND DETECTION SYSTEM - ONLY - COMMERCIAL	102-02-006G	\$450.00
5/22/2025	RECORD CLOSED		\$450.00
Owner Name: CITY OF I Contractor Name:	PRESCOTT		
Number of FIRE	SPRINKLERS AND ALARMS/FIRE ALAF	RM AND DETECTION SYSTEM - ONLY - COMMERCIAL Permits:	3
		Valuation:	\$50,237.51
		Fees Charged:	\$1,144.33
		Fees Paid:	\$1,144.33
FIRE2504-035	FIREWORKS AND PYROTECHNICS DISPLAY COMMERCIAL ONLY	1050 RUTH ST	\$1,020.00
5/27/2025	Unassigned	116-19-001N	\$300.00
4/30/2025	ISSUED		\$300.00
Owner Name: SCHOOL Contractor Name: Firev	DISTRICT NO 1 vorks Productions of Arizona		
Number of FIREWORK	S AND PYROTECHNICS DISPLAY CON	IMERCIAL ONLY/Unassigned Permits:	1
		Valuation:	\$1,020.00
		Fees Charged:	\$300.00
		Fees Paid:	\$300.00
ENG2501-022	GRADING AND DRAINAGE ONLY	1853 N STATE ROUTE 89	\$1,118,449.00

5/6/2025

SINGLE SITE COMMERCIAL

105-04-011J

13 of 43



\$17,756.16

TYOF PRES		ty of Prescott	
Everybody's Hon	1 Ptaliku.	ween 5/1/2025 and 6/30/2025	
1/27/2025	ISSUED		\$17,756.16
ner Name: RIPARIAI ntractor Name: RIPA			
ENG2503-010	GRADING AND DRAINAGE ONLY	2060 GOLF CLUB LN	\$117,580.00
5/13/2025	SINGLE SITE COMMERCIAL	108-19-348	\$6,420.27
3/21/2025	ISSUED	CANYON RIDGE AT HASSAYAMPA REPLAT LOT P	\$6,420.27
vner Name: CAPITAL ntractor Name: CAPI	CANYON CLUB LLC TAL CANYON CLUB LLC		
Numb	er of GRADING AND DRAINAGE ONL	Y/SINGLE SITE COMMERCIAL Permits:	2
		Valuation:	\$1,236,029.00
		Fees Charged:	\$24,176.43
		Fees Paid:	\$24,176.43
ENG2401-003	GRADING AND DRAINAGE ONLY	2168 SERENITY WAY	\$75,000.00
5/13/2025	SINGLE SITE RESIDENTIAL	115-10-163	\$458.59
1/3/2024	ISSUED	FOREST TRAILS UNIT 4 PHASE 5	\$458.59
1, 3, 2024		AMENDED	J-J0.JJ
	INVESTMENTS III LLC		÷-00.55
vner Name: CAPTIVA	INVESTMENTS III LLC		\$60,000.00
vner Name: CAPTIVA ntractor Name: Pehl	INVESTMENTS III LLC Contracting Inc	AMENDED	
vner Name: CAPTIVA ntractor Name: Pehl ENG2410-012	INVESTMENTS III LLC Contracting Inc GRADING AND DRAINAGE ONLY	AMENDED 1775 ROCKING HORSE	\$60,000.00
vner Name: CAPTIVA ntractor Name: Pehl ENG2410-012 5/16/2025 10/12/2024	INVESTMENTS III LLC Contracting Inc GRADING AND DRAINAGE ONLY SINGLE SITE RESIDENTIAL ISSUED OOD LEIF & MIRELA RS	AMENDED 1775 ROCKING HORSE 100-23-131 KINGSWOOD ESTATES UNITS 4 & 5	\$60,000.00 \$338.55
vner Name: CAPTIVA ntractor Name: Pehl ENG2410-012 5/16/2025 10/12/2024 vner Name: HAZLEW	INVESTMENTS III LLC Contracting Inc GRADING AND DRAINAGE ONLY SINGLE SITE RESIDENTIAL ISSUED OOD LEIF & MIRELA RS	AMENDED 1775 ROCKING HORSE 100-23-131 KINGSWOOD ESTATES UNITS 4 & 5	\$60,000.00 \$338.55
vner Name: CAPTIVA ntractor Name: Pehl ENG2410-012 5/16/2025 10/12/2024 vner Name: HAZLEW ntractor Name: Pehl	INVESTMENTS III LLC Contracting Inc GRADING AND DRAINAGE ONLY SINGLE SITE RESIDENTIAL ISSUED OOD LEIF & MIRELA RS Contracting Inc	AMENDED 1775 ROCKING HORSE 100-23-131 KINGSWOOD ESTATES UNITS 4 & 5 REPLAT 1	\$60,000.00 \$338.55 \$338.55
vner Name: CAPTIVA ntractor Name: Pehl ENG2410-012 5/16/2025 10/12/2024 vner Name: HAZLEW ntractor Name: Pehl ENG2412-033	INVESTMENTS III LLC Contracting Inc GRADING AND DRAINAGE ONLY SINGLE SITE RESIDENTIAL ISSUED OOD LEIF & MIRELA RS Contracting Inc GRADING AND DRAINAGE ONLY	AMENDED 1775 ROCKING HORSE 100-23-131 KINGSWOOD ESTATES UNITS 4 & 5 REPLAT 1 1324 NEWPORT RIDGE DR	\$60,000.00 \$338.55 \$338.55 \$338.55
vner Name: CAPTIVA ntractor Name: Pehl ENG2410-012 5/16/2025 10/12/2024 vner Name: HAZLEW ntractor Name: Pehl ENG2412-033 5/19/2025	INVESTMENTS III LLC Contracting Inc GRADING AND DRAINAGE ONLY SINGLE SITE RESIDENTIAL ISSUED OOD LEIF & MIRELA RS Contracting Inc GRADING AND DRAINAGE ONLY SINGLE SITE RESIDENTIAL ISSUED Knoll	AMENDED 1775 ROCKING HORSE 100-23-131 KINGSWOOD ESTATES UNITS 4 & 5 REPLAT 1 1324 NEWPORT RIDGE DR 110-05-126	\$60,000.00 \$338.55 \$338.55 \$338.55 \$30,000.00 \$226.55
vner Name: CAPTIVA ntractor Name: Pehl ENG2410-012 5/16/2025 10/12/2024 vner Name: HAZLEW ntractor Name: Pehl ENG2412-033 5/19/2025 12/20/2024 vner Name: Norman	INVESTMENTS III LLC Contracting Inc GRADING AND DRAINAGE ONLY SINGLE SITE RESIDENTIAL ISSUED OOD LEIF & MIRELA RS Contracting Inc GRADING AND DRAINAGE ONLY SINGLE SITE RESIDENTIAL ISSUED Knoll	AMENDED 1775 ROCKING HORSE 100-23-131 KINGSWOOD ESTATES UNITS 4 & 5 REPLAT 1 1324 NEWPORT RIDGE DR 110-05-126	\$60,000.00 \$338.55 \$338.55 \$338.55 \$30,000.00 \$226.55
vner Name: CAPTIVA ntractor Name: Pehl ENG2410-012 5/16/2025 10/12/2024 vner Name: HAZLEW ntractor Name: Pehl ENG2412-033 5/19/2025 12/20/2024 vner Name: Norman ntractor Name: Norman	INVESTMENTS III LLC Contracting Inc GRADING AND DRAINAGE ONLY SINGLE SITE RESIDENTIAL ISSUED OOD LEIF & MIRELA RS Contracting Inc GRADING AND DRAINAGE ONLY SINGLE SITE RESIDENTIAL ISSUED Knoll nan Knoll	AMENDED 1775 ROCKING HORSE 100-23-131 KINGSWOOD ESTATES UNITS 4 & 5 REPLAT 1 1324 NEWPORT RIDGE DR 110-05-126 NEWPORT HEIGHTS UNITS 1 & 2	\$60,000.00 \$338.55 \$338.55 \$338.55 \$30,000.00 \$226.55 \$226.55 \$226.55
vner Name: CAPTIVA ntractor Name: Pehl ENG2410-012 5/16/2025 10/12/2024 vner Name: HAZLEW ntractor Name: Pehl ENG2412-033 5/19/2025 12/20/2024 vner Name: Norman ntractor Name: Norman ntractor Name: Norman	INVESTMENTS III LLC Contracting Inc GRADING AND DRAINAGE ONLY SINGLE SITE RESIDENTIAL ISSUED OOD LEIF & MIRELA RS Contracting Inc GRADING AND DRAINAGE ONLY SINGLE SITE RESIDENTIAL ISSUED Knoll nan Knoll GRADING AND DRAINAGE ONLY	AMENDED  1775 ROCKING HORSE 100-23-131 KINGSWOOD ESTATES UNITS 4 & 5 REPLAT 1  1324 NEWPORT RIDGE DR 110-05-126 NEWPORT HEIGHTS UNITS 1 & 2  2325 CYCLORAMA DR	\$60,000.00 \$338.55 \$338.55 \$338.55 \$30,000.00 \$226.55 \$226.55 \$226.55 \$226.55
vner Name: CAPTIVA ntractor Name: Pehl ENG2410-012 5/16/2025 10/12/2024 vner Name: HAZLEW ntractor Name: Pehl ENG2412-033 5/19/2025 12/20/2024 vner Name: Norman ntractor Name: Norman ntractor Name: Norman ntractor Name: Norman ntractor Name: Norman	INVESTMENTS III LLC Contracting Inc GRADING AND DRAINAGE ONLY SINGLE SITE RESIDENTIAL ISSUED OOD LEIF & MIRELA RS Contracting Inc GRADING AND DRAINAGE ONLY SINGLE SITE RESIDENTIAL ISSUED Knoll nan Knoll GRADING AND DRAINAGE ONLY SINGLE SITE RESIDENTIAL	AMENDED 1775 ROCKING HORSE 100-23-131 KINGSWOOD ESTATES UNITS 4 & 5 REPLAT 1 1324 NEWPORT RIDGE DR 110-05-126 NEWPORT HEIGHTS UNITS 1 & 2 2325 CYCLORAMA DR 116-01-036 COUNTRY VILLAGE	\$60,000.00 \$338.55 \$338.55 \$338.55 \$330,000.00 \$226.55 \$226.55 \$226.55 \$226.55 \$226.55
vner Name: CAPTIVA ntractor Name: Pehl ENG2410-012 5/16/2025 10/12/2024 vner Name: HAZLEW ntractor Name: Pehl ENG2412-033 5/19/2025 12/20/2024 vner Name: Norman ntractor Name: Norman ntractor Name: Norman ntractor Name: Norman ntractor Name: Norman	INVESTMENTS III LLC Contracting Inc GRADING AND DRAINAGE ONLY SINGLE SITE RESIDENTIAL ISSUED OOD LEIF & MIRELA RS Contracting Inc GRADING AND DRAINAGE ONLY SINGLE SITE RESIDENTIAL ISSUED Knoll nan Knoll GRADING AND DRAINAGE ONLY SINGLE SITE RESIDENTIAL ISSUED ORMAN RESTATED LIVING TRUST	AMENDED 1775 ROCKING HORSE 100-23-131 KINGSWOOD ESTATES UNITS 4 & 5 REPLAT 1 1324 NEWPORT RIDGE DR 110-05-126 NEWPORT HEIGHTS UNITS 1 & 2 2325 CYCLORAMA DR 116-01-036 COUNTRY VILLAGE	\$60,000.00 \$338.55 \$338.55 \$338.55 \$338.55 \$226.55 \$226.55 \$226.55 \$226.55 \$226.55
vner Name: CAPTIVA ntractor Name: Pehl ENG2410-012 5/16/2025 10/12/2024 vner Name: HAZLEW ntractor Name: Pehl ENG2412-033 5/19/2025 12/20/2024 vner Name: Norman ntractor Name: Norman ntractor Name: Norman ntractor Name: Norman ntractor Name: Norman	INVESTMENTS III LLC Contracting Inc GRADING AND DRAINAGE ONLY SINGLE SITE RESIDENTIAL ISSUED OOD LEIF & MIRELA RS Contracting Inc GRADING AND DRAINAGE ONLY SINGLE SITE RESIDENTIAL ISSUED Knoll nan Knoll GRADING AND DRAINAGE ONLY SINGLE SITE RESIDENTIAL ISSUED ORMAN RESTATED LIVING TRUST LL NORMAN RESTATED LIVING TRUST	AMENDED 1775 ROCKING HORSE 100-23-131 KINGSWOOD ESTATES UNITS 4 & 5 REPLAT 1 1324 NEWPORT RIDGE DR 110-05-126 NEWPORT HEIGHTS UNITS 1 & 2 2325 CYCLORAMA DR 116-01-036 COUNTRY VILLAGE	\$60,000.00 \$338.55 \$338.55 \$338.55 \$226.55 \$226.55 \$226.55 \$226.55 \$226.55 \$226.55



Г

1





**City of Prescott** Date Range Between 5/1/2025 and 6/30/2025

Owner Name: TOTH DEBORAH (BD) Contractor Name: T L C Construction Inc

Everybody's Hometown

ENG2502-008	GRADING AND DRAINAGE ONLY	1916 THUMB BUTTE RD	\$10,000.00
5/20/2025	SINGLE SITE RESIDENTIAL	111-04-004C	\$441.27
2/11/2025	ISSUED	W.W. KNAPP TRACT LOT 3 REVISION OF PLAT	\$441.27
Owner Name: MCDERN Contractor Name: Rob			
ENG2502-009	GRADING AND DRAINAGE ONLY	1918 THUMB BUTTE RD	\$10,000.00
5/20/2025	SINGLE SITE RESIDENTIAL	111-04-004D	\$441.27
2/11/2025	ISSUED	W.W. KNAPP TRACT LOT 3 REVISION OF PLAT	\$441.27

Owner Name: DOW CAMERON S & AMIE M RS Contractor Name: Rob Thomas Builders

Numb	per of GRADING AND DRAINAGE ON	LY/SINGLE SITE RESIDENTIAL Permits:	7
	Valuation:		\$275,000.00
		Fees Charged:	\$2,506.51
		Fees Paid:	\$2,506.51
FIRE2504-006	KITCHEN HOOD SUPPRESSION	377 N MONTEZUMA ST UNIT 105	\$3,000.00
5/29/2025	Unassigned	113-18-003B	\$375.00
4/8/2025	ISSUED	PRESCOTT DEPOT MARKETPLACE	\$375.00
wner Name: Canton D ontractor Name: B & V	ragon V Fire Security Systems LLC		
FIRE2505-007	KITCHEN HOOD SUPPRESSION	811 WHIPPLE ST UNIT 1	\$2,500.00
5/28/2025	Unassigned	113-06-067D	\$0.00
5/7/2025	ISSUED		\$0.00
wner Name: HOLDING ontractor Name: GT C			
	Number of KITCHEN HOO	D SUPPRESSION/Unassigned Permits:	2
		Valuation:	\$5,500.00
		Fees Charged:	\$375.00
		Fees Paid:	\$375.00
B2502-018	MODEL SITE	1211 PRAIRIE DOG TRL	\$301,311.00
5/2/2025	NEW SINGLE FAMILY	102-05-189	\$14,250.69
2/5/2025	ISSUED		\$14,250.69
wner Name: ASH-DOR ontractor Name: Everr			



## CITY OF PRESCOTT Permits Issued with Fees and Values

$T$ $\int \int J J f$	
Everybody's Hometown	

#### **City of Prescott** Date Range Between 5/1/2025 and 6/30/2025

B2503-020	MODEL SITE	203 LOOKING GLASS DR	\$353,185.00
5/8/2025	NEW SINGLE FAMILY	110-04-215A	\$12,218.88
3/7/2025	ISSUED	BRADSHAW HILLS	\$12,218.88
wner Name: BEAR CREE ontractor Name: Axberg			
B2504-015	MODEL SITE	5638 MERIDIAN CT	\$558,704.00
5/14/2025	NEW SINGLE FAMILY	106-04-019	\$17,789.70
4/4/2025	ISSUED	HIDDEN HILLS PHASE 1A REPLAT LOTS 101-124 & 178-182	\$17,789.70
	HOTON INVESTMENTS LLC Rhoton Investments LLC		
B2504-025	MODEL SITE	7023 STERLING LN	\$531,197.00
5/2/2025	NEW SINGLE FAMILY	102-19-211	\$17,362.89
4/8/2025	ISSUED	DEEP WELL RANCH PARCEL 1.48	\$17,362.89
wner Name: ASH-DORN ontractor Name: DH AZ			
B2504-058	MODEL SITE	215 LOOKING GLASS DR	\$315,382.00
5/14/2025	NEW SINGLE FAMILY	110-04-212A	\$14,412.71
4/16/2025	ISSUED	BRADSHAW HILLS	\$14,412.71
wner Name: BEAR CREE			
ontractor Name: Axberg			
		7019 STERLING LN	\$464,141.00
ontractor Name: Axberg	Homes LLC	7019 STERLING LN 102-19-212	\$464,141.00 \$16,383.64
ontractor Name: Axberg B2504-070	Homes LLC MODEL SITE		
ontractor Name: Axberg <b>B2504-070</b> 5/5/2025	Homes LLC MODEL SITE NEW SINGLE FAMILY ISSUED	102-19-212	\$16,383.64
ontractor Name: Axberg B2504-070 5/5/2025 4/22/2025 wner Name: DH AZ Cons	Homes LLC MODEL SITE NEW SINGLE FAMILY ISSUED	102-19-212	\$16,383.64
ontractor Name: Axberg B2504-070 5/5/2025 4/22/2025 wner Name: DH AZ Cons ontractor Name: DH AZ	Homes LLC MODEL SITE NEW SINGLE FAMILY ISSUED struction LLC Construction LLC	102-19-212 DEEP WELL RANCH PARCEL 1.48	\$16,383.64 \$16,383.64
B2504-070 5/5/2025 4/22/2025 wner Name: DH AZ Cons ontractor Name: DH AZ B2504-071	Homes LLC MODEL SITE NEW SINGLE FAMILY ISSUED struction LLC Construction LLC MODEL SITE	102-19-212 DEEP WELL RANCH PARCEL 1.48 945 CUMBERWOOD CT	\$16,383.64 \$16,383.64 \$330,879.00
ontractor Name: Axberg <b>B2504-070</b> 5/5/2025 4/22/2025 wner Name: DH AZ Cons ontractor Name: DH AZ 0 <b>B2504-071</b> 5/27/2025	Homes LLC MODEL SITE NEW SINGLE FAMILY ISSUED struction LLC Construction LLC MODEL SITE NEW SINGLE FAMILY ISSUED	102-19-212 DEEP WELL RANCH PARCEL 1.48 945 CUMBERWOOD CT 115-07-301 PRESERVE AT PRESCOTT PHASE 4B - REPLAT LOTS 127-132 AND OPEN SPACE DOWNER TRAIL AND TRACTS F-	\$16,383.64 \$16,383.64 \$330,879.00 \$14,674.74
ontractor Name: Axberg <b>B2504-070</b> 5/5/2025 4/22/2025 wner Name: DH AZ Conso ontractor Name: DH AZ Conso <b>B2504-071</b> 5/27/2025 4/22/2025 4/22/2025	Homes LLC MODEL SITE NEW SINGLE FAMILY ISSUED struction LLC Construction LLC MODEL SITE NEW SINGLE FAMILY ISSUED	102-19-212 DEEP WELL RANCH PARCEL 1.48 945 CUMBERWOOD CT 115-07-301 PRESERVE AT PRESCOTT PHASE 4B - REPLAT LOTS 127-132 AND OPEN SPACE DOWNER TRAIL AND TRACTS F-	\$16,383.64 \$16,383.64 \$330,879.00 \$14,674.74

PITY of PRESC Everybody's Home	tann	City of Prescott Between 5/1/2025 and 6/30/2025	
4/22/2025	ISSUED	PRESERVE AT PRESCOTT PHASE 4B - REPLAT LOTS 127-132 AND OPEN SPACE DOWNER TRAIL AND TRACTS F- R & K I	\$14,647.89
Dwner Name: MT TRUME Contractor Name: MHI Re			
B2504-073	MODEL SITE	941 CUMBERWOOD CT	\$338,384.00
5/27/2025	NEW SINGLE FAMILY	115-07-303	\$14,757.83
4/22/2025	ISSUED	PRESERVE AT PRESCOTT PHASE 4B - REPLAT LOTS 127-132 AND OPEN SPACE DOWNER TRAIL AND TRACTS F- R & K I	\$14,757.83
Owner Name: MT TRUME Contractor Name: MHI Re			
B2504-074	MODEL SITE	1202 BRANDING IRON PASS	\$388,512.00
5/5/2025	NEW SINGLE FAMILY	102-05-114	\$15,689.97
4/22/2025	ISSUED		\$15,689.97
Owner Name: DH AZ Con Contractor Name: DH AZ			
B2504-106	MODEL SITE	1167 IRWIN WAY	\$501,151.00
5/12/2025	NEW SINGLE FAMILY	106-20-561	\$16,812.64
4/29/2025	ISSUED	PINNACLE AT PRESCOTT LAKES UNIT 2 PHASE 2C	\$16,812.64
	RIDGE PHASE 2C HOLDINGS LLC Construction Consulting LLC		
B2505-013	MODEL SITE	1212 PRAIRIE DOG TRL	\$262,348.00
5/14/2025	NEW SINGLE FAMILY	102-05-184	\$13,897.72
5/5/2025	ISSUED		\$13,897.72
Owner Name: DH AZ Con Contractor Name: DH AZ			
B2505-014	MODEL SITE	1204 PRAIRIE DOG TRL	\$366,562.00
5/14/2025	NEW SINGLE FAMILY	102-05-186	\$15,717.28
5/5/2025	ISSUED		\$15,717.28
wner Name: DH AZ Con ontractor Name: DH AZ			
B2505-016	MODEL SITE	1225 BRANDING IRON PASS	\$376,701.00
5/29/2025	NEW SINGLE FAMILY	102-05-108	\$15 <i>,</i> 608.53



CITY OF PRESCOTT Escrybody's Hometown

**City of Prescott** Date Range Between 5/1/2025 and 6/30/2025

B2505-018	MODEL SITE	6096 LONESOME DR	\$221,194.00
5/29/2025	NEW SINGLE FAMILY	102-05-049	\$13,472.59
5/5/2025	ISSUED		\$13,472.59
Owner Name: DH AZ Const Contractor Name: DH AZ C			
B2505-019	MODEL SITE	5132 IRON ROCK PL	\$552,519.00
5/12/2025	NEW SINGLE FAMILY	103-04-609	\$17,596.69
5/5/2025	ISSUED	GRANITE DELLS ESTATES PHASE 5	\$17,596.69
Owner Name: GRANITE DE Contractor Name: Abbott I	ELLS ESTATES PROPERTIES, INC Rhoton Investments LLC		
B2505-050	MODEL SITE	6100 LONESOME DR	\$228,340.00
5/20/2025	NEW SINGLE FAMILY	102-05-050	\$13,533.86
5/12/2025	ISSUED		\$13,533.86
Owner Name: DH AZ Const Contractor Name: DH AZ C			
B2505-055	MODEL SITE	6052 LONESOME DR	\$335,755.00
5/29/2025	NEW SINGLE FAMILY	102-05-039	\$15,147.40
5/13/2025	ISSUED		\$15,147.40
Owner Name: DH AZ Const Contractor Name: DH AZ C			
B2505-056	MODEL SITE	1275 DEADWOOD LN	\$291,559.00
5/29/2025	NEW SINGLE FAMILY	102-05-088	\$14,143.02
5/13/2025	ISSUED		\$14,143.02
Owner Name: DH AZ Const Contractor Name: DH AZ C			
B2505-076	MODEL SITE	6092 LONESOME DR	\$266,714.00
5/29/2025	NEW SINGLE FAMILY	102-05-048	\$13,925.03
5/16/2025	ISSUED		\$13,925.03
Owner Name: DH AZ Const Contractor Name: DH AZ C			
	Number of MO	DEL SITE/NEW SINGLE FAMILY Permits:	20
		Valuation:	\$7,311,839.00
		Fees Charged:	\$302,043.70
		Fees Paid:	\$302,043.70
B2411-026	MULTIFAMILY	533 W GURLEY ST	\$1,100,000.00

DDEC		ed with Fees and Valu	es	
CITY OF PRESCOTT Everybody's Hometown City of Prescott Date Range Between 5/1/2025 and 6/30/2025				
5/28/2025	TENANT IMPROVEMENT AND REMODEL	113-12-058	\$25,252.48	
11/7/2024	ISSUED	FLEURYS ADDITION	\$25,252.48	
Owner Name: NINETEE Contractor Name: B's C				
Nu	umber of MULTIFAMILY/TENANT IM	PROVEMENT AND REMODEL Permits:	1	
		Valuation:	\$1,100,000.00	
		Fees Charged:	\$25,252.48	
		Fees Paid:	\$25,252.48	
B2504-042	PLUMBING ONLY	543 W GURLEY ST	\$15,000.00	
5/5/2025	GAS YARD LINE REPAIR OR REPLACE	113-12-059	\$179.75	
4/11/2025	ISSUED	FLEURYS ADDITION	\$179.75	
Owner Name: INTER-M Contractor Name: Pinna	OUNTAIN COMMUNICATIONS INC acle Consulting Inc			
B2505-015	PLUMBING ONLY	211 BRIDGE ST UNIT A	\$1,000.00	
5/22/2025	GAS YARD LINE REPAIR OR REPLACE	109-05-033	\$172.00	
5/5/2025	ISSUED	MURPHYS 1ST 2ND 3RD 4TH & 5TH	\$172.00	
Owner Name: MDM IO Contractor Name: Mad				
B2505-017	PLUMBING ONLY	539 LINCOLN AVE	\$8,000.00	
5/13/2025	GAS YARD LINE REPAIR OR REPLACE	113-08-112	\$172.00	
5/5/2025	FINALED	HOME ACRE TRACT	\$172.00	
Owner Name: ELANDER Contractor Name: Lawh	R LINDA & Norn Plumbing LLC (DBA Charles Lawh	orn)		
B2505-023	PLUMBING ONLY	133 S WASHINGTON AVE	\$859.00	
5/13/2025	GAS YARD LINE REPAIR OR REPLACE	110-02-008	\$172.00	
5/6/2025	FINALED	JOSLIN WHIPPLE SUBDIVISION	\$172.00	
Owner Name: TIRADO I Contractor Name: HHS	MARTIN & JULIE C (JT) of Arizona dba Benjamin Franklin Plu	mbing		
B2505-033	PLUMBING ONLY	450 WHITE SPAR RD	\$2,000.00	
5/8/2025	GAS YARD LINE REPAIR OR REPLACE	109-09-081F	\$179.00	
5/7/2025	ISSUED		\$179.00	
Owner Name: SAFEWA' Contractor Name: Rim (	Y STORES INC #274 Country Plumbing and drain pd			

Printed: Monday, 02 June, 2025



# CITY OF PRESCOTT FOR A STATE OF THE STATE O

#### **City of Prescott** Date Range Between 5/1/2025 and 6/30/2025

B2505-074	PLUMBING ONLY	3313 WILLOW BUTTE CIR	\$12,000.00			
5/27/2025	GAS YARD LINE REPAIR OR REPLACE	103-69-446	\$172.00			
5/15/2025	ISSUED	GRANITE DELLS ESTATES PHASE 3B	\$172.00			
Owner Name: WOODSIDE HOMES SALES AZ LLC Contractor Name: C&M's Landscaping						
B2505-088	PLUMBING ONLY	670 PAULEY DR	\$1,000.00			
5/29/2025	GAS YARD LINE REPAIR OR REPLACE	110-04-100	\$172.00			
5/20/2025	ISSUED	EVERGREEN HILLS 2	\$172.00			
Owner Name: O'BRIEN N	owner Name: O'BRIEN NA 2024 TRUST					

Contractor Name: Double Action Contracting LLC

Everybody's Hometown

Number of PLUMBING ONLY/GAS YARD LINE REPAIR OR REPLACE Permits:			7
	Valuation:		\$39,859.00
		Fees Charged:	\$1,218.75
		Fees Paid:	\$1,218.75
B2505-089	PLUMBING ONLY	3130 DUKE DR	\$500.00
5/27/2025	NEW GAS APPLIANCE	106-21-172	\$172.00
5/20/2025	FINALED	SUNRISE TERRACE UNIT 1	\$172.00

**Owner Name: JOHNSON VENEECE AMANDA** 

Contractor Name: Veneece Johnson

	Number of PLUMBING ONLY/NEW GAS APPLIANCE Permits:		1
		Valuation:	\$500.00
		Fees Charged:	\$172.00
		Fees Paid:	\$172.00
B2503-031	PLUMBING ONLY	831 HASSAYAMPA VILLAGE LN	\$5,000.00
5/12/2025	REPAIR WATER OR SEWER YARD LINE	108-08-001J	\$172.00
3/12/2025	ISSUED		\$172.00
Owner Name: Luke Ro Contractor Name: S&A			
		415 LUGAR DE PAZ ST	\$8,555.00
Contractor Name: S&A	A Excavation LLC	415 LUGAR DE PAZ ST 111-12-117	\$8,555.00 \$172.00
Contractor Name: S&A B2505-064	A Excavation LLC PLUMBING ONLY REPAIR WATER OR SEWER YARD		
Contractor Name: S&A B2505-064 5/19/2025 5/14/2025 Owner Name: ROBERT	A Excavation LLC PLUMBING ONLY REPAIR WATER OR SEWER YARD LINE	111-12-117	\$172.00

	ermits Issued with Fees and Values	
CITYOF <b>PRESCOTT</b> Everybody's Hometown	City of Prescott	
	Date Range Between 5/1/2025 and 6/30/2025	

5/16/2025	REPAIR WATER OR SEWER YARD LINE	115-20-014	\$172.00
5/16/2025	FINALED	FOREST TRAILS UNIT 2 PHASE 2	\$172.00
Owner Name: BIGLER FA	MILY TRUST		

Contractor Name: Victory Plumbing Solutions LLC

Numb	Number of PLUMBING ONLY/REPAIR WATER OR SEWER YARD LINE Permits:		
	Valuation:		\$24,555.00
	Fees Charged:		\$516.00
		Fees Paid:	\$516.00
B2505-068	REROOF	6723 CORSAIR AVE	\$93,992.00
5/20/2025	COMMERCIAL	103-50-016E	\$784.03
5/14/2025	ISSUED	PRESCOTT AIRPARK UNIT 4 REPLAT LOTS 24-25	\$784.03

Owner Name: PATRICK NIGEL K Contractor Name: Kaizen Builders LLC

	N	umber of REROOF/COMMERCIAL Permits:	1
		Valuation:	\$93,992.00
		Fees Charged:	\$784.03
		Fees Paid:	\$784.03
B2505-010	REROOF	388 FOX HOLLOW CIR	\$30,000.00
5/28/2025	RESIDENTIAL	112-10-085	\$294.50
5/2/2025	FINALED	RANCH AT PRESCOTT UNIT 4	\$294.50

Contractor Name: McQualitys Development LLC

	Numb	er of REROOF/RESIDENTIAL Permits:	1
		Valuation:	\$30,000.00
		Fees Charged:	\$294.50
		Fees Paid:	\$294.50
FTP2505-006	RESIDENTIAL FAST TRACK PERMIT	3140 GRANITE DR	\$3,500.00
5/5/2025	ELECTRICAL PANEL REPLACEMENT UP TO 200 AMP	106-18-160	\$323.00
5/5/2025	ISSUED	WILLOW LAKE ESTATES	\$323.00
Owner Name: PHILLIPS Contractor Name: S and	CHARLES D & ALBERTA T (RS) M Electric Inc		
FTP2505-010	RESIDENTIAL FAST TRACK PERMIT	751 W LEE BLVD	\$6,899.00



	Permits Issued with Fees and Values
CITY OF PRESCOTT	City of Prescott
Everybody's Hometown	Date Range Between 5/1/2025 and 6/30/2025

#### **City of Prescott** Date Range Between 5/1/2025 and 6/30/2025

00			
5/15/2025	ELECTRICAL PANEL REPLACEMENT UP TO 200 AMP	112-01-039	\$130.00
5/9/2025	ISSUED	RANCH AT PRESCOTT UNIT 6	\$130.00
Owner Name: DELFELD Contractor Name: Allie			
FTP2505-011	RESIDENTIAL FAST TRACK PERMIT	390 LONG BRANCH W	\$8,299.00
5/15/2025	ELECTRICAL PANEL REPLACEMENT UP TO 200 AMP	107-20-083	\$130.00
5/15/2025	FINALED	HIDDEN VALLEY RANCH PHASE 10	\$130.00
Owner Name: NIELSEN Contractor Name: Allie			
FTP2505-013	RESIDENTIAL FAST TRACK PERMIT	650 FLORA ST	\$2,500.00
5/23/2025	ELECTRICAL PANEL REPLACEMENT UP TO 200 AMP	116-17-092A	\$130.00
5/16/2025	ISSUED	PRESCOTT HEIGHTS 2ND	\$130.00
Owner Name: LUCIEN-S Contractor Name: Kevir	ANDLIN FAMILY TRUST n Lollar Electric LLC		
FTP2505-015	RESIDENTIAL FAST TRACK PERMIT	141 N ALARCON ST	\$2,400.00
5/22/2025	ELECTRICAL PANEL REPLACEMENT UP TO 200 AMP	113-16-087B	\$130.00
5/19/2025	ISSUED	PRESCOTT ORIGINAL TOWNSITE REPLAT LOTS 2 & 4 BLK	\$130.00
Owner Name: JO RESID Contractor Name: Morr			
FTP2505-022	RESIDENTIAL FAST TRACK PERMIT	2084 GOLF LINKS DR	\$3,500.00
5/29/2025	ELECTRICAL PANEL REPLACEMENT UP TO 200 AMP	102-12-020	\$130.00
5/23/2025	ISSUED	GOLF LINKS REV	\$130.00
Owner Name: KILEY FA Contractor Name: S and	MILY REVOCABLE LIVING TRUST		
FTP2505-030	RESIDENTIAL FAST TRACK PERMIT	1365 COYOTE RD	\$6,399.00
5/28/2025	ELECTRICAL PANEL REPLACEMENT UP TO 200 AMP	107-12-260	\$130.00
5/27/2025	ISSUED	HIDDEN VALLEY RANCH PHASE 4	\$130.00
Owner Name: HUGHES Contractor Name: Allie			

SUPERION

**City of Prescott** Date Range Between 5/1/2025 and 6/30/2025

Number of RESIDENTIAL	Imber of RESIDENTIAL FAST TRACK PERMIT/ELECTRICAL PANEL REPLACEMENT UP TO 200 AMP Permits:		
		Valuation:	\$33,497.00
		Fees Charged:	\$1,103.00
		Fees Paid:	\$1,103.00
FTP2504-041	RESIDENTIAL FAST TRACK PERMIT	234 PLAZA CT	\$22,125.00
5/1/2025	HVAC LIKE FOR LIKE	108-05-010	\$130.00
4/28/2025	FINALED	COUNTRY CLUB PARK UNIT 5	\$130.00
	OHN H & MARY ANN MILLIREN JT ort Pro Heating and Cooling Inc	(BD)	
FTP2504-043	RESIDENTIAL FAST TRACK PERMIT	776 W LEE BLVD	\$31,850.95
5/5/2025	HVAC LIKE FOR LIKE	112-10-032	\$130.00
4/30/2025	ISSUED	RANCH AT PRESCOTT UNIT 4	\$130.00
Owner Name: BROWNE . Contractor Name: Fiscor			
FTP2505-001	RESIDENTIAL FAST TRACK PERMIT	1305 NORTHSIDE DR	\$21,025.00
5/20/2025	HVAC LIKE FOR LIKE	116-17-294	\$130.00
5/1/2025	ISSUED	LAND NORTHWARD	\$130.00
Owner Name: NELSON S Contractor Name: Comfo	HIRLEY A (BD) ort Pro Heating and Cooling Inc		
FTP2505-002	RESIDENTIAL FAST TRACK PERMIT	140 S ROCKY DELLS DR	\$23,565.00
5/20/2025	HVAC LIKE FOR LIKE	111-04-090B	\$130.00
5/1/2025	ISSUED	COUNTRY CLUB PARK UNIT 7A	\$130.00
	RISTINA M & TURNER DANNY ort Pro Heating and Cooling Inc		
FTP2505-003	RESIDENTIAL FAST TRACK PERMIT	721 FLORA ST	\$20,360.00
5/20/2025	HVAC LIKE FOR LIKE	116-17-064	\$130.00
5/1/2025	FINALED	PRESCOTT HEIGHTS 2ND	\$130.00
Owner Name: DOMINGL Contractor Name: Comfo	JEZ FAMILY TRUST ort Pro Heating and Cooling Inc		
FTP2505-004	RESIDENTIAL FAST TRACK PERMIT	450 ISABELLE LN	\$9,200.94
5/7/2025	HVAC LIKE FOR LIKE	105-03-313	\$130.00
5/1/2025	ISSUED	BLOOMING HILLS ESTATES PHASES 1- 4	\$130.00

CITY OF PRESCOTT



**City of Prescott** Date Range Between 5/1/2025 and 6/30/2025

Owner Name: MACARTHUR JOINT TRUST Contractor Name: Fiscor Plumbing and Air

CITY OF PRESCOTT

FTP2505-009	RESIDENTIAL FAST TRACK PERMIT	4455 HORNET DR	\$32,000.00
5/13/2025	HVAC LIKE FOR LIKE	103-18-131	\$130.00
5/6/2025	FINALED	YAVAPAI HILLS UNIT 7	\$130.00
	EDWIN & MYRA FAMILY TRUST I's High Desert Mechanical Inc		
FTP2505-024	RESIDENTIAL FAST TRACK PERMIT	602 MINGUS AVE	\$24,908.29
5/29/2025	HVAC LIKE FOR LIKE	116-13-083	\$130.00
5/23/2025	ISSUED		\$130.00
ner Name: ANDREW: tractor Name: Fiscor			
FTP2505-025	RESIDENTIAL FAST TRACK PERMIT	1253 SAMANTHA ST	\$18,332.00
5/29/2025	HVAC LIKE FOR LIKE	106-47-076	\$130.00
5/23/2025	ISSUED	NORTH LAKE PHASES 1-3 REPLAT LOTS 36-73 & 75-129	\$130.00
ner Name: KORNBLA			
tractor Name: Fiscor	Plumbing and Air		
tractor Name: Fiscor FTP2505-026	Plumbing and Air RESIDENTIAL FAST TRACK PERMIT	2974 SOUTHPARK	\$25,954.95
	RESIDENTIAL FAST TRACK	2974 SOUTHPARK 106-25-079	\$25,954.95 \$130.00
FTP2505-026	RESIDENTIAL FAST TRACK PERMIT		
FTP2505-026	RESIDENTIAL FAST TRACK PERMIT HVAC LIKE FOR LIKE ISSUED ANTHONY	106-25-079	\$130.00
FTP2505-026 5/29/2025 5/23/2025 ner Name: DISANTO tractor Name: Fiscor	RESIDENTIAL FAST TRACK PERMIT HVAC LIKE FOR LIKE ISSUED ANTHONY Plumbing and Air	106-25-079	\$130.00
FTP2505-026 5/29/2025 5/23/2025 ner Name: DISANTO tractor Name: Fiscor	RESIDENTIAL FAST TRACK PERMIT HVAC LIKE FOR LIKE ISSUED ANTHONY Plumbing and Air	106-25-079 SOUTHVIEW UNIT 2	\$130.00 \$130.00
FTP2505-026 5/29/2025 5/23/2025 ner Name: DISANTO tractor Name: Fiscor	RESIDENTIAL FAST TRACK PERMIT HVAC LIKE FOR LIKE ISSUED ANTHONY Plumbing and Air	106-25-079 SOUTHVIEW UNIT 2 K PERMIT/HVAC LIKE FOR LIKE Permits:	\$130.00 \$130.00 <b>10</b>
FTP2505-026 5/29/2025 5/23/2025 ner Name: DISANTO tractor Name: Fiscor	RESIDENTIAL FAST TRACK PERMIT HVAC LIKE FOR LIKE ISSUED ANTHONY Plumbing and Air	106-25-079 SOUTHVIEW UNIT 2 K PERMIT/HVAC LIKE FOR LIKE Permits: Valuation:	\$130.00 \$130.00 <b>10</b> \$229,322.13
FTP2505-026 5/29/2025 5/23/2025 ner Name: DISANTO tractor Name: Fiscor	RESIDENTIAL FAST TRACK PERMIT HVAC LIKE FOR LIKE ISSUED ANTHONY Plumbing and Air	106-25-079 SOUTHVIEW UNIT 2 K PERMIT/HVAC LIKE FOR LIKE Permits: Valuation: Fees Charged:	\$130.00 \$130.00 <b>10</b> \$229,322.13 \$1,300.00
FTP2505-026 5/29/2025 5/23/2025 ner Name: DISANTO tractor Name: Fiscor Nu	RESIDENTIAL FAST TRACK PERMIT HVAC LIKE FOR LIKE ISSUED ANTHONY Plumbing and Air Imber of RESIDENTIAL FAST TRACK	106-25-079 SOUTHVIEW UNIT 2 K PERMIT/HVAC LIKE FOR LIKE Permits: Valuation: Fees Charged: Fees Paid:	\$130.00 \$130.00 10 \$229,322.13 \$1,300.00 \$1,300.00
FTP2505-026 5/29/2025 5/23/2025 her Name: DISANTO tractor Name: Fiscor Nu	RESIDENTIAL FAST TRACK PERMIT HVAC LIKE FOR LIKE ISSUED ANTHONY Plumbing and Air Imber of RESIDENTIAL FAST TRACK RESIDENTIAL FAST TRACK PERMIT INTERIOR PLUMBING RE-PIPE	106-25-079 SOUTHVIEW UNIT 2 K PERMIT/HVAC LIKE FOR LIKE Permits: Valuation: Fees Charged: Fees Paid: 820 2ND ST	\$130.00 \$130.00 <b>10</b> <b>\$229,322.13</b> <b>\$1,300.00</b> <b>\$1,300.00</b> \$100.00
FTP2505-026 5/29/2025 5/23/2025 her Name: DISANTO tractor Name: Fiscor Nu FTP2504-038 5/6/2025	RESIDENTIAL FAST TRACK PERMIT HVAC LIKE FOR LIKE ISSUED ANTHONY Plumbing and Air Imber of RESIDENTIAL FAST TRACK PERMIT INTERIOR PLUMBING RE-PIPE OR REPAIR ISSUED ND STREET LLC	106-25-079 SOUTHVIEW UNIT 2 KPERMIT/HVAC LIKE FOR LIKE Permits: Valuation: Fees Charged: Fees Paid: 820 2ND ST 113-02-017	\$130.00 \$130.00 <b>10</b> <b>\$229,322.13</b> <b>\$1,300.00</b> <b>\$1,300.00</b> \$100.00 \$130.00



	Dormite lesu	ed with Fees and Valu	
CITY OF PRESC	COTT		103
Everybody's Home	etawn.	ity of Prescott	
	Date Range Bet	tween 5/1/2025 and 6/30/2025	
5/15/2025	INTERIOR PLUMBING RE-PIPE OR REPAIR	115-05-135	\$130.00
5/6/2025	FINALED	GRANITE SPRINGS BY CRYSTAL CREEK REPLAT	\$130.00
	N JOHN D & SHEILA M JT (BD) of Arizona dba Benjamin Franklin Plu	umbing	
Number of RESIDENTIA	L FAST TRACK PERMIT/INTERIOR PI	LUMBING RE-PIPE OR REPAIR Permits:	2
		Valuation:	\$3,100.00
		Fees Charged:	\$260.00
		Fees Paid:	\$260.00
FTP2504-042	RESIDENTIAL FAST TRACK PERMIT	285 CINNABAR CT	\$2,100.00
5/2/2025	WATER HEATER LIKE FOR LIKE	107-12-337	\$130.00
4/29/2025	FINALED	HIDDEN VALLEY RANCH PHASE 7	\$130.00
Owner Name: MADDEN Contractor Name: Delta			
FTP2505-017	RESIDENTIAL FAST TRACK PERMIT	1464 CREEK TRL	\$2,500.00
5/28/2025	WATER HEATER LIKE FOR LIKE	106-25-173	\$130.00
5/20/2025	ISSUED	SOUTHVIEW UNIT 5	\$130.00
Owner Name: BISHOP S Contractor Name: Delta	TEPHEN C & MARILOU C JT Mechanical Inc		
Number of R	ESIDENTIAL FAST TRACK PERMIT/V	NATER HEATER LIKE FOR LIKE Permits:	2
		Valuation:	\$4,600.00
		Fees Charged:	\$260.00
		Fees Paid:	\$260.00
FTP2503-022	RESIDENTIAL FAST TRACK PERMIT	4961 LIVING ROCK CT	\$27,063.00
5/19/2025	WINDOW AND DOOR SAME SIZE REPLACMENT	103-20-421	\$130.00
3/21/2025	ISSUED	YAVAPAI HILLS UNIT 2	\$130.00
Owner Name: MULHOLL Contractor Name: South	AND LIVING TRUST west Windows and doors LLC (DBA	: Renewal by Andersen)	
FTP2504-024	RESIDENTIAL FAST TRACK PERMIT	1770 COYOTE RD	\$13,310.00
5/1/2025	WINDOW AND DOOR SAME SIZE REPLACMENT	107-12-370	\$130.00
4/21/2025	ISSUED	HIDDEN VALLEY RANCH PHASE 7	\$130.00
Owner Name: BANNON Contractor Name: South	DENNIS R (BD) west Windows and doors LLC (DBA	: Renewal by Andersen)	



ITY of <b>PRES</b> Everybody's Home	etawa Cit	y of Prescott veen 5/1/2025 and 6/30/2025	
<u> </u>	Date Range Betw	veen 5/1/2025 and 6/30/2025	
FTP2504-025	RESIDENTIAL FAST TRACK PERMIT	1555 EAGLE MOUNTAIN DR	\$16,543.00
5/13/2025	WINDOW AND DOOR SAME SIZE REPLACMENT	105-08-127	\$130.00
4/21/2025	ISSUED	EAGLE RIDGE UNIT 2	\$130.00
wner Name: KING SHIR ontractor Name: South	RLEY K (BD) west Windows and doors LLC (DBA :	Renewal by Andersen)	
FTP2504-026	RESIDENTIAL FAST TRACK PERMIT	1451 ESCALANTE LN	\$16,272.00
5/6/2025	WINDOW AND DOOR SAME SIZE REPLACMENT	107-31-004	\$130.00
4/21/2025	ISSUED	CHRISTYS VISTA	\$130.00
Owner Name: SEEWALD Contractor Name: South	LIVING TRUST west Windows and doors LLC (DBA :	Renewal by Andersen)	
FTP2504-031	RESIDENTIAL FAST TRACK PERMIT	1751 WINDY WALK LN	\$109,395.00
5/8/2025	WINDOW AND DOOR SAME SIZE REPLACMENT	100-23-109	\$130.00
4/23/2025	ISSUED	KINGSWOOD ESTATES UNITS 4 & 5	\$130.00
	ONALD CARL & CAROL L FITZGERALD west Windows and doors LLC (DBA : 1	-	
FTP2504-032	RESIDENTIAL FAST TRACK PERMIT	1122 E TIMBER RIDGE RD	\$18,674.00
5/8/2025	WINDOW AND DOOR SAME SIZE REPLACMENT	108-27-070	\$130.00
4/23/2025	ISSUED	TIMBER RIDGE UNIT 2	\$130.00
Owner Name: WTG FAM Contractor Name: South	IILY TRUST west Windows and doors LLC (DBA :	Renewal by Andersen)	
FTP2504-034	RESIDENTIAL FAST TRACK PERMIT	1602 CANADA CRESCENT	\$8,782.00
5/19/2025	WINDOW AND DOOR SAME SIZE REPLACMENT	108-05-151E	\$130.00
4/24/2025	ISSUED	BUTTE HAVEN REPLAT	\$130.00
wner Name: BRITTON J ontractor Name: South	JULIE ELIZABETH west Windows and doors LLC (DBA :	Renewal by Andersen)	
FTP2504-035	RESIDENTIAL FAST TRACK PERMIT	2188 CLUBHOUSE DR	\$11,294.00
		400.05.054	¢120.00
5/8/2025	WINDOW AND DOOR SAME SIZE REPLACMENT	102-06-054	\$130.00



		ued with Fees and Valu	les
CITYOF PRESC	COTT	City of Prescott	
Everybody's Home	otanu	tween 5/1/2025 and 6/30/2025	
FTP2504-036	RESIDENTIAL FAST TRACK PERMIT	900 NORTHWOOD LOOP	\$45,612.00
5/19/2025	WINDOW AND DOOR SAME SIZE REPLACMENT	107-16-068	\$130.00
4/24/2025	ISSUED	HIDDEN VALLEY RANCH PHASE 8	\$130.00
Owner Name: WILDA KE Contractor Name: South	ELLY C & DENISE (JT) west Windows and doors LLC (DBA	: Renewal by Andersen)	
FTP2505-005	RESIDENTIAL FAST TRACK PERMIT	4589 PRAIRIE TRL	\$19,017.00
5/12/2025	WINDOW AND DOOR SAME SIZE REPLACMENT	103-18-166A	\$130.00
5/2/2025	ISSUED	YAVAPAI HILLS UNIT 8 REPLAT LOTS 18-25 & TRACT B	\$130.00
	OM JAYNE PETERS TRUST west Windows and doors LLC (DBA	: Renewal by Andersen)	
FTP2505-007	RESIDENTIAL FAST TRACK PERMIT	1426 HAISLEY CT	\$4,274.00
5/13/2025	WINDOW AND DOOR SAME SIZE REPLACMENT	107-17-273	\$130.00
5/5/2025	ISSUED	HAISLEY HOMESTEAD TOWNHOUSE CONDOS	\$130.00
Owner Name: Zack Cham Contractor Name: Home			
FTP2505-014	RESIDENTIAL FAST TRACK PERMIT	1402 KWANA CT	\$10,801.97
5/21/2025	WINDOW AND DOOR SAME SIZE REPLACMENT	106-48-207	\$130.00
5/19/2025	ISSUED	PINES AT PRESCOTT LAKES PHASE 4	\$130.00
Owner Name: BROOKS C Contractor Name: Install	. ,		
Number of RESIDEN1	TIAL FAST TRACK PERMIT/WINDOV	W AND DOOR SAME SIZE REPLACMENT Permits:	12
		Valuation:	\$301,037.97
		Fees Charged:	\$1,560.00
		Fees Paid:	\$1,560.00
ROW2504-033	<b>RIGHT OF WAY</b>	620 PRESCOTT HEIGHTS DR	\$10,000.00
5/12/2025	CONSTRUCTION	116-17-244H	\$50.00
4/28/2025	ISSUED	PRESCOTT HEIGHTS 5TH REV LOT 1 BLK 7	\$50.00
Owner Name: RJLC HOLE	DINGS LLC		

Contractor Name: Carlson Builders LLC



UTY OF PRESCOT	Г	City of Prescott	
Everybody's Hometown	Date Range Between 5/1/2025 and 6/30/2025		
ROW2504-037	<b>RIGHT OF WAY</b>	2 PERKINS DR	\$14,000.00
5/6/2025	CONSTRUCTION	102-07-066C	\$50.00
4/30/2025	ISSUED	ANTELOPE HILLS AMENDED REV	\$50.00
Owner Name: H & W PROPERTIE Contractor Name: Earth Resourc			
ROW2505-002	RIGHT OF WAY	2366 DESERT WILLOW DR	\$2,500.00
5/6/2025	CONSTRUCTION	116-07-093	\$0.00
5/1/2025	ISSUED	SANTA FE VILLAGE	\$0.00
Dwner Name: SHAW DANIEL H & Contractor Name: Western State			
ROW2505-003	RIGHT OF WAY	206 SAN CARLOS RD	\$5,760.12
5/6/2025	CONSTRUCTION	108-01-096	\$0.00
5/1/2025	ISSUED		\$0.00
Owner Name: BALOG SEAN ROB Contractor Name: Arizona Public			
ROW2505-004	RIGHT OF WAY	521 W LEROUX ST	\$3,500.00
5/6/2025	CONSTRUCTION	109-09-035A	\$0.00
5/2/2025	ISSUED	HOOKER TRACT	\$0.00
Owner Name: BLAKE LIVING TRU Contractor Name: Arizona Public	-		
ROW2505-005	RIGHT OF WAY	2286 CROSSWIND DR	\$0.00
5/12/2025	CONSTRUCTION	102-03-014A	\$0.00
5/5/2025	ISSUED	PRESCOTT INDUSTRIAL AIRPARK UNIT 2 REPLAT LOTS 1	\$0.00
Owner Name: LUMEN /CENTUR Contractor Name: The Fishel Cor		)	
ROW2505-006	RIGHT OF WAY	727 1ST ST UNIT B	\$2,500.00
5/12/2025	CONSTRUCTION	113-02-055	\$50.00
5/5/2025	ISSUED	DAMERON PARK ADD	\$50.00
Owner Name: 727 FIRST ST LLC Contractor Name: YAVAPAI CON	TRACTING LLC		
ROW2505-008	<b>RIGHT OF WAY</b>	538 N HASSAYAMPA DR	\$6,107.09
5/14/2025	CONSTRUCTION	109-08-015D	\$0.00
5/12/2025	ISSUED	SUNNYSLOPE ADDITION	\$0.00
Owner Name: 1028 PROPERTIES Contractor Name: Arizona Public	-		
ROW2505-009	RIGHT OF WAY	343 S MONTEZUMA ST UNIT B	\$4,830.42

- RIGHT OF WAY
- 343 S MONTEZUMA ST UNIT B



#### **City of Prescott** Date Range Between 5/1/2025 and 6/30/2025

	Date Range B	Between 5/1/2025 and 6/30/2025	
5/14/2025	CONSTRUCTION	109-03-024	\$0.00
5/12/2025	ISSUED	PRESCOTT ORIGINAL TOWNSITE	\$0.00
Owner Name: MEDINA ENT Contractor Name: Arizona P			
ROW2505-010	<b>RIGHT OF WAY</b>	115 W CARLETON ST UNIT 3	\$4,726.43
5/14/2025	CONSTRUCTION	109-03-013	\$0.00
5/12/2025	ISSUED	PRESCOTT ORIGINAL TOWNSITE	\$0.00
Owner Name: HOLLISTER FA Contractor Name: Arizona P			
ROW2505-012	<b>RIGHT OF WAY</b>	510 CORONADO AVE	\$4,726.43
5/14/2025	CONSTRUCTION	109-05-078	\$0.00
5/12/2025	ISSUED	FLEURYS ADDITION	\$0.00
Owner Name: BAKER FAMIL Contractor Name: Arizona P			
ROW2505-013	<b>RIGHT OF WAY</b>	403 MANZANITA ST	\$4,726.43
5/14/2025	CONSTRUCTION	111-12-077C	\$0.00
5/12/2025	ISSUED	LINCOLN PARK TRACT	\$0.00
Owner Name: ROACH DOLC Contractor Name: Arizona P			
ROW2505-014	<b>RIGHT OF WAY</b>	339 PIONEER DR	\$4,726.43
5/14/2025	CONSTRUCTION	109-08-002	\$0.00
5/12/2025	ISSUED	SUNNYSLOPE ADDITION	\$0.00
Owner Name: MULVIHILL Bl Contractor Name: Arizona P			
ROW2505-015	<b>RIGHT OF WAY</b>	120 W CARLETON ST	\$4,726.43
5/14/2025	CONSTRUCTION	109-02-071	\$0.00
5/12/2025	ISSUED	PRESCOTT ORIGINAL TOWNSITE	\$0.00
Owner Name: TETREAU HO Contractor Name: Arizona P			
ROW2505-016	<b>RIGHT OF WAY</b>	1711 IDYLWILD RD	\$4,726.43
5/14/2025	CONSTRUCTION	111-02-001D	\$0.00
5/12/2025	ISSUED	IDYLWILD TRACT	\$0.00
Owner Name: PATEL MINAX Contractor Name: Arizona P	(I QUALIFIED RESIDENCE TR U Jublic Service	II &	
ROW2505-017	<b>RIGHT OF WAY</b>	626 GLENDALE AVE	\$4,726.43
5/19/2025	CONSTRUCTION	109-06-028A	\$0.00
5/12/2025	ISSUED	MURPHYS 1ST 2ND 3RD 4TH & 5TH	\$0.00

CITY OF PRESCOTT



**City of Prescott** Date Range Between 5/1/2025 and 6/30/2025

Owner Name: BROWN HARRY & DIANE RS Contractor Name: Arizona Public Service

CITY OF PRESCOTT

ROW2505-018	<b>RIGHT OF WAY</b>	210 W CARLETON ST	\$5,609.08
5/19/2025	CONSTRUCTION	109-02-056	\$0.00
5/12/2025	ISSUED	PRESCOTT ORIGINAL TOWNSITE	\$0.00
Owner Name: GUZZO NICH Contractor Name: Arizona P			
ROW2505-019	<b>RIGHT OF WAY</b>	302 PARK AVE	\$4,726.43
5/19/2025	CONSTRUCTION	109-06-025	\$0.00
5/12/2025	ISSUED	MURPHYS 1ST 2ND 3RD 4TH & 5TH	\$0.00
Owner Name: HICKS BRADE Contractor Name: Arizona P			
ROW2505-020	<b>RIGHT OF WAY</b>	206 FRONTIER DR	\$5,832.24
5/19/2025	CONSTRUCTION	108-01-033	\$0.00
5/12/2025	ISSUED	PINE DELLS SUBDIVISION M&P 3/9	\$0.00
Owner Name: KEMPF TERRY Contractor Name: Arizona P			
ROW2505-021	<b>RIGHT OF WAY</b>	206 N SUMMIT AVE	\$7,352.75
5/19/2025	CONSTRUCTION	113-12-008	\$0.00
5/12/2025	ISSUED	FLEURYS ADDITION	\$0.00
Owner Name: GATRELL JAM Contractor Name: Arizona P			
ROW2505-022	<b>RIGHT OF WAY</b>	344 S CORTEZ ST	\$6,690.58
5/19/2025	CONSTRUCTION	109-03-022	\$0.00
5/12/2025	ISSUED	PRESCOTT ORIGINAL TOWNSITE	\$0.00
Owner Name: UNITED STAT Contractor Name: Arizona P			
ROW2505-023	<b>RIGHT OF WAY</b>	1203 SARAH KAY CIR	\$7,267.34
5/19/2025	CONSTRUCTION	111-12-031	\$0.00
5/12/2025	ISSUED	GRANITE HEIGHTS	\$0.00
Owner Name: MILLER EDW/ Contractor Name: Arizona P			
ROW2505-024	<b>RIGHT OF WAY</b>	1615 ELWOOD LN	\$6,483.97
5/20/2025	CONSTRUCTION	108-06-001	\$0.00
5/16/2025	ISSUED	COUNTRY CLUB PARK	\$0.00
Owner Name: KEHAGIAS NI Contractor Name: Arizona P			

	ty of Prescott ween 5/1/2025 and 6/30/2025 440 CIRCLE EIGHT LN 109-07-111B CIRCLE EIGHT	\$14,623.34 \$0.00
CONSTRUCTION ISSUED EL (BD)	109-07-111B	
ISSUED		\$0.00
EL (BD)	CIRCLE EIGHT	
		\$0.00
RIGHT OF WAY	327 JOSEPHINE ST	\$11,121.50
CONSTRUCTION	111-09-133A	\$0.00
ISSUED	LINCOLN PARK TRACT	\$0.00
Service		
RIGHT OF WAY	1130 SMOKI AVE	\$6,483.92
CONSTRUCTION	108-02-004B	\$0.00
ISSUED		\$0.00
IST : Service		
RIGHT OF WAY	1203 SARAH KAY CIR	\$6,965.87
CONSTRUCTION	111-12-031	\$0.00
ISSUED	GRANITE HEIGHTS	\$0.00
P & CYNTHIA J RS Service		
RIGHT OF WAY	1518 LINWOOD AVE	\$5,643.23
CONSTRUCTION	111-09-134	\$0.00
ISSUED	LINCOLN PARK TRACT	\$0.00
BD) Service		
RIGHT OF WAY	821 NORRIS RD	\$7,704.70
CONSTRUCTION	111-12-130B	\$0.00
ISSUED		\$0.00
T & Service		
RIGHT OF WAY	1800 W IDYLWILD RD	\$9,096.29
CONSTRUCTION	111-02-013A	\$0.00
ISSUED	IDYLWILD TRACT	\$0.00
INE & ZANE ROBERT REVOC	TRUST	
RIGHT OF WAY	1620 OREGON AVE	\$6,296.43
CONSTRUCTION	111-09-004	\$0.00
	CONSTRUCTION ISSUED RIGHT OF WAY CONSTRUCTION ISSUED ST Service RIGHT OF WAY CONSTRUCTION ISSUED & CYNTHIA J RS Service RIGHT OF WAY CONSTRUCTION ISSUED BD Service RIGHT OF WAY CONSTRUCTION ISSUED RIGHT OF WAY CONSTRUCTION ISSUED T & Service RIGHT OF WAY CONSTRUCTION ISSUED T & Service RIGHT OF WAY CONSTRUCTION ISSUED T & Service RIGHT OF WAY CONSTRUCTION ISSUED	CONSTRUCTION111-09-133AISSUEDLINCOLN PARK TRACTService



#### **City of Prescott** Date Range Between 5/1/2025 and 6/30/2025

5/19/2025	ISSUED	MILE HIGH PARK	\$0.00
wner Name: KELII SABRII ontractor Name: Arizona			
ROW2505-033	<b>RIGHT OF WAY</b>	1548 OREGON AVE	\$7,028.24
5/22/2025	CONSTRUCTION	111-09-160	\$0.00
5/19/2025	ISSUED		\$0.00
wner Name: OREGON RE ontractor Name: Arizona	-		
ROW2505-034	<b>RIGHT OF WAY</b>	1640 OREGON AVE	\$4,926.91
5/22/2025	CONSTRUCTION	111-09-006	\$0.00
5/19/2025	ISSUED	MILE HIGH PARK	\$0.00
wner Name: KOENIG SUS ontractor Name: Arizona	-		
ROW2505-035	RIGHT OF WAY	444 W CARONDOLET RD	\$4,762.43
5/22/2025	CONSTRUCTION	113-12-101A	\$0.00
F /4 Q /2 Q 2 F		EISENMAN TRACT REPLAT LOTS 1, 3 &	\$0.00
5/19/2025 wner Name: SACRED HEA ontractor Name: Arizona	ISSUED ART ROMAN CATHOLIC PARISH Public Service	4	
wner Name: SACRED HE ontractor Name: Arizona	ART ROMAN CATHOLIC PARISH Public Service	4 PRESCOTT	
wner Name: SACRED HE ontractor Name: Arizona ROW2505-036	ART ROMAN CATHOLIC PARISH Public Service RIGHT OF WAY	4	\$0.00
wner Name: SACRED HEA ontractor Name: Arizona <b>ROW2505-036</b> 5/30/2025	ART ROMAN CATHOLIC PARISH Public Service	4 PRESCOTT 790 GAIL GARDNER WAY	
wner Name: SACRED HE ontractor Name: Arizona <b>ROW2505-036</b> 5/30/2025 5/22/2025 wner Name: Centurylink	ART ROMAN CATHOLIC PARISH Public Service RIGHT OF WAY CONSTRUCTION ISSUED	4 PRESCOTT 790 GAIL GARDNER WAY 111-11-077 GARDENLAND TRACT 1ST ADD	\$0.00 \$0.00
wner Name: SACRED HE ontractor Name: Arizona <b>ROW2505-036</b> 5/30/2025 5/22/2025 wner Name: Centurylink	ART ROMAN CATHOLIC PARISH Public Service RIGHT OF WAY CONSTRUCTION ISSUED -Phx	4 PRESCOTT 790 GAIL GARDNER WAY 111-11-077 GARDENLAND TRACT 1ST ADD	\$0.00 \$0.00
wner Name: SACRED HE ontractor Name: Arizona <b>ROW2505-036</b> 5/30/2025 5/22/2025 wner Name: Centurylink ontractor Name: The Fish	ART ROMAN CATHOLIC PARISH Public Service RIGHT OF WAY CONSTRUCTION ISSUED -Phx nel Construction Company (FN)	4 PRESCOTT 790 GAIL GARDNER WAY 111-11-077 GARDENLAND TRACT 1ST ADD	\$0.00 \$0.00 \$0.00
wner Name: SACRED HE ontractor Name: Arizona ROW2505-036 5/30/2025 5/22/2025 wner Name: Centurylink ontractor Name: The Fish ROW2505-037	ART ROMAN CATHOLIC PARISH Public Service RIGHT OF WAY CONSTRUCTION ISSUED -Phx nel Construction Company (FN) RIGHT OF WAY	4 PRESCOTT 790 GAIL GARDNER WAY 111-11-077 GARDENLAND TRACT 1ST ADD 766 CHEROKEE RD	\$0.00 \$0.00 \$0.00 \$468,387.50
wner Name: SACRED HE ontractor Name: Arizona ROW2505-036 5/30/2025 5/22/2025 wner Name: Centurylink ontractor Name: The Fish ROW2505-037 5/30/2025 5/29/2025	ART ROMAN CATHOLIC PARISH Public Service RIGHT OF WAY CONSTRUCTION ISSUED -Phx nel Construction Company (FN) RIGHT OF WAY CONSTRUCTION ISSUED L ROBERT & DONNA (RS)	4 PRESCOTT 790 GAIL GARDNER WAY 111-11-077 GARDENLAND TRACT 1ST ADD 766 CHEROKEE RD 109-11-087L	\$0.00 \$0.00 \$0.00 \$468,387.50 \$0.00
wner Name: SACRED HE ontractor Name: Arizona ROW2505-036 5/30/2025 5/22/2025 wner Name: Centurylink ontractor Name: The Fish ROW2505-037 5/30/2025 5/29/2025 wner Name: HALLOWELI	ART ROMAN CATHOLIC PARISH Public Service RIGHT OF WAY CONSTRUCTION ISSUED Phx nel Construction Company (FN) RIGHT OF WAY CONSTRUCTION ISSUED L ROBERT & DONNA (RS)	4 PRESCOTT 790 GAIL GARDNER WAY 111-11-077 GARDENLAND TRACT 1ST ADD 766 CHEROKEE RD 109-11-087L	\$0.00 \$0.00 \$0.00 \$468,387.50 \$0.00
wner Name: SACRED HE ontractor Name: Arizona ROW2505-036 5/30/2025 5/22/2025 wner Name: Centurylink ontractor Name: The Fish ROW2505-037 5/30/2025 5/29/2025 wner Name: HALLOWELI	ART ROMAN CATHOLIC PARISH Public Service RIGHT OF WAY CONSTRUCTION ISSUED Phx nel Construction Company (FN) RIGHT OF WAY CONSTRUCTION ISSUED L ROBERT & DONNA (RS)	4 PRESCOTT 790 GAIL GARDNER WAY 111-11-077 GARDENLAND TRACT 1ST ADD 766 CHEROKEE RD 109-11-087L KEARLEY HEIGHTS	\$0.00 \$0.00 \$0.00 \$468,387.50 \$0.00 \$0.00
wner Name: SACRED HE ontractor Name: Arizona ROW2505-036 5/30/2025 5/22/2025 wner Name: Centurylink ontractor Name: The Fish ROW2505-037 5/30/2025 5/29/2025 wner Name: HALLOWELI	ART ROMAN CATHOLIC PARISH Public Service RIGHT OF WAY CONSTRUCTION ISSUED Phx nel Construction Company (FN) RIGHT OF WAY CONSTRUCTION ISSUED L ROBERT & DONNA (RS)	4 PRESCOTT 790 GAIL GARDNER WAY 111-11-077 GARDENLAND TRACT 1ST ADD 766 CHEROKEE RD 109-11-087L KEARLEY HEIGHTS RIGHT OF WAY/CONSTRUCTION Permits:	\$0.00 \$0.00 \$0.00 \$468,387.50 \$0.00 \$0.00 \$0.00
wner Name: SACRED HE ontractor Name: Arizona ROW2505-036 5/30/2025 5/22/2025 wner Name: Centurylink ontractor Name: The Fish ROW2505-037 5/30/2025 5/29/2025 wner Name: HALLOWELI	ART ROMAN CATHOLIC PARISH Public Service RIGHT OF WAY CONSTRUCTION ISSUED Phx nel Construction Company (FN) RIGHT OF WAY CONSTRUCTION ISSUED L ROBERT & DONNA (RS)	PRESCOTT         790 GAIL GARDNER WAY         111-11-077         GARDENLAND TRACT 1ST ADD         766 CHEROKEE RD         109-11-087L         KEARLEY HEIGHTS	\$0.00 \$0.00 \$0.00 \$468,387.50 \$0.00 \$0.00 \$0.00 \$0.00 <b>36</b> <b>\$679,285.39</b>
wner Name: SACRED HE ontractor Name: Arizona ROW2505-036 5/30/2025 5/22/2025 wner Name: Centurylink ontractor Name: The Fish ROW2505-037 5/30/2025 5/29/2025 wner Name: HALLOWELI	ART ROMAN CATHOLIC PARISH Public Service RIGHT OF WAY CONSTRUCTION ISSUED Phx nel Construction Company (FN) RIGHT OF WAY CONSTRUCTION ISSUED L ROBERT & DONNA (RS)	PRESCOTT         790 GAIL GARDNER WAY         111-11-077         GARDENLAND TRACT 1ST ADD         766 CHEROKEE RD         109-11-087L         KEARLEY HEIGHTS	\$0.00 \$0.00 \$0.00 \$468,387.50 \$0.00 \$0.00 \$0.00 <b>36</b> <b>\$679,285.39</b> <b>\$150.00</b>
wner Name: SACRED HE ontractor Name: Arizona ROW2505-036 5/30/2025 5/22/2025 wner Name: Centurylink ontractor Name: The Fish ROW2505-037 5/30/2025 5/29/2025 wner Name: HALLOWELL ontractor Name: PAP LLC	ART ROMAN CATHOLIC PARISH Public Service RIGHT OF WAY CONSTRUCTION ISSUED Phx nel Construction Company (FN) RIGHT OF WAY CONSTRUCTION ISSUED L ROBERT & DONNA (RS) C	4 PRESCOTT 790 GAIL GARDNER WAY 111-11-077 GARDENLAND TRACT 1ST ADD 766 CHEROKEE RD 109-11-087L KEARLEY HEIGHTS RIGHT OF WAY/CONSTRUCTION Permits: Valuation: Fees Charged: Fees Paid:	\$0.00 \$0.00 \$0.00 \$468,387.50 \$0.00 \$0.00 \$0.00 \$0.00 \$150.00 \$150.00

CITYOF PRESCOTT



**City of Prescott** 

Date Range Between 5/1/2025 and 6/30/2025

**Owner Name: WEST TTMM FAMILY TRUST** Contractor Name: Arizona Public Service

Everybody's Hometown

	Number of RIGH	T OF WAY/LICENSE AGREEMENT Permits:	1
		Valuation:	\$5,000.00
		Fees Charged:	\$0.00
		Fees Paid:	\$0.00
ROW2505-001	<b>RIGHT OF WAY</b>	2086 WILLOW CREEK RD	\$2,000.00
5/6/2025	MAINTENANCE	116-02-064B	\$0.00
5/1/2025	ISSUED	SANTA FE SPRINGS OFFICE PARK	\$0.00
vner Name: JSM LLC ntractor Name: Arizona P	ublic Service		
	Number of	RIGHT OF WAY/MAINTENANCE Permits:	1
		Valuation:	\$2,000.00
		Fees Charged:	\$0.00
		Fees Paid:	\$0.00
B2504-012	SIGNS	930 12TH PL	\$2,076.14
5/5/2025	FACE CHANGE	115-05-026	\$187.00
5/5/2025 4/4/2025	FACE CHANGE FINALED	115-05-026 WILLOW CREEK ROAD	\$187.00 \$187.00
	FINALED RYN H & MICHAEL A RS		
4/4/2025 vner Name: BORLAND CA	FINALED RYN H & MICHAEL A RS s Signs & Designs		
4/4/2025 vner Name: BORLAND CA	FINALED RYN H & MICHAEL A RS s Signs & Designs	WILLOW CREEK ROAD	\$187.00
4/4/2025 vner Name: BORLAND CA	FINALED RYN H & MICHAEL A RS s Signs & Designs	WILLOW CREEK ROAD	\$187.00 <b>1</b>
4/4/2025 vner Name: BORLAND CA	FINALED RYN H & MICHAEL A RS s Signs & Designs	WILLOW CREEK ROAD  Number of SIGNS/FACE CHANGE Permits: Valuation:	\$187.00 <b>1</b> \$2,076.14
4/4/2025 vner Name: BORLAND CA	FINALED RYN H & MICHAEL A RS s Signs & Designs	WILLOW CREEK ROAD Number of SIGNS/FACE CHANGE Permits: Valuation: Fees Charged:	\$187.00 1 \$2,076.14 \$187.00
4/4/2025 vner Name: BORLAND CA ntractor Name: Rick Beck	FINALED RYN H & MICHAEL A RS s Signs & Designs	WILLOW CREEK ROAD Number of SIGNS/FACE CHANGE Permits: Valuation: Fees Charged: Fees Paid:	\$187.00 1 \$2,076.14 \$187.00 \$187.00
4/4/2025 vner Name: BORLAND CA ntractor Name: Rick Beck B2504-111	FINALED RYN H & MICHAEL A RS s Signs & Designs	WILLOW CREEK ROAD Number of SIGNS/FACE CHANGE Permits: Valuation: Fees Charged: Fees Paid: 305 N MOUNT VERNON AVE UNIT 1	\$187.00 1 \$2,076.14 \$187.00 \$187.00 \$2,851.35
4/4/2025 vner Name: BORLAND CA ntractor Name: Rick Beck B <b>2504-111</b> 5/8/2025	FINALED RYN H & MICHAEL A RS s Signs & Designs	WILLOW CREEK ROAD Number of SIGNS/FACE CHANGE Permits: Valuation: Fees Charged: Fees Paid: 305 N MOUNT VERNON AVE UNIT 1 114-02-021	\$187.00 1 \$2,076.14 \$187.00 \$187.00 \$2,851.35 \$250.26
4/4/2025 vner Name: BORLAND CA ntractor Name: Rick Beck B2504-111 5/8/2025 4/30/2025 vner Name: VICE DANNY 8	FINALED RYN H & MICHAEL A RS s Signs & Designs	WILLOW CREEK ROAD Number of SIGNS/FACE CHANGE Permits: Valuation: Fees Charged: Fees Paid: 305 N MOUNT VERNON AVE UNIT 1 114-02-021	\$187.00 1 \$2,076.14 \$187.00 \$187.00 \$2,851.35 \$250.26
4/4/2025 vner Name: BORLAND CA ntractor Name: Rick Beck B2504-111 5/8/2025 4/30/2025 vner Name: VICE DANNY & ntractor Name: A and B S	FINALED RYN H & MICHAEL A RS s Signs & Designs I SIGNS MONUMENT ISSUED & CINDY RS ign Company Inc	WILLOW CREEK ROAD Number of SIGNS/FACE CHANGE Permits: Valuation: Fees Charged: Fees Paid: 305 N MOUNT VERNON AVE UNIT 1 114-02-021 MOELLER ADDITION	\$187.00 1 \$2,076.14 \$187.00 \$187.00 \$2,851.35 \$250.26 \$250.26

**Owner Name: OASYS INVESTMENTS LLC** Contractor Name: A and B Sign Company Inc

**City of Prescott** Date Range Between 5/1/2025 and 6/30/2025

		Number of SIGNS/MONUMENT Permits:	2
		Valuation:	\$6,637.76
		Fees Charged:	\$437.26
		Fees Paid:	\$437.26
B2505-020	SIGNS	6735 INTER CAL WAY	\$38,424.90
5/21/2025	MULTIPLE SIGNS	103-50-006	\$315.26
5/5/2025	ISSUED	PRESCOTT AIRPARK UNIT 3	\$315.26
owner Name: ESTER C CON ontractor Name: A and B			
B2505-062	SIGNS	746 MILLER VALLEY RD	\$12,275.79
5/23/2025	MULTIPLE SIGNS	113-06-054	\$380.26
5/14/2025	ISSUED		\$380.26
wner Name: VALLEY NATI			
ontractor Name: Advance	d Signs and Lighting		
ontractor Name: Advance		nber of SIGNS/MULTIPLE SIGNS Permits:	2
ontractor Name: Advance		nber of SIGNS/MULTIPLE SIGNS Permits: Valuation:	2 \$50,700.69
ontractor Name: Advance			
ontractor Name: Advance		Valuation:	\$50,700.69
ontractor Name: Advance		Valuation: Fees Charged:	\$50,700.69 \$695.52
	Nur	Valuation: Fees Charged: Fees Paid:	\$50,700.69 \$695.52 \$695.52
B2504-083	Nur SIGNS	Valuation: Fees Charged: Fees Paid: 1241 IRON SPRINGS RD	\$50,700.69 \$695.52 \$695.52 \$1,083.81
<b>B2504-083</b> 5/2/2025	Nur SIGNS WALL MOUNT ISSUED 55 SHOPS LLC	Valuation: Fees Charged: Fees Paid: 1241 IRON SPRINGS RD	\$50,700.69 \$695.52 \$695.52 \$1,083.81 \$315.26
<b>B2504-083</b> 5/2/2025 4/23/2025 Wwner Name: IRON SPRING	Nur SIGNS WALL MOUNT ISSUED 55 SHOPS LLC	Valuation: Fees Charged: Fees Paid: 1241 IRON SPRINGS RD	\$50,700.69 \$695.52 \$695.52 \$1,083.81 \$315.26
<b>B2504-083</b> 5/2/2025 4/23/2025 Owner Name: IRON SPRING ontractor Name: Morgan	SIGNS WALL MOUNT ISSUED SS SHOPS LLC Sign Company	Valuation: Fees Charged: Fees Paid: 1241 IRON SPRINGS RD 115-08-079A	\$50,700.69 \$695.52 \$695.52 \$1,083.81 \$315.26 \$315.26
<b>B2504-083</b> 5/2/2025 4/23/2025 Owner Name: IRON SPRING Contractor Name: Morgan <b>B2504-104</b>	SIGNS WALL MOUNT ISSUED SS SHOPS LLC Sign Company SIGNS	Valuation: Fees Charged: Fees Paid: 1241 IRON SPRINGS RD 115-08-079A 377 N MONTEZUMA ST UNIT 106	\$50,700.69 \$695.52 \$695.52 \$1,083.81 \$315.26 \$315.26 \$315.26
<b>B2504-083</b> 5/2/2025 4/23/2025 Owner Name: IRON SPRING ontractor Name: Morgan <b>B2504-104</b> 5/2/2025	Nur SIGNS WALL MOUNT ISSUED SS SHOPS LLC Sign Company SIGNS WALL MOUNT ISSUED KETPLACE INVESTORS LLC	Valuation: Fees Charged: Fees Paid: 1241 IRON SPRINGS RD 115-08-079A 377 N MONTEZUMA ST UNIT 106 113-18-003B	\$50,700.69 \$695.52 \$695.52 \$1,083.81 \$315.26 \$315.26 \$8,335.25 \$315.26
<b>B2504-083</b> 5/2/2025 4/23/2025 Owner Name: IRON SPRING ontractor Name: Morgan <b>B2504-104</b> 5/2/2025 4/28/2025 Owner Name: DEPOT MAR	Nur SIGNS WALL MOUNT ISSUED SS SHOPS LLC Sign Company SIGNS WALL MOUNT ISSUED KETPLACE INVESTORS LLC	Valuation: Fees Charged: Fees Paid: 1241 IRON SPRINGS RD 115-08-079A 377 N MONTEZUMA ST UNIT 106 113-18-003B	\$50,700.69 \$695.52 \$695.52 \$1,083.81 \$315.26 \$315.26 \$8,335.25 \$315.26
<b>B2504-083</b> 5/2/2025 4/23/2025 Owner Name: IRON SPRING ontractor Name: Morgan <b>B2504-104</b> 5/2/2025 4/28/2025 Owner Name: DEPOT MAR ontractor Name: A and B S	Nur SIGNS WALL MOUNT ISSUED SS SHOPS LLC Sign Company SIGNS WALL MOUNT ISSUED KETPLACE INVESTORS LLC Sign Company Inc	Valuation: Fees Charged: Fees Paid: 1241 IRON SPRINGS RD 115-08-079A 377 N MONTEZUMA ST UNIT 106 113-18-003B PRESCOTT DEPOT MARKETPLACE	\$50,700.69 \$695.52 \$695.52 \$1,083.81 \$315.26 \$315.26 \$315.26 \$315.26 \$315.26 \$315.26



CITY OF PRESCOTT

**City of Prescott** 

CITY OF PRESCOTT Everybody's Hometown

Date Range Between 5/1/2025 and 6/30/2025

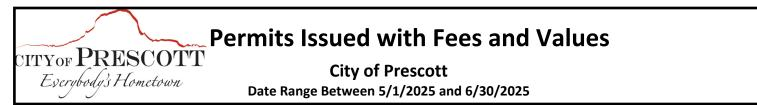
#### **Owner Name: GURLEY STREET PARTNERS LLC** Contractor Name: Abe's Original Signs & Designs

B2505-093	SIGNS	555 MILLER VALLEY RD	\$5,587.66	_
5/28/2025	WALL MOUNT	113-07-025A	\$315.26	
5/21/2025	ISSUED	BRANNEN TRACT	\$315.26	

Owner Name: GPG PRESCOTT OWNER LLC Contractor Name: J1 Sign Installations

	Nun	nber of SIGNS/WALL MOUNT Permits:	4
		Valuation:	\$20,057.30
		Fees Charged:	\$1,261.04
		Fees Paid:	\$1,261.04
B2404-163	SINGLE FAMILY RESIDENTIAL AND DUPLEXES	2053 JUPITER LN	\$150,949.00
5/13/2025	ADDITION	116-15-054	\$2,898.95
4/25/2024	ISSUED	STARLITE	\$2,898.95
	JAMES W M & CATHERINE F RS Brothers Construction LLC		
B2405-167	SINGLE FAMILY RESIDENTIAL AND DUPLEXES	1111 NORRIS RD	\$65,000.00
5/2/2025	ADDITION	111-12-075D	\$1,850.38
5/21/2024	ISSUED	LINCOLN PARK TRACT	\$1,850.38
Owner Name: MARSHA Contractor Name: Nicol	LL NICOLE S e Marshall - OWNER BUILDER		
B2412-189	SINGLE FAMILY RESIDENTIAL AND DUPLEXES	151 E SOARING AVE	\$272,539.00
5/5/2025	ADDITION	105-08-366A	\$4,044.74
12/31/2024	ISSUED	ESTANCIA DE PRESCOTT PHASE 2 REPLAT LOTS 50 & 51	\$4,044.74
Owner Name: FERNAND Contractor Name: Bella			
B2503-026	SINGLE FAMILY RESIDENTIAL AND DUPLEXES	706 FAIRVIEW AVE	\$80,000.00
5/21/2025	ADDITION	109-07-045	\$957.00
3/10/2025	ISSUED	RIDGEWOOD HEIGHTS	\$957.00
Owner Name: STELMAC Contractor Name: Bella	CH JOHN J III & NICOLE JT Construction Inc		
B2503-046	SINGLE FAMILY RESIDENTIAL AND DUPLEXES	901 WINDING SPRUCE WAY	\$80,000.00
5/13/2025	ADDITION	108-20-123	\$907.00





#### 3/13/2025 ISSUED

FOREST RIDGE AT HASSAYAMPA

Owner Name: MEEKS HINES FAMILY TRUST Contractor Name: Prescott Culture Construction LLC

Nu	Number of SINGLE FAMILY RESIDENTIAL AND DUPLEXES/ADDITION Permits:		5
	Valuation:		\$648,488.00
		Fees Charged:	\$10,658.07
		Fees Paid:	\$10,658.07
B2407-160	SINGLE FAMILY RESIDENTIAL AND DUPLEXES	248 S VIRGINIA ST	\$276,512.00
5/5/2025	NEW DUPLEX	110-01-080	\$3,670.89
7/28/2024	ISSUED	EAST PRESCOTT ADD	\$3,670.89

Owner Name: ZORICH ROBERT Contractor Name: Robert Zorich- OWNER BUILDER

Number of SINGLE FAMILY RESIDENTIAL AND DUPLEXES/NEW DUPLEX Permits:		1	
	Valuation:		\$276,512.00
		Fees Charged:	\$3,670.89
		Fees Paid:	\$3,670.89
B2503-072	SINGLE FAMILY RESIDENTIAL AND DUPLEXES	710 S GRANITE ST UNIT 5	\$30,000.00
5/5/2025	NEW MANUFACTURED BUILDING	109-15-022C	\$344.50
3/20/2025	ISSUED	PRESCOTT ORIGINAL TOWNSITE	\$344.50
er Name: POLSIN F actor Name: 1988			
B2504-110	SINGLE FAMILY RESIDENTIAL	740 DAMERON DR	\$30,000.00
<b>B2504-110</b> 5/29/2025	SINGLE FAMILY RESIDENTIAL AND DUPLEXES NEW MANUFACTURED BUILDING	740 DAMERON DR 113-05-104	\$30,000.00 \$408.63

Number of SING	mber of SINGLE FAMILY RESIDENTIAL AND DUPLEXES/NEW MANUFACTURED BUILDING Permits:		
		Valuation:	\$60,000.00
		Fees Charged:	\$753.13
		Fees Paid:	\$753.13
B2310-211	SINGLE FAMILY RESIDENTIAL AND DUPLEXES	495 PALMER PL W	\$429,604.00
5/22/2025	NEW SINGLE FAMILY	110-03-090	\$17,360.01

Pe	ermits Issued with Fees and Values
CITY OF PRESCOTT	City of Prescott
Everybody's Hometown	Date Range Between 5/1/2025 and 6/30/2025

Date Range Between 5/1/2025 and 6/30/2025

10/17/2023	ISSUED	PALMER HILL	\$17,360.01
Owner Name: NEWPOF Contractor Name: Norr	RT HEIGHTS HOLDINGS LLC nan Knoll		
B2405-017	SINGLE FAMILY RESIDENTIAL AND DUPLEXES	412 S ALARCON ST	\$529,759.00
5/2/2025	NEW SINGLE FAMILY	109-04-081E	\$18,172.67
5/3/2024	ISSUED		\$18,172.67
Dwner Name: LEE GER Contractor Name: DMX	ALD & ANTONINA FAMILY TRUST		
B2407-085	SINGLE FAMILY RESIDENTIAL AND DUPLEXES	1293 WESTRIDGE DR	\$910,512.00
5/20/2025	NEW SINGLE FAMILY	111-11-084G	\$21,752.22
7/15/2024	ISSUED		\$21,752.22
Owner Name: YOUNG J Contractor Name: SJ Ho	OHNNY L & TARA L (RS) omes LLC		
B2408-137	SINGLE FAMILY RESIDENTIAL AND DUPLEXES	1558 VIA LINDA LN	\$1,436,409.00
			400.004.00
5/28/2025	NEW SINGLE FAMILY	105-08-393A	\$33,904.69
5/28/2025 8/28/2024	NEW SINGLE FAMILY ISSUED	ESTANCIA DE PRESCOTT REPLAT PHASE 1 LOT 12 & PHASE 2 LOTS 75-	\$33,904.69 \$33,904.69
8/28/2024 Dwner Name: KNOLL N		ESTANCIA DE PRESCOTT REPLAT	
8/28/2024 Dwner Name: KNOLL N	ISSUED ORMAN LIVING TRUST	ESTANCIA DE PRESCOTT REPLAT PHASE 1 LOT 12 & PHASE 2 LOTS 75-	
8/28/2024 Dwner Name: KNOLL N Contractor Name: NEW	ISSUED ORMAN LIVING TRUST PORT HEIGHTS HOLDINGS LLC SINGLE FAMILY RESIDENTIAL	ESTANCIA DE PRESCOTT REPLAT PHASE 1 LOT 12 & PHASE 2 LOTS 75- 77	\$33,904.69
8/28/2024 Dwner Name: KNOLL N Contractor Name: NEW B2409-067	ISSUED ORMAN LIVING TRUST PORT HEIGHTS HOLDINGS LLC SINGLE FAMILY RESIDENTIAL AND DUPLEXES	ESTANCIA DE PRESCOTT REPLAT PHASE 1 LOT 12 & PHASE 2 LOTS 75- 77 2325 CYCLORAMA DR	\$33,904.69 \$312,576.00
8/28/2024 Dwner Name: KNOLL N Contractor Name: NEW B2409-067 5/14/2025 9/16/2024 Dwner Name: KNOLL N	ISSUED ORMAN LIVING TRUST PORT HEIGHTS HOLDINGS LLC SINGLE FAMILY RESIDENTIAL AND DUPLEXES NEW SINGLE FAMILY	ESTANCIA DE PRESCOTT REPLAT PHASE 1 LOT 12 & PHASE 2 LOTS 75- 77 2325 CYCLORAMA DR 116-01-036	\$33,904.69 \$312,576.00 \$15,093.68
8/28/2024 Dwner Name: KNOLL N Contractor Name: NEW B2409-067 5/14/2025 9/16/2024 Dwner Name: KNOLL N	ISSUED ORMAN LIVING TRUST PORT HEIGHTS HOLDINGS LLC SINGLE FAMILY RESIDENTIAL AND DUPLEXES NEW SINGLE FAMILY ISSUED ORMAN RESTATED LIVING TRUST	ESTANCIA DE PRESCOTT REPLAT PHASE 1 LOT 12 & PHASE 2 LOTS 75- 77 2325 CYCLORAMA DR 116-01-036	\$33,904.69 \$312,576.00 \$15,093.68
8/28/2024 Dwner Name: KNOLL N Contractor Name: NEW B2409-067 5/14/2025 9/16/2024 Dwner Name: KNOLL N Contractor Name: NEW	ISSUED ORMAN LIVING TRUST PORT HEIGHTS HOLDINGS LLC SINGLE FAMILY RESIDENTIAL AND DUPLEXES NEW SINGLE FAMILY ISSUED ORMAN RESTATED LIVING TRUST PORT HEIGHTS HOLDINGS LLC SINGLE FAMILY RESIDENTIAL	ESTANCIA DE PRESCOTT REPLAT PHASE 1 LOT 12 & PHASE 2 LOTS 75- 77 2325 CYCLORAMA DR 116-01-036 COUNTRY VILLAGE	\$33,904.69 \$312,576.00 \$15,093.68 \$15,093.68
8/28/2024 Dwner Name: KNOLL N Contractor Name: NEW B2409-067 5/14/2025 9/16/2024 Dwner Name: KNOLL N Contractor Name: NEW B2410-092	ISSUED ORMAN LIVING TRUST /PORT HEIGHTS HOLDINGS LLC SINGLE FAMILY RESIDENTIAL AND DUPLEXES NEW SINGLE FAMILY ISSUED ORMAN RESTATED LIVING TRUST /PORT HEIGHTS HOLDINGS LLC SINGLE FAMILY RESIDENTIAL AND DUPLEXES	ESTANCIA DE PRESCOTT REPLAT PHASE 1 LOT 12 & PHASE 2 LOTS 75- 77 2325 CYCLORAMA DR 116-01-036 COUNTRY VILLAGE 1918 THUMB BUTTE RD	\$33,904.69 \$312,576.00 \$15,093.68 \$15,093.68 \$583,334.00
8/28/2024 Dwner Name: KNOLL N Contractor Name: NEW B2409-067 5/14/2025 9/16/2024 Dwner Name: KNOLL N Contractor Name: NEW B2410-092 5/20/2025 10/23/2024 Dwner Name: DOW CA	ISSUED ORMAN LIVING TRUST PORT HEIGHTS HOLDINGS LLC SINGLE FAMILY RESIDENTIAL AND DUPLEXES NEW SINGLE FAMILY ISSUED ORMAN RESTATED LIVING TRUST PORT HEIGHTS HOLDINGS LLC SINGLE FAMILY RESIDENTIAL AND DUPLEXES NEW SINGLE FAMILY	ESTANCIA DE PRESCOTT REPLAT PHASE 1 LOT 12 & PHASE 2 LOTS 75- 77 2325 CYCLORAMA DR 116-01-036 COUNTRY VILLAGE 1918 THUMB BUTTE RD 111-04-004D W.W. KNAPP TRACT LOT 3 REVISION	\$33,904.69 \$312,576.00 \$15,093.68 \$15,093.68 \$583,334.00 \$19,101.09
8/28/2024 Dwner Name: KNOLL N Contractor Name: NEW B2409-067 5/14/2025 9/16/2024 Dwner Name: KNOLL N Contractor Name: NEW B2410-092 5/20/2025 10/23/2024 Dwner Name: DOW CA	ISSUED ORMAN LIVING TRUST PORT HEIGHTS HOLDINGS LLC SINGLE FAMILY RESIDENTIAL AND DUPLEXES NEW SINGLE FAMILY ISSUED ORMAN RESTATED LIVING TRUST PORT HEIGHTS HOLDINGS LLC SINGLE FAMILY RESIDENTIAL AND DUPLEXES NEW SINGLE FAMILY ISSUED MERON S & AMIE M RS	ESTANCIA DE PRESCOTT REPLAT PHASE 1 LOT 12 & PHASE 2 LOTS 75- 77 2325 CYCLORAMA DR 116-01-036 COUNTRY VILLAGE 1918 THUMB BUTTE RD 111-04-004D W.W. KNAPP TRACT LOT 3 REVISION	\$33,904.69 \$312,576.00 \$15,093.68 \$15,093.68 \$583,334.00 \$19,101.09
8/28/2024 Dwner Name: KNOLL N Contractor Name: NEW B2409-067 5/14/2025 9/16/2024 Dwner Name: KNOLL N Contractor Name: NEW B2410-092 5/20/2025 10/23/2024 Dwner Name: DOW CA Contractor Name: Thor	ISSUED ORMAN LIVING TRUST PORT HEIGHTS HOLDINGS LLC SINGLE FAMILY RESIDENTIAL AND DUPLEXES NEW SINGLE FAMILY ISSUED ORMAN RESTATED LIVING TRUST PORT HEIGHTS HOLDINGS LLC SINGLE FAMILY RESIDENTIAL AND DUPLEXES NEW SINGLE FAMILY ISSUED MERON S & AMIE M RS nas Builders of Prescott LLC	ESTANCIA DE PRESCOTT REPLAT PHASE 1 LOT 12 & PHASE 2 LOTS 75- 77 2325 CYCLORAMA DR 116-01-036 COUNTRY VILLAGE 1918 THUMB BUTTE RD 111-04-004D W.W. KNAPP TRACT LOT 3 REVISION OF PLAT	\$33,904.69 \$312,576.00 \$15,093.68 \$15,093.68 \$583,334.00 \$19,101.09 \$19,101.09 \$19,101.09





**City of Prescott** Date Range Between 5/1/2025 and 6/30/2025

Owner Name: KANIA FAMILY REVOCABLE TRUST Contractor Name: Jalnad Inc

B2411-108	SINGLE FAMILY RESIDENTIAL AND DUPLEXES	510 W ROSSER ST	\$344,686.00
5/29/2025	NEW SINGLE FAMILY	116-12-004B	\$16,156.98
11/25/2024	ISSUED		\$16,156.98
Owner Name: NAG HOL Contractor Name: Prim			
B2412-062	SINGLE FAMILY RESIDENTIAL AND DUPLEXES	132 E SOARING AVE	\$646,029.00
5/13/2025	NEW SINGLE FAMILY	105-08-344	\$19,682.61
12/13/2024	ISSUED	ESTANCIA DE PRESCOTT PHASE 2	\$19,682.61
Owner Name: ACTIVE B Contractor Name: ACTI			
B2412-079	SINGLE FAMILY RESIDENTIAL AND DUPLEXES	1324 NEWPORT RIDGE DR	\$344,686.00
5/19/2025	NEW SINGLE FAMILY	110-05-126	\$15,797.87
12/17/2024	ISSUED	NEWPORT HEIGHTS UNITS 1 & 2	\$15,797.87
Dwner Name: Norman Contractor Name: Prim			
B2412-109	SINGLE FAMILY RESIDENTIAL AND DUPLEXES	449 PALMER PL E	\$603,285.00
5/28/2025	NEW SINGLE FAMILY	110-03-101	\$19,407.08
12/24/2024	ISSUED	PALMER HILL	\$19,407.08
	T HEIGHTS HOLDINGS LLC PORT HEIGHTS HOLDINGS LLC		
B2412-112	SINGLE FAMILY RESIDENTIAL AND DUPLEXES	1949 VENTNOR CIR	\$526,675.00
5/29/2025	NEW SINGLE FAMILY	105-09-391	\$18,256.25
12/26/2024	ISSUED	CLIFF ROSE UNIT 4 PHASE B	\$18,256.25
Owner Name: TERMINE Contractor Name: 928 (	JOHN C & DIANA M JT Custom Builders LLC		
B2412-113	SINGLE FAMILY RESIDENTIAL AND DUPLEXES	1616 SATELLITE CT	\$351,246.00
5/13/2025	NEW SINGLE FAMILY	116-12-151	\$15,846.54
12/26/2024	ISSUED	STARDUST ESTATES AMENDED	\$15,846.54
	LEY HOMES & INVESTMENTS LLC Valley Homes and Investments LLC		
B2412-118	SINGLE FAMILY RESIDENTIAL AND DUPLEXES	2108 LAKEWOOD DR	\$483,059.00



**City of Prescott** Date Range Between 5/1/2025 and 6/30/2025

	Date Range Be	tween 5/1/2025 and 6/30/2025	
5/12/2025	NEW SINGLE FAMILY	105-03-380	\$17,834.07
12/27/2024	ISSUED	PINNACLE ESTATES	\$17,834.07
Owner Name: SMOKET Contractor Name: Forn	REE PROPERTIES LLC ara and Associates Inc Realtors		
B2412-119	SINGLE FAMILY RESIDENTIAL AND DUPLEXES	5231 STACKING STONE TRL	\$661,433.00
5/14/2025	NEW SINGLE FAMILY	103-69-522	\$19,556.10
12/27/2024	ISSUED	GRANITE DELLS ESTATES PHASE 3B	\$19,556.10
Owner Name: WYMOR Contractor Name: R E S	E JOHN D REVOCABLE TRUST		
B2412-129	SINGLE FAMILY RESIDENTIAL AND DUPLEXES	1405 CLAIBORNE CIR	\$606,058.00
5/1/2025	NEW SINGLE FAMILY	105-11-098	\$20,363.79
12/30/2024	ISSUED	ESTATES UNIT 1 AT PRESCOTT LAKES	\$20,363.79
Owner Name: MCKOW Contractor Name: MC E	N JOHN A & SHELLEY E RS Builders LLC		
B2412-144	SINGLE FAMILY RESIDENTIAL AND DUPLEXES	405 W DELANO AVE	\$278,588.00
5/20/2025	NEW SINGLE FAMILY	116-12-015C	\$15,261.05
12/30/2024	ISSUED		\$15,261.05
Owner Name: HAYWOO Contractor Name: SJ Ho			
B2502-031	SINGLE FAMILY RESIDENTIAL AND DUPLEXES	1346 OAK STONE CT	\$696,518.00
5/7/2025	NEW SINGLE FAMILY	115-07-118A	\$37,192.27
2/6/2025	ISSUED	PRESERVE AT PRESCOTT PHASE 5	\$37,192.27
	E DAVID & JENNIFER FAMILY TRUST d Sansone- Owner Builder		
B2502-159	SINGLE FAMILY RESIDENTIAL AND DUPLEXES	1010 JOSEPH ST	\$288,526.00
5/6/2025	NEW SINGLE FAMILY	107-14-077A	\$7,916.83
2/20/2025	ISSUED	MILE HIGH PROPERTIES 3	\$7,916.83
Owner Name: CORONE Contractor Name: Adar	L FAMILY TRUST n Coronel- Owner Builder		
Number of SI	NGLE FAMILY RESIDENTIAL AND DU	PLEXES/NEW SINGLE FAMILY Permits:	19
		Valuation:	\$11,171,543.00
		Fees Charged:	\$372,703.48
		Fees Paid:	\$372,703.48

CITY OF PRESCOTT

**City of Prescott** Date Range Between 5/1/2025 and 6/30/2025

B2502-119	SINGLE FAMILY RESIDENTIAL AND DUPLEXES	129 N MARINA ST	\$150,000.00
5/6/2025	REMODEL	113-16-075	\$1,365.50
2/12/2025	ISSUED	PRESCOTT ORIGINAL TOWNSITE	\$1,365.50
owner Name: HUNTER ontractor Name: Presc	MASON LLC cotts Best Construction, Inc.		
B2503-068	SINGLE FAMILY RESIDENTIAL AND DUPLEXES	203 W SOARING AVE	\$26,049.23
5/6/2025	REMODEL	105-08-116A	\$494.27
3/19/2025	ISSUED	EAGLE RIDGE REPLAT LOTS 29-110	\$494.27
Owner Name: GREEN R Contractor Name: Sunb	OBIN S & TERESE H TRUST urst Patios LLC		
B2503-084	SINGLE FAMILY RESIDENTIAL AND DUPLEXES	2910 W CRESTVIEW DR	\$26,476.00
5/5/2025	REMODEL	100-23-074	\$543.54
3/21/2025	ISSUED	KINGSWOOD ESTATES UNIT 3	\$543.54
	NO JOHN J & LAURA S TRUST Zambrano - OWNER BUILDER		
B2504-034	SINGLE FAMILY RESIDENTIAL AND DUPLEXES	744 CITY LIGHTS	\$31,500.00
5/1/2025	REMODEL	110-17-019	\$385.98
	-		1
4/9/2025	ISSUED	FOOTHILLS	\$385.98
wner Name: HICKMAN	ISSUED N BILLY GREY & LISA LOUISE RS	FOOTHILLS	
wner Name: HICKMAN	ISSUED N BILLY GREY & LISA LOUISE RS	FOOTHILLS 4715 SHARP SHOOTER WAY	
wner Name: HICKMAN ontractor Name: Triple	ISSUED N BILLY GREY & LISA LOUISE RS E Construction Inc SINGLE FAMILY RESIDENTIAL		\$385.98
wner Name: HICKMAN ontractor Name: Triple B2504-046	ISSUED N BILLY GREY & LISA LOUISE RS E Construction Inc SINGLE FAMILY RESIDENTIAL AND DUPLEXES	4715 SHARP SHOOTER WAY	\$385.98 \$74,406.00
wner Name: HICKMAN ontractor Name: Triple <b>B2504-046</b> 5/29/2025 4/14/2025 wner Name: GRACE M	ISSUED N BILLY GREY & LISA LOUISE RS E Construction Inc SINGLE FAMILY RESIDENTIAL AND DUPLEXES REMODEL ISSUED IARK A & ROBIN L RS	4715 SHARP SHOOTER WAY 103-17-454	\$385.98 \$74,406.00 \$748.34
wner Name: HICKMAN ontractor Name: Triple <b>B2504-046</b> 5/29/2025 4/14/2025 wner Name: GRACE M	ISSUED N BILLY GREY & LISA LOUISE RS E Construction Inc SINGLE FAMILY RESIDENTIAL AND DUPLEXES REMODEL ISSUED IARK A & ROBIN L RS	4715 SHARP SHOOTER WAY 103-17-454	\$385.98 \$74,406.00 \$748.34
wner Name: HICKMAN ontractor Name: Triple <b>B2504-046</b> 5/29/2025 4/14/2025 wner Name: GRACE M ontractor Name: Edge	ISSUED N BILLY GREY & LISA LOUISE RS E Construction Inc SINGLE FAMILY RESIDENTIAL AND DUPLEXES REMODEL ISSUED NARK A & ROBIN L RS wood Construction Inc SINGLE FAMILY RESIDENTIAL	4715 SHARP SHOOTER WAY 103-17-454 YAVAPAI HILLS UNIT 9 PHASE 3	\$385.98 \$74,406.00 \$748.34 \$748.34
wner Name: HICKMAN ontractor Name: Triple B2504-046 5/29/2025 4/14/2025 wner Name: GRACE M ontractor Name: Edger B2504-050	ISSUED N BILLY GREY & LISA LOUISE RS E Construction Inc SINGLE FAMILY RESIDENTIAL AND DUPLEXES REMODEL ISSUED NARK A & ROBIN L RS wood Construction Inc SINGLE FAMILY RESIDENTIAL AND DUPLEXES	4715 SHARP SHOOTER WAY 103-17-454 YAVAPAI HILLS UNIT 9 PHASE 3 5036 CACTUS PL	\$385.98 \$74,406.00 \$748.34 \$748.34 \$12,000.00
Owner Name: HICKMAN Contractor Name: Triple B2504-046 5/29/2025 4/14/2025 Owner Name: GRACE M Contractor Name: Edge B2504-050 5/7/2025 4/15/2025 Owner Name: Dan and	ISSUED A BILLY GREY & LISA LOUISE RS A CONSTRUCTION INC SINGLE FAMILY RESIDENTIAL AND DUPLEXES REMODEL ISSUED SINGLE FAMILY RESIDENTIAL AND DUPLEXES REMODEL ISSUED	4715 SHARP SHOOTER WAY 103-17-454 YAVAPAI HILLS UNIT 9 PHASE 3 5036 CACTUS PL 103-20-012 YAVAPAI HILLS UNIT 1 PHASE 1	\$385.98 \$74,406.00 \$748.34 \$748.34 \$12,000.00 \$402.00
owner Name: HICKMAN ontractor Name: Triple B2504-046 5/29/2025 4/14/2025 Wener Name: GRACE M ontractor Name: Edge B2504-050 5/7/2025 4/15/2025	ISSUED N BILLY GREY & LISA LOUISE RS E Construction Inc SINGLE FAMILY RESIDENTIAL AND DUPLEXES REMODEL ISSUED MARK A & ROBIN L RS wood Construction Inc SINGLE FAMILY RESIDENTIAL AND DUPLEXES REMODEL ISSUED Marci Hurlbert	4715 SHARP SHOOTER WAY 103-17-454 YAVAPAI HILLS UNIT 9 PHASE 3 5036 CACTUS PL 103-20-012 YAVAPAI HILLS UNIT 1 PHASE 1	\$385.98 \$74,406.00 \$748.34 \$748.34 \$12,000.00 \$402.00

CITY OF PRESCOTT



Permits Issued with Fees and Values				
CITYOF PRESCOTT Everybody's Hometown Date Range Between 5/1/2025 and 6/30/2025				
4/28/2025	ISSUED	EAGLE RIDGE UNIT 3	\$243.09	
Owner Name: HARCHAR DON & HEIDI & Contractor Name: Arizona Foundation Solutions LLC				
B2505-034	SINGLE FAMILY RESIDENTIAL AND DUPLEXES	1061 GRAZER LN	\$19,024.00	
5/27/2025	REMODEL	103-18-274	\$210.54	
5/8/2025	ISSUED	YAVAPAI HILLS UNIT 9 PHASES 1 & 2	\$210.54	
	CKSON MARY L & GENE W JT ona Foundation Solutions LLC			
Nu	Imber of SINGLE FAMILY RESIDENT	IAL AND DUPLEXES/REMODEL Permits:	8	
		Valuation:	\$362,734.23	
		Fees Charged:	\$4,393.26	
		Fees Paid:	\$4,393.26	
B2505-005	SINGLE FAMILY RESIDENTIAL AND DUPLEXES	699 N LAKEVIEW DR	\$10,000.00	
5/29/2025	SWIMMING POOL	106-20-025C	\$172.00	
5/1/2025	ISSUED	WILLOW CREEK HEIGHTS REPLAT LOT 15	\$172.00	
Owner Name: GANGEL Contractor Name: Allied	JOHN ROBERT & JANET DIANA RS d Electric LLC			
Number of	SINGLE FAMILY RESIDENTIAL AND	DUPLEXES/SWIMMING POOL Permits:	1	
		Valuation:	\$10,000.00	
		Fees Charged:	\$172.00	
		Fees Paid:	\$172.00	
ENG2505-001	UTILITY MISC	6571 INTER CAL WAY	\$0.00	
5/14/2025	HYDRANT TEST	103-50-041	\$160.33	
5/1/2025	FINALED	PRESCOTT AIRPARK UNIT 6	\$160.33	
Owner Name: CUSTOM Contractor Name: B & V	GRANITE WORKS LLC W Fire Security Systems LLC			
ENG2505-003	UTILITY MISC	501 SALLY LN	\$350.00	
5/6/2025	HYDRANT TEST	109-10-036L	\$160.33	
5/5/2025	FINALED		\$160.33	
Owner Name: PONDER Contractor Name: Arizo				
ENG2505-008	UTILITY MISC	6215 WILLOW CREEK RD	\$0.00	
5/13/2025	HYDRANT TEST	102-20-001F	\$160.33	
5/12/2025	CLOSED		\$160.33	

City of Prescott

Date Range Between 5/1/2025 and 6/30/2025

## Owner Name: CANYON BIBLE CHURCH OF PRESCOTT INC Contractor Name: Sun State Builders

CITY OF PRESCOTT

Everybody's Hometown

ENG2505-009	UTILITY MISC	6058 JENNA LN	\$0.00
5/13/2025	HYDRANT TEST	102-05-234	\$160.33
5/13/2025	FINALED	SOUTH RANCH UNIT 1A	\$160.33
Owner Name: DEEP WELL R Contractor Name: EJ ENGIN	ANCH PROPERTY OWNERS A EERING GROUP, INC	SSOCIATION	
ENG2505-011	UTILITY MISC	1315 AUTO PARK DR	\$1.00
5/14/2025	HYDRANT TEST	102-05-032T	\$160.33
5/14/2025	FINALED		\$160.33
ontractor Name: CEDARWOOD ontractor Name: Sun state			
ENG2505-012	UTILITY MISC	1227 SIERRY PEAKS DR	\$0.00
5/16/2025	HYDRANT TEST	111-04-128	\$53.87
5/14/2025	FINALED	HERITAGE UNIT 3 PHASE 1	\$53.87
Owner Name: KAFFKA JAME Contractor Name: B & W Fir	ES & MARIAH FAMILY TRUST re Security Systems LLC		
ENG2505-014	UTILITY MISC	510 W ROSSER ST	\$10,000.00
5/20/2025	HYDRANT TEST	116-12-004B	\$53.87
5/19/2025	ISSUED		\$53.87
owner Name: NAG HOLDIN ontractor Name: 5 Alarm N			
ENG2505-015	UTILITY MISC	449 PALMER PL E	\$10,000.00
5/20/2025	HYDRANT TEST	110-03-101	\$53.87
5/20/2025	ISSUED	PALMER HILL	\$53.87
owner Name: NEWPORT HE ontractor Name: 5 Alarm N			
ENG2505-019	UTILITY MISC	636 DAMERON DR UNIT D	\$7,000.00
5/27/2025	HYDRANT TEST	113-08-028A	\$160.33
5/22/2025	ISSUED	DAMERON TRACT AMENDED 1 BLK 13	\$160.33
wner Name: Pelleco Home ontractor Name: 5 Alarm N	-		
ENG2505-020	UTILITY MISC	3225 LAKESIDE VILLAGE	\$0.00
5/28/2025	HYDRANT TEST	106-47-332	\$160.33
5/27/2025	ISSUED	RESERVE AT WILLOW HILLS COMM CENTER	\$160.33
wner Name <sup>,</sup> REDEOOT PR			

Owner Name: REDFOOT PROPERTIES LLC Contractor Name: B & W Fire Security Systems LLC



#### **City of Prescott** Date Range Between 5/1/2025 and 6/30/2025

ENG2505-021	UTILITY MISC	4045 THUNDERING HERD	\$0.00	
5/30/2025	HYDRANT TEST	103-18-087	\$53.87	
5/28/2025	ISSUED	YAVAPAI HILLS UNIT 7	\$53.87	
Owner Name: ADAMSON GREGORY RYAN & QUINCI A (RS)				

Contractor Name: B & W Fire Security Systems LLC

CITY OF PRESCOTT

Everybody's Hometown

	Number of UTILITY MISC/HYDRANT TEST Permits:		11
		Valuation:	\$27,351.00
		Fees Charged:	\$1,337.79
		Fees Paid:	\$1,337.79
ENG2504-022	WATER AND SEWER CONNECTION ONLY	1215 BUCKY ONEILL DR	\$0.00
5/23/2025	NEW WATER SERVICE	306-19-131B	\$2,790.79
4/30/2025	ISSUED	CHINO MEADOWS Unit 1	\$2,790.79

Contractor Name:

Number of WATER AND SEWER CONNECTION ONLY/NEW WATER SERVICE Permits:			1
		Valuation:	\$0.00
		Fees Charged:	\$2,790.79
		Fees Paid:	\$2,790.79
ENG2411-014	WATER AND SEWER CONNECTION ONLY	629 W ROBINSON DR	\$0.00
5/14/2025	WATER METER OUTSIDE CITY	112-03-078	\$7,134.79
11/15/2024	ISSUED	PRESCOTT RIVIERA	\$7,134.79
Owner Name: KNOLL N	DRMAN LIVING TRUST		

Contractor Name: Norman Knoll

Number of WATER AND SEWER CONNECTION ONLY/WATER METER OUTSIDE CITY Permits:	1
Valuation:	\$0.00
Fees Charged:	\$7,134.79
Fees Paid:	\$7,134.79
Total Number of Permits:	243
Total Valuation:	\$27,853,341.37
Total Fees Charged:	\$851,589.98
Total Fees Paid:	\$851,589.98